Fairly efficient or efficiently fair: success factors and constraints of payment and reward schemes for environmental services in Asia

Beria Leimona

Thesis committee

Thesis supervisor

Prof. dr. H.B.J. Leemans Professor of Environmental Systems Analysis Wageningen University

Thesis co-supervisor

Dr. R.S. de Groot, Associate Professor Environmental Systems Analysis Group Wageningen University

Other members

Prof. dr.ir. E. Bulte, Wageningen University Prof. dr. R. Costanza, Portland State University, USA Dr. L.C. Braat, Wageningen University Dr. R. Muradian, Radboud University Nijmegen

This research was conducted under the auspices of the Graduate School of Socio-Economic and Natural Sciences of the Environment (SENSE)

Fairly efficient or efficiently fair: success factors and constraints of payment and reward schemes for environmental services in Asia

Beria Leimona

Thesis submitted in fulfilment of the requirements for the degree of doctor at Wageningen University by the authority of the Rector Magnificus Prof. dr. M.J. Kropff, in the presence of the Thesis Committee appointed by the Academic Board to be defended in public on Monday 3 October 2011 at 1:30 p.m. in the Aula.

Leimona, B.

Fairly efficient or efficiently fair: success factors and constraints of payment and reward schemes for environmental services in Asia

PhD Thesis Wageningen University, Wageningen, the Netherlands (2011) With references, with summaries in Dutch and English

Cover photo credit: Beria Leimona, Dwiati Novita Rini, Rachman Pasha, RMI, ICRAF SEA

ISBN 978-94-6173-040-4

Table of contents

Table o	f contents iv
Preface	vi
List of	tablesviii
List of	figuresx
1.	Introduction
2.	Principles for Fairness and Efficiency in Enhancing Environmental Services in Asia: Payments, compensation, or Co-Investment?
3.	Can rewards for environmental services benefit the poor? Lessons from Asia
4.	Reconciling multiple ecological knowledge for rewarding watershed services in the uplands of Indonesia
5.	Designing a field experiment of an environmental service procurement auction for watershed services in the Sumberjaya watershed, Indonesia
6.	The livelihood impacts of incentive payments for watershed management in West Java, Indonesia
7.	Discussion and Conclusions
Referen	nces
Summa	145 Iry
Sameny	vatting (summary in Dutch)
Acknow	vledgements 155
About t	the author
Comple	eted training and supervision plan

v

Preface

Payment for environmental services (PES) starts gaining global attention. Only two decades ago, the concept of environmental service was not well-understood and was often interpreted by the general public as a rubbish truck picking up our domestic waste. Just a decade ago, the PES concept was introduced in Asian developing countries thus contesting pros and cons about its application in countries with high poverty incidence and poor environmental governance. Today governments, companies, academics and environmental practitioners are increasingly expressing interest and commitment in the concept.

Yet, pioneering efforts in Asia have shown that the process to establish PES in practice poses great challenges. Application of market-based environmental services in Asian developing countries involves some issues beyond exchanging money for such services, such as intrinsic rights for land, moral issues in monetizing environmental services, social concerns and lack of adequate good environmental governance. How to effectively develop a PES scheme in developing countries with such intricate linkages between conservation and poverty alleviation? How to design and implement an efficient and fair PES scheme for relevant actors with a tremendous variety of socioeconomic and cultural contexts? How to avoid marginalized actors to become worse-off? Despite my years of involvement with the Rewarding Upland Poor for Environmental Services in Asia (RUPES) project of the World Agroforestry Centre, I still found myself puzzled and concerned about the debate.

This thesis is the final result of my PhD journey which provides myself and the readers with some answers to these questions, and provides guidelines for the development of efficient *and* fair PES schemes in developing countries. Taking empirical experiences from Indonesia, the Philippines, and Nepal, this book describes a wide-range of practical cases in which efficiency and fairness aspects are balanced and attentively considered in designing emerging PES schemes. These cases show that there is no simple solution and this thesis is therefore not about PES efficiency or fairness as separate conditions but about developing payment schemes that are "fairly efficient and efficiently fair" which might work better in the real world which is not black or white.

List of tables

Table 1.1	Research sites and the status of the applied 'rewards for environmental service' scheme9
Table 1.2	Framework of the PhD thesis
Table 2.1	Site level experience in the RUPES Phase I project in Asia
Table 2.2	Experience relevant to three contrasting paradigm across RUPES sites (listed in Table 2.1)
Table 3.1	Action sites for testing reward mechanisms
Table 3.2	Sample respondents representing the households of ES providers at each site
Table 3.3	Downstream/upstream ratios of population density and areas covered by agroecosystem combinations found in Indonesia
Table 3.4	Ratio of downstream/upstream population density in agro-ecosystem combinations that occur in various areas of Indonesia
Table 3.5	Multiplying factors for targeting payment of 5 percent of upstream income
Table 3.6	Outcomes from different scenarios on area, population density and welfare44
Table 3.7	Local perspectives on factors contributing to poverty
Table 3.8	Local perspective of constraints at each RES development stage
Table 3.9	Expected environmental service rewards by local community
Table 4.1	Research components of local, public/policy makers, and hydrologist ecological knowledge
Table 4.2	Main characteristics of study sites
Table 4.3	Analysis of multiple ecological knowledge and its management implication for RWS70
Table 5.1	Incentive compatible auction
Table 5.2.	Comparison between two pricing rules: uniform and discriminative
Table 5.3	Characteristics of reverse auction design
Table 5.4	Summary statistics of the reverse auction (USD per hectare)
Table 5.5	Rate of contract accomplishment
Table 5.6	Descriptive analysis of post-auction technical factors
Table 5.7	Contract value per hectare offered by farmers after auction
Table 5.8	Farmers' understanding of auction design
Table 5.9	Perspective of non-contracted and contracted farmers on social impacts95
Table 5.10	Perspective on environmental impacts from non-contracted and contracted farmers
Table 6.1	The sample of FGD participants
Table 6.2	The livelihood issues discussed in focus groups
Table 6.3	The stakeholders involved in the PES scheme

Table 6.4	Farmers involved in the PES scheme	104
Table 6.5	Actual allocation of revenues by the FKDC in the first four years	106
Table 6.6	Household income sources (percentage)	109
Table 6.7	Type of knowledge/ capacity/skills gained by participants and non-participants after the PES implementation	111
Table 6.8	Trust among internal and external stakeholders	113
Table 7.1	Main findings of the thesis	120

List of figures

Figure1.1	Elements of efficiency and fairness within a reward for environmental service scheme6
Figure 1.2	Stages in RES development and its links with efficiency-fairness (Adapted from van Noordwijk et al 2011)
Figure 1.3	Research sites in Asia with pilot-level researches conducted in Indonesia
Figure 1.4	Discussion flow of the thesis. Numbers in boxes indicate the chapter(s) 10
Figure 2.1	Four levels of conditionality between local agents (ES providers and associated intermediaries) and external agents (ES beneficiaries and associated intermediaries) (modified from van Noordwijk et al. 2004b)
Figure 2.2	Relationships between environmental goods and services provision, actors in the landscape and five assets (capitals): natural (soil, land and water), human (capacity to manage resources), social (healthy local institutions), physical (adequate access to public infrastructure), and financial (adequate money to invest)
Figure 4.1	Feedback loop influencing real drivers of behavioural and land practice changes (adapted from Jeanes et al. (2006))
Figure 4.2	Location of watershed scoping study sites in Indonesia
Figure 4.3	Water balance of Singkarak basin with different land use scenarios (Farida et al. 2005)61
Figure 4.4	Average of plot level erosion in Sumberjaya for monoculture coffee and forest in three sub-catchments (Verbist 2008)
Figure 4.5	Water balance of Kapuas Hulu basin at different land use scenarios (Lusiana et al. 2008)65
Figure 4.6	Estimated annual water balance of Talau watershed and Lahurus sub-catchment during rainy season and dry season
Figure 4.7	Water balance of Talau watershed and Lahurus sub-catchment at different land use scenarios (Lusiana et al. 2008)
Figure 4.8	Conceptualization of the cross-scale exchanges in the "fairness" and "efficiency" domains of rewards for watershed services
Figure 5.1	Flow of research in designing a market-based PES
Figure 5.2	Supply curve resulting from reverse auction
Figure 5.3	Average village compliance within each site measured during the middle and at the end of the contract term
Figure 6.1	The PES scheme relationship and flows of services

1. Introduction

1.1. Background & problem statement

Environmental degradation and climate change have become prominent problems in today's world, especially in Asia, where almost two thirds of the world's population live. Soil erosion, land degradation, water resource degradation, deforestation and loss of biodiversity are among the most serious environmental problems with increasing trends of destruction in rural Asia (FAO 1995; Suzuki 2003; UNEP 2010). These adverse phenomena have an increasingly negative impact on the livelihood of especially poor people who depend on natural resources in many ways (MA 2005). A multitude of complex and interacting root causes are responsible for the environmental problems in Asia (Tomich et al. 2004). Two of the most important causes are market imperfections and policy distortions that have neglected the social and economic importance of natural resources and environmental quality (Tomich et al. 2004; TEEB 2010; Carpenter et al. 2006; MA 2005).

According to most literature sources, environmental degradation and poverty are closely interlinked leading to a "vicious circle" between both problems (Reardon and Vosti 1995). To break this vicious circle, poverty alleviation and reduction of environmental degradation must be dealt both simultaneously. Forty years ago, the 'Club of Rome' reports (Meadows, Meadows, and Randers 1992; Tinbergen 1976) opened the eyes of policymakers on the environment-poverty linkage and stimulated concepts of sustainable development in Reshaping International Order. Falling short of achieving this order, the 1992 Rio Declaration on Environment and Development endorsed the synergy between environmental economic development and led to wide promotion of concepts derived from environmental economics: the need for internalization of environmental damage (UN 1992). These concepts which are collectively called "market-based instruments" have become alternatives to complement non-market-based policy – including regulatory, legal and administrative instruments – in solving a range of environmental problems.

Market-based instruments include broad approaches from "fines and sanctions that are linked to traditional command-and-control regulations to laissez-faire concept that depend on consumer advocacy or private litigation to provide incentives for improving environmental management" (Huber, Ruitenbeek, and Da Motta 1998). Da Motta et al. (1999) concluded that market-based instrument are used to address a variety of goals: improve cost-effectiveness, decrease externalities, generate revenue, and mitigate uncertainty by applying market forces and flexibility for private actors to meet a given (environmental) standard.

With the release of the Millennium Ecosystem Assessment, the concept of ecosystem services was introduced to expand the domain of environmental concerns to *all* benefits that humans gain from ecosystems. The services provided by ecosystems range from provisioning services supplying tangible value to people, such as food, fuel, and other consumable goods; to regulating services (such as air and water purification), habitat or supporting services (e.g. nursery services), and cultural and amenity services that give intangible benefits to human well-being (MA 2005; De Groot et al. 2010). These services provide many economic benefits and over the years a wide variety of financing mechanisms have been developed to capture at least some of the monetary value of these economic benefits, including government regulated (taxes & subsidies), government supported market creation (offset and cap & trade-schemes, such as carbon credits), private market mechanisms (e.g. user fees & payment for environmental services) and private non-market mechanisms (e.g. donations & lotteries) (De Groot et al., 2007).

The principle of market-based instruments is applied for capturing the financial value of ecosystem services through monetization and commoditisation of ecosystem services (Gómez-Baggethun et al. 2010) of which payment for environmental services (PES) is an important component. Initial debates on PES focussed on the quest of enhancing economic efficiency of conservation and enforcing markets to link supply and demand for ecosystem services. The main reason for the application of market-based instruments for ecosystem services is because the real value of ecosystem services to human wellbeing is not, or only partially included in market economics (Costanza et al. 1997; De Groot 1992; Turner, Pearce, and Bateman 1994). This situation refers to market failures, i.e. the failure of markets to reflect to full or true value of so-called free services such as pure water (without the need for purification) or pollination enhancing crop yields, and neglect to recognize negative effects of economic activities on environmental public goods (i.e. so called negative externalities). The articulation of market forces in solving these negative externalities aims to transfer external values to local decision makers in providing such environmental services at the lowest possible social cost. Effective legal structures with well-defined and enforceable policy rights can overcome the problems of market failures associated with environmental externalities (Coase 1960). Schemes with voluntary contracts as opposed to strict command-and-control instruments may better approximate social optimum and increase efficiency in generating environmental goods and services.

A valid line of argument on PES exists among scientists and practitioners that a PES instrument should not be burdened by additional social equity goals in achieving its environmental and cost-effectiveness goals of ES provisions. The question is what environmental integrity aspects can be segregated from social inequity issues? Nevertheless, recent literature discussed that the Coase's and pure market approach, that dominate the conceptualization of PES cannot be easily generalized and implemented in practice (Muradian et al. 2010). Moreover, Kosoy and Corbera (2010) through the lens of "commodity fetishism" argued the commoditisation of ecosystem services was problematic. Case studies in Latin America showed social values beyond merely financial payment induced participation in PES (Kosoy et al. 2007) and monetization of environmental services was mostly rejected by the PES recipients (Asquith, Vargas, and Wunder 2008). However, potential combination between equity and efficiency may be possible (Pascual et al. 2010). Thus, there is a clear need to adjust Coase's argument and incorporate context and perspective of local stakeholders. Especially, when PES schemes are applied in developing countries with skewed wealth distribution, contested property rights, low law enforcement and weak institutions (Neef and Thomas 2009).

1.2. Objectives and research questions

The conceptualization and analysis of PES in Asian countries is still partly analysed. PES has multiple interpretations and definitions since it is an evolving concept, How to balance between efficiency and fairness involved in changing current land use, socio-cultural values and behaviour of relevant stakeholders remains poorly known. Based on empirical research in Indonesia, Philippines and Nepal, this PhD thesis aims to test the overarching hypothesis that without combining efficiency and fairness aspects, the PES concept will not provide sustainable solutions and its implementation may achieve neither an increase of ES provision nor livelihood enhancement.

The overarching hypothesis is tested through a number of research questions:

1. *How do current PES designs and practices in Asia balance fairness and efficiency of the payment schemes?*

Sub-questions include:

How broad can the basic PES concept be interpreted beyond its formal, restrictive definition?

How does its design, including the defining types and forms of rewards, adapt to the local context?

2. What are the key considerations in designing and implementing a PES scheme as a multiplegoal policy instrument in the context of densely populated Asian landscapes?

Sub-questions include:

To what extent does the concept of a market-based approach of PES match with the strict conditionality of PES?

How does the ecological knowledge of PES actors influence efficiency and fairness of PES establishment?

3. How to integrate PES mechanisms into a wider concept of sustainable development in a developing country context and what policy recommendations can be offered?

Sub questions include:

How can the sustainable livelihood framework be captured in the establishment of PES schemes?

To what extent does the actual cash flow to individual service providers contribute to poverty alleviation?

1.3. Research framework and explanation of used concepts

Knowledge on and experience with PES has been enriched over the past decade, but there is no unified understanding of the ES and PES concepts as yet. Efficiency and fairness of PES are also often perceived differently by researchers and practitioners depending on their views and disciplines. This section is to clarify the concept of ES and PES, including its efficiency and fairness aspects that are carried throughout this PhD thesis.

1.3.1 Environmental services and ecosystem services

Environmental services and ecosystem services are two important terms widely used in the academic and empirical literature to discuss environmental policy, sometimes as synonyms, sometimes with different delineations. The concept of *services* in both terms refers to the flows of benefits obtained by people. The MA concept of *ecosystem services* included *provisioning services* which focus on goods that can be derived from ecosystems. Some definitions of *environmental services* exclude the provisioning services categories. Most of the environmental degradation issues can be linked to an overdependence on provisioning services, at the cost of the other services, so combining them into a single category is not helpful. Markets generally function for the goods obtained from provisioning services, and the main market failures may be due to lack of enforceable property rights and/or effective collective action, rather than lack of appreciation for this category of services.

Other differences in interpretation refer to agro-ecosystems and ecosystems with a strong human management component. Environmental services are defined as human benefits derived from natural and/or actively managed landscapes, which involve natural capital in their generation, while ecosystem services is a subcategory of it, provided by "natural" subsystems (Swallow et al. 2009; Muradian et al. 2010). Ecosystem services are interpreted as the flow of benefits from natural capital and its processes to human-being (Wegner and Pascual 2011; MA 2005). Natural capital is an autonomous complex system providing ecological services and amenities that contribute to human welfare without ever passing through market (Costanza 2003). In theory, the notion of environmental services is "input-based and focused on the efforts undertaken by actors to generate environmental improvements and improved natural capital" and ecosystem services is "outcome-based and focused on the wellbeing benefits provided to society from natural capital" (Greiner 2010).

The main difference between ecosystem services and environmental services is the inclusion or exclusion of provisioning ecosystem services (Swallow et al. 2009). Market-based instruments are generally much more effective for provisioning services than for regulating, supporting or cultural services because provisioning services can be physically traded in a market place. Environmental services are provided by different human-managed land uses including agriculture or forestry that are primarily targeting provisioning services (Van Noordwijk, *pers com*). Therefore, the focus of this PhD research is on environmental services where markets deal with the intangible values of regulating, supporting and cultural services of ecosystems. Given the multiple interactions and diversity of situations, the term *environmental services* is used as umbrella while greater specificity of service, providers and beneficiaries is needed for various contexts.

1.3.2 Payment, reward and compensation for environmental services

Payment for environmental services has been defined as "a voluntary, conditional transaction where at least one buyer pays at least one seller for maintaining or adopting sustainable land management practices that favour the provision of a well-defined environmental service" (Wunder 2005). PES refers to a wide range of possible incentives for environmental service (ES) providers, ranging from one-off direct payments by ES beneficiaries to ES providers to more complex market mechanisms involving offset credits traded among many buyers and sellers. Early literature on PES classified the forms of PES in practice and recognized at least four types of PES schemes, differentiated by the degree of government intervention in administration of the schemes, by the characteristics of the buyers and sellers, and by the source of payments (Smith et al. 2006; Scherr et al. 2006). By pointing out the weaknesses of indirect environmental interventions such as Integrated Conservation and

Development Programs, Ferraro and Simpson (2005) argued that PES can create a direct incentive scheme between ES sellers and buyers and thus might better achieve both conservation and development objectives by better targeting and lowering transaction costs.

PES is intended to be a performance-based payment where land managers (i.e. environmental service providers), who manage their lands through environmental benign techniques and provide and/or maintain a flow of environmental services, voluntarily enter agreed contractual conditions, and directly get payments or rewards from environmental service beneficiaries, (i.e. those who benefit from their conservation efforts). Its concepts were tested as a possibility to increase effectiveness in environmental protection and reduced (public) conservation budgets in Latin America, the US and Europe (Landell-Mills and Porras 2002; Wunder, Engel, and Pagiola 2008; Pagiola and Platais 2002).

Starting about a decade ago, PES has gained broader attention in developing counties of Asia and Africa (Swallow et al. 2007; Swallow et al. 2010; Neef and Thomas 2009; Ferraro 2007; Leimona, Joshi, and Van Noordwijk 2009). Proponents of fairness dimensions as elements that need to be added to effectiveness and efficiency prefer the use of the broader concept of *rewards* (RES) rather than *payment* for environmental services (Van Noordwijk, Tomich, and Chandler 2004; Gouyon 2003; Swallow et al. 2007). The notion of RES focuses on the "multiple goals of ecological sustainability, just distribution and economic efficiency and favours a variety of payment mechanisms to achieve these goals, both market and non-market" (Farley and Costanza 2010; Muradian et al. 2010). RES further involves the integration of pro-poor elements into economic instruments to enhance environmental services with the basic argument that poverty alleviation has to be included into any portfolio to protect the environment, especially in developing countries.

The term RES also offers broader recognition to ES providers, not only focusing on financial transactions between stakeholders but also including in-kind reward, such as access to land, access to markets, capacity building, and recognition of identity and rights (Van Noordwijk, Tomich, and Chandler 2004). Swallow et al. (2009) introduced the term *compensation and rewards for environmental services* to refer to "a range of mechanisms linking ecosystem stewards and environmental service beneficiaries, including the mechanisms normally included under the term payment for ecosystem service". They noted that the relationships between ecosystem stewards, environmental service beneficiaries and intermediaries may be more complex than a simple transaction, with agreements that are not wholly voluntary and payments that are not wholly conditional. Some in this thesis differentiate both terms and use RES for the pro-poor PES and PES for other special cases focused on financial transaction. However, in general, the chapters interchangeably use *rewards for environmental services* (RES) and *payment for environmental services* (PES) recognizing that the concept of PES has been broadened to encompass the equity and fairness aspects.

1.3.3 Efficiency and fairness, and their trade offs

Efficiency is to produce the greatest societal value (as determined subjectively by individuals and as measured by economist either in markets or by using non-market methods) for the least possible social cost. In short, efficiency is enhanced when net value is maximised or gained positive net benefit. Welfare economics refer efficiency as Pareto efficiency where "an allocation of goods is Pareto efficient if no alternative allocation can make at least one person better off without making anyone else worse off" (Boardman et al. 2001). The link between positive net benefits and Pareto efficiency is straightforward: if a policy has positive net benefits, then it is possible to find a set of

transfer, or side payments that makes at least one person better off without making anyone else worse off.

In environmental policy, goals reflecting other values to be relevant to social problems and the public policies proposed to solve them are commonly considered. Boardman et al. (2001) recommend that when goals in addition to efficiency are relevant, as well as when efficiency is the only goal, but relevant impact cannot be confidently monetized, *multigoal analysis* provides the appropriate framework. This analysis can include equity, fairness and social justice.

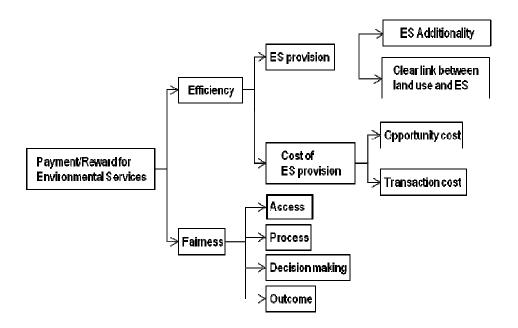
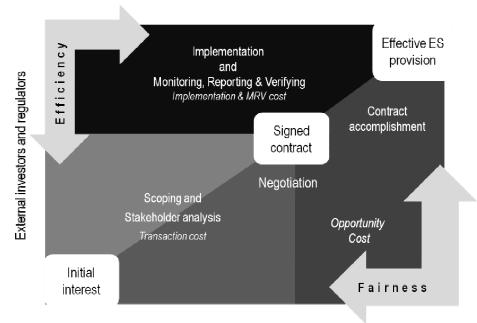


Figure1.1 Elements of efficiency and fairness within a reward for environmental service scheme

A PES scheme involves at least two actors who initiate exchanges for mutual interest and make agreements in achieving effective ES provisions. The actors can usually be referred to as external stakeholders (including regulators who benefit from the provision of ES and are willing to invest some capitals to gain increase in ES), and local stakeholders who provide ES through their land use practices and behavioural change. Figure1.1 shows the elements of efficiency and fairness within payment/rewards for environmental services. Efficiency refers to ES additionality gained by clearly linking land use practices contracted under PES scheme and ES provisions, and cost-effectiveness of the scheme. Fairness attributes pro-poor aspects of PES, where marginalized actors of the scheme have just opportunities in participating, planning, designing, implementing and monitoring the scheme, and getting benefits from it.

The three main stages of development of a locally appropriate RES mechanism are (1) scoping and stakeholder analysis – by identifying and engaging with ES beneficiaries and all agents with credible land claims and threats to conservation, explicitly outlining baselines, calculating conservation opportunity costs and customizing reward/payment modalities; (2) negotiation – reaching agreement

on terms of contract, amount of payment, rights, liabilities and criteria for and modalities of monitoring; and (3) implementation and monitoring of contractual agreement. Each stage of RES development interplays efficiency focusing on ES provision and its costs, and fairness focusing on perceived equity of all stakeholders in access, process, decision making and outcomes of RES scheme (Figure 1.2).



Local stakeholders of land practice and behaviour change

Figure 1.2 Stages in RES development and its links with efficiency-fairness (Adapted from van Noordwijk et al 2011)

1.4. Study area

Over one-third of the Asian countries' inhabitants depend on agriculture and natural resource based utilisation accounted for their livelihoods (Dixon et al. 2001). This region has immense diversity of landscape ranging from closed forest to open-field agriculture with many intermediate land cover, such as 'upland intensive mixed', 'highland extensive mixed' and 'tree-crop mixed'. Each agro ecological zone provides its unique combination of environmental services. Therefore it offers many opportunities to explore the interactions between forest conversion, intensification of land use and provision of environmental services, such as biodiversity conservation, watershed function and carbon sequestration (Hadi and Noordwijk 2005).

The pilot sites in Southeast Asia and South Asia where I coordinated and conducted research for this thesis, cover nine sites in three countries (Indonesia, the Philippines and Nepal) (Figure 1.3). Following the analysis of Hadi and van Noordwijk (2005), some combinations of agro ecological zones can be distinguished from these sites for analyzing potential establishment of rewards for

environmental services through the interaction of tree-based and more intensive agriculture or urban land use system. For example, RES is potentially operational for watershed functions in Sumatra – Indonesia, Luzon and Mindanao – the Philippines, and some parts of South Asia, where lowland rice is located at the downstream of upland mosaic, forest, or tree-crop mixed, or in some parts of South Asia, where 'highland mixed' is located at the upstream of urbanized areas. Rewards for biodiversity conservation can occur where tree-crop or upland mosaic is located adjacent to forest threatened by further expansions of intensive anthropocentric land use.

In Asian rural areas, traditional land and resource management systems fail as population increases and miniaturization of land leads to overuse. Skewed land distribution often compels the poor to survive by cultivating marginal land – erosion- prone slopes and other environmental problems. Without tenure, and often with only passing claims on the land they cultivate, the poor are less likely to make investments to protect natural resources (Van Noordwijk, Tomich, and Verbist 2002; Brandon and Ramankutty 1993). These socioeconomic conditions are apparent on research areas of this thesis.

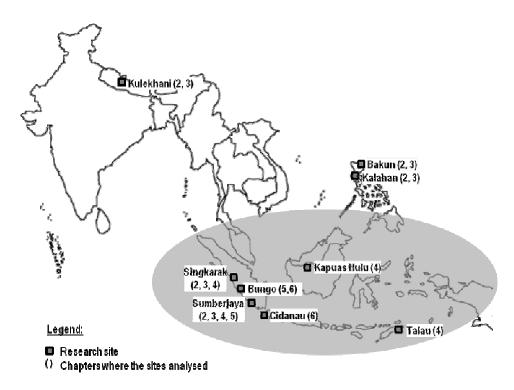


Figure 1.3 Research sites in Asia with pilot-level researches conducted in Indonesia

Furthermore, the sites are action and learning sites of the Rewarding Upland Poor for Environmental Services (RUPES) project of World Agroforestry Centre (ICRAF) Southeast Asia Region, which are the pioneers of rewards for ES initiative in each of the three countries. Indonesia and the Philippines were selected to represent the Southeast Asia region, where natural resource management is growing in practice (CGIAR 2011) and where ICRAF's *sentinel landscapes* exist to provide collection of the long-term data sets and to test models. Nepal was included as a case study in South Asia, where collective action and social movement are relatively advanced, especially in its upland area. Figure

1.3 shows that analysis at local level was mostly conducted in Indonesia, while the case studies in the Philippines and Nepal provide lessons at the regional level.

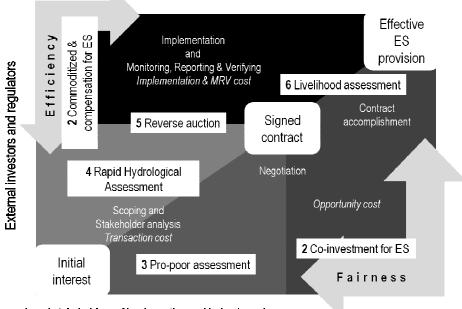
Most of the sites focus on rewards for watershed services under private and public schemes (Table 1.1). Two of pilot sites (Singkarak, Indonesia and Kalahan, the Philippines) are testing the voluntary carbon market and one of the sites (Bungo, Indonesia) is seeking opportunities for eco-certification scheme of rubber agroforestry. The stages of implementations are also various, ranging from initial development of RES, where the intermediary partners are conducting scoping studies on biophysical and socioeconomic aspects of the pilot, to mature schemes, where contractual agreements have been signed and schemes are ready to be scaled up.

Site	Started in	Main ES	Scheme	Status
Indonesia				
Singkarak, West Sumatra	2002	Watershed services	Distribution of royalty of a parastatal hydroelectric power (HEP) company	Ad-hoc share of royalty
		Carbon sequestration (voluntary)	Financial payment from an international carbon broker	Agreed 10 year contract in total 49 hectares
Bungo, Jambi	2002	Agrobiodiversity conservation of jungle rubber	Financial payment from a philanthropic scheme	Ad-hoc reward of a micro hydro
			Eco-certification for jungle rubber	Scoping elements for RES development
Sumberjaya, Lampung	2002	Watershed services, mainly sedimentation reduction	'Conditional CSR' from a parastatal HEP company	Agreed 1 year contract and scaled up to other sites
Cidanau, West Java	2001	Watershed services for domestic and industrial demands	'Conditional CSR' from a water company	Agreed 5 year-contracts in 4 villages
Kapuas Hulu, West Kalimatan	2008	Watershed services for a district water company	Earmark payment from water bill	Scoping elements for RES development
Talau, East Nusa Tenggara	2008	Watershed services for a district water company	Earmark payment from water bill	Scoping elements for RES development
The Philippines				
Bakun	2004	Watershed services for private HEPs	Distribution of HEP's royalty to community	Agreed share of royalty
Kalahan	2002	Carbon sequestration (voluntary)	Financial payment from national companies	Initial negotiation with potential buyers
Nepal				
Kulekhani	2002	Watershed services for a private HEP	Distribution of HEP's royalty to community	Agreed share of royalty

Table 1.1 Research sites and the status of the applied 'rewards for environmental service' scheme

1.5. Structure of the thesis

The thesis consists of seven chapters covering an array of issues in efficiency and fairness of PES application in Asia. Figure 1.4 presents the flow of chapters in this thesis based on Figure 1.2 and shows the contribution of each chapter to different stages of PES development. Table 1.2 presents literature as basis of theory of each chapter, assumptions that I and my collaborators made, facts that empirically experienced and hypothesis as the basis for this PhD research.



Local stakeholders of land practice and behaviour change

Figure 1.4 Discussion flow of the thesis. Numbers in boxes indicate the chapter(s)

This introductory chapter identified major challenges and opportunities arising in PES practices and clarified some concepts used in analyzing PES. The initial two chapters (Chapter 2-3) reviewed and contested the efficiency and fairness aspects of PES. Chapter 2 recommends the principles and concepts of pro-poor PES as the basis of analysis of the remaining chapters in this thesis. Chapter 3 emphasizes the importance to include pro-poor approach in developing any PES schemes and analyzes specific circumstances where cash incentives from PES can contribute substantially to poverty alleviation. Chapter 4 and 5 discuss experiences in reducing information gaps among stakeholders involved in PES scheme by providing information through a scoping study of watershed service provision and an experiment in PES procurement auction in providing ES. The scoping study provides debates and contrasts among different perspectives of stakeholders on how watersheds provide hydrological services. The experiment in reverse auction was tested in providing information on environmental service supply curve determining opportunity cost of farmers in joining a PES scheme. Chapter 6 further assesses a PES scheme using the sustainable livelihood framework.

Literature basis	Assumption	Fact	Hypothesis
The dominant conceptual approach towards PES is derived from Coasean economics and PES is primarily seen as a way to improve economic efficiency (Muradian et al. 2010). Poverty alleviation is a positive 'side effects' and should be targeted as long as their inclusion does not imply efficiency loses (Pagiola, Arcenas, and Platais 2005)	A market-based instrument is efficient in internalising environmental externalities by "getting the price right".	A normative and restrictive vision of efficiency improvement as a guiding principle may create a mismatch between theory and practice (Pascual et al. 2010).	Preconditions for application of the PES concept with strict conditionality are not met in many developing countries' contexts and a wider PES interpretation is needed (Chapter 2)
PES schemes are more cost- effective than other approaches in conservation and poverty alleviation nexus, such as integrated conservation and development projects (Ferraro and Simpson 2002)	PES directly targets land managers who provide ES and payment (mostly financial one) must be sufficient relative to income and at least commensurate with opportunity cost.	Relative numbers and wealth of ES providers and beneficiaries are varied thus willingness and ability to pay may be lower than willingness to accept of ES providers.	Only under specific circumstances, will cash incentives from PES contribute substantially to increasing disposable income and alleviating poverty of ES providers. (Chapter 3)
Monetization of environmental services is the basis for enhancing the efficiency of environmental policy and correcting market failure of ES by capturing total economic value of ES (Gómez- Baggethun et al. 2010).	Cash payments are frequently viewed as having the highest degree of flexibility because they can be converted to local goods and services as prioritized by the receivers.	Cash payments for participating individuals are mostly much smaller than opportunity cost.	Indirect non-financial benefit at community scale contributes to reducing poverty or a common-goods PES design (Pascual et al. 2010). (Chapter 3) PES schemes open links between community to various types of capitals
Commoditization of environmental services transforms natural capital to financial capital.			various types of capitals (Chapter 6)
PES schemes that aim at obtaining efficient outcomes must have a well-defined ES.	All ES providers as ES suppliers participate and voluntarily negotiate with ES buyers with balanced power.	PES schemes are likely to change (and sometimes reinforce) existing power structure and inequalities in decision making and access to resources, with significant equity implication (Corbera, Kosoy, and Martínez Tuna 2007; Pascual et al. 2010)	Reducing discrepancies and improving synergies of ecological knowledge of all actors in PES balance effectiveness and fairness of a PES scheme. (Chapter 4)

Table 1.2 Framework of the PhD thesis

Literature basis	Assumption	Fact	Hypothesis
PES aims at a well-defined trading commodity, and active supply and demand sides must coexist with information asymmetries limiting the effectiveness of PES schemes.	Procurement of goods and services for which there are no well-established market is commonly performed using auctions by using bidding rules and market competition to reduce the incentive for sellers to inflate their contract prices (Ferraro 2008).	ES providers are mostly located in rural areas with low education, low asset endowment, small plot size and where market-based competitiveness especially for intangible goods is not so common.	Specific elements of procurement auction have to be designed and administered for farmers with low formal education, prone to social conflicts and influenced by power structures within their community (Chapter 5) A PES procurement contract auction increases efficiency of PES contract allocation.

2. Principles for Fairness and Efficiency in Enhancing Environmental Services in Asia: Payments, compensation, or Co-Investment?

The term "Payments for Environmental Services (PES)" has rapidly gained popularity, with its focus on marketbased mechanisms for enhancing environmental services (ES). Current use of the term, however, covers a broad spectrum of interactions between ES suppliers and beneficiaries. A broader class of mechanisms pursues ES enhancement through compensation or rewards (Compensation and Rewards for Environmental Services -CRES). Such mechanisms can be analyzed on the basis of how they meet four conditions: Realistic, Conditional, Voluntary and Pro-poor. Based on our action research in Asia in the Rewarding Upland Poor for Environmental Services they provide (RUPES) program since 2002, we examine three paradigms: "Commoditized ES (CES)", "Compensation for Opportunities Skipped (COS)", and "Co-Investment in (Environmental) Stewardship (CIS)". Among the RUPES action research sites, there are several examples of CIS, i.e. co-investment in and shared responsibility for stewardship, with a focus on "assets" (natural + human + social capital) that can be expected to provide future flows of ES. CES, equivalent to a strict definition of PES, may represent an abstraction rather than a current reality. COS is a challenge when the legality of opportunities to reduce ES is contested. The primary difference between CES, COS and CIS is in the way, in which "conditionality" is achieved, with additional variation in the scale (individual, household or community) at which the "voluntary" principle takes shape. CIS approaches have the greatest opportunity to be pro-poor, as both CES and COS presuppose property rights that the rural poor often do not have. CIS requires and reinforces trust-building after initial conflicts over the consequences of resource use on ES have been clarified and a "realistic" joint appraisal is obtained. CIS will often be part of a multi-scale approach to the regeneration and survival of natural capital, alongside respect and appreciation for the guardians and stewards of landscapes.

This chapter is published as Van Noordwijk, M., Leimona, B., 2010. Principles for fairness and efficiency in enhancing environmental services in Asia: payments, compensation, or co-investment? Ecology and Society 15: 17.

2.1. Introduction

Payment for environmental services (PES) is widely seen as a way to *financially internalize* externalities and provide land managers with appropriate incentives to opt for land-use practices that maintain or enhance the level of environmental services (ES)¹ that are expected, but have not so far been appreciated, by "downstream" or ES beneficiaries (Asquith, Vargas, and Wunder 2008; Porras, Grieg-gran, and Neves 2008), In the case of watershed services, the term "downstream" can be taken literally. However, where biodiversity conservation, landscape beauty or a reduction in net emissions of greenhouse gases are involved, the term is used as a metaphor. There are many current and emerging mechanisms that use the PES terminology, ranging from subsidies for forest owners paid from levies on water or hydropower users, through trade in certificates of rights to pollute (based on certified emission reduction elsewhere), ecotourism and moral incentives to plant trees, to outcomebased contracts to reduce sediment loads of streams and rivers. Although all these mechanisms differ from a command-and-control approach, there is a clear need for more careful descriptors of mechanisms as a basis for comparisons of performance and for re-blending of elements to adjust to local context. For a functional taxonomy of mechanisms we may have to initially cast the net wide and distinguish primary and secondary dimensions along which variation occurs. Swallow et al. (2009) proposed the term CRES ("Compensation and Rewards for Environmental Services") for a broader set of approaches that have enhancement of ES as a common goal. This builds on the combination of environmental science, economic mechanisms, social justice, natural resource management and public policy perspectives that (Tomich, Thomas, and Van Noordwijk 2004) and (Van Noordwijk, Tomich, and Chandler 2004) saw as the conceptual basis for reducing negative externalities of land use decisions in the context of Asian development. As a popular summary, the carrot, stick and sermons language conveys three approaches to internalization.

Wunder (2005) defined PES as a voluntary transaction in which a well defined environmental service is bought by at least one ES buyer from a minimum of one ES provider, if and only if the provider continues to supply that service (conditionality). Strict use of this definition implies that PES does not currently exist in pure form, but partial matches are called "PES-like"(Wunder, Engel, and Pagiola 2008). There is a wide range of PES-like arrangements, which vary in the type of incentive (payment or use of other currencies), the degree of voluntariness in buyers and sellers, the rights to sell and rights to buy, the degree of negotiation of the transaction, the clarity on what ES is provided, and the way conditionality is made operational. Transforming the social roles to a buyer-seller relationship is not trivial and has consequences for reciprocity.

Although PES has been tested for almost a decade now in developing countries, questions still remain about validity of the concept, the language in which it is couched and the array of mechanisms for its implementation. Emerging practice in balancing fairness and efficiency differs substantively from widely quoted theory emphasizing efficiency alone. Practitioners may need alternative ways to communicate about what they do and academic researchers may need to refine their framing of research questions at the interface of disciplinary traditions. Based on our direct involvement in an action research mode in evolving practices in Asia under the Rewarding Upland Poor for

¹ The term ecosystem services, according to the Millennium Ecosystem Assessment (Carpenter et al. 2006), includes both "provisioning" services (including all of agriculture and forest industries), which tend to have existing markets for goods, and regulating, supporting and cultural services that were previously labelled "environmental services"; we use the latter term in this paper (van Noordwijk et al. 2004a).

Environmental Services they provide (RUPES)² program, we will examine the paradigms encountered. We start with distinguishing two main axes (fairness and efficiency) and a tentative set of principles and criteria for realistic, conditional, voluntary, and/or pro-poor enhancement of ES within CRES (Swallow et al. 2009). Three paradigms of ES enhancement differ in some key properties and may between them capture most of the current variation in approaches. We then describe the lessons learnt in RUPES and compare practice with the three paradigms, which may provide a better alternative to current "PES" and "PES-like" labels for the range of approaches that is currently evolving.

2.2. Building blocks for this review

2.2.1 Principles of efficiency and fairness

The Wunder (2005) definition suggests three key attributes *realistic*, *conditional* and *voluntary* and many ways to (partially) achieve these. Van Noordwijk et al.(2007) defined three principles with associated criteria and indicators that refer to these properties. They all relate to efficiency, defined as effectiveness at minimized levels of input. This forms the first group of axes for a comparison. A second group can be tentatively labeled as fairness, and requires further analysis.

Before changes of behavior occur in choice and implementation of land use practices that influence ES, a number of conditions must be met: alternatives must be known and understood in their various consequences. In addition to that, complex willingness and motivation need to shift. The motivation combines monetary and cooperative aspects, linked to the social construction of identity. PES suggests that a buyer and seller identity can emerge that benefits both sides. The economic paradigm that monetary incentives shift behavior is a partial truth, however, dependent on an *all other things being equal* assumption.

Behavioral economics (Ariely 2009) explores how monetary markets and their efficiency concept interact with fairness concepts that refer to social exchanges, image and identity (Akerlof and Shiller 2009). If monetary incentives in PES conflict with perceived fairness or aspirations of identity, results may be counter to what was expected. Fairness as used here, matching actual exchanges to accepted social roles, is a broader concept than the quantitatively measurable property of "equity" (Pascual et al. 2010).

The close interactions between rural livelihoods and ES alongside accepted social roles of agents of developmental change have stimulated interest in pro-poor forms of CRES (Swallow et al. 2009), for both moral and pragmatic reasons. Poverty reduction is the inspirational core of the Millennium Development Goals. If PES mechanisms are not at least neutral on existing inequity, public support may rapidly erode. Disenfranchised rural poor may negatively affect the delivery of environmental services (Scott 1985). The emerging practice of including the perspectives and livelihood strategies of rural poor has tended to avoid marginalization of non-PES participants (Grieg-Gran, Porras, and Wunder 2005; Pagiola, Arcenas, and Platais 2005; Leimona, Joshi, and Van Noordwijk 2009), even though the generation of PES is linked to land and land ownership is not in the hands of the poor. We thus include *pro-poor* here as a fourth principle, representing the fairness cluster, and broadly define

² The RUPES project Phase I was a project coordinated by the World Agroforestry Centre (2002–2007). The goal of the project was to enhance the livelihoods and reduce poverty of the upland poor while supporting environmental conservation through rewards for ES. For further reference, see http://www.worldagroforestrycenter.org/sea/networks/rupes/index.asp.

poverty as a condition lacking at least one of the assets (capitals) of the sustainable livelihood approach (Chambers and Conway 1992).

2.2.2 Stocks (assets) versus flows

The five capitals (stocks) considered in the livelihood analysis: human, social, natural, physical (infrastructure) and monetary capital, each have a flow (harvest, depletion, change and investment) equivalent. PES connects a financial flow (or "payment") to a flow of services. Conventional flow-based definitions of poverty (less than US\$ X per person per day) can be compared with poverty concepts based on critical lack of assets. Similarly, shortfalls in environmental service flows and/or lack of investment in their restoration are linked to the level of natural capital operating at different time scales (Van Noordwijk, Tomich, and Chandler 2004). An alternative to the PES framing may be a focus on *investment in natural capital* as a basis for future ES (Wackernagel and Rees 1997).

2.3. Principles, criteria and indicators

For the four principles recognized within efficiency and fairness clusters (i.e. (1) realistic; (2) conditional; (3) voluntary; and (4) pro-poor), (Van Noordwijk, Leimona et al. 2007) suggested criteria that may require context-specific operational indicators.

(1) *Realistic*: tangible and sustainable reduction or avoidance of human-induced threats to ES flows and associated stocks (and/or measurable recovery from past decline of ES) at relevant spatial and temporal scale, relative to a non-intervention (business-as-usual) baseline.

Early signs that buyers get uneasy with a lack of service delivery in PES schemes (Kleijn et al. 2004; Landell-Mills and Porras 2002) have not had major consequences in the dominant PES literature, but the gap between perceptions and measurable indicators is receiving attention. Although the popular perception in many parts of Asia (and the world) is that only forests can provide the watershed functions required for effective use of hydropower and/or extraction of drinking water, science does not support such propositions. Many examples exist of watersheds with mosaics of forest patches, agroforestry zones and paddy rice fields that provide a regular flow of water of low sediment load, depending on the rainfall regime. Watershed functions do not justify special treatment for forest *per se*, and user payments for watershed services may need to be allocated beyond the forest management entities (Agus, Farida, and Van Noordwijk 2004; Calder 2001; Van Noordwijk, Tomich, and Verbist 2001; van Noordwijk, Agus et al. 2007; Bruijnzeel and van Noordwijk 2008). A recent turn in the global debate on "forests and floods" supports a focus on the actual infiltration capacity of soils rather than on "forest" as a land-use category (Van Dijk et al. 2009; Malmer et al. 2010)

Compared to quantifiable watershed services, there is considerably less scope for providing full biodiversity conservation functions along with any extraction of goods or forms of agroforestry (Schroth 2004). The matrix of landscape mosaics surrounding protected areas does matter, however, for the biodiversity that can be conserved in the landscape as a whole (Michon et al. 2007; Scherr and McNeely 2007; Pfund et al. 2008). Recent meta-analyses has confirmed a positive role for ecological corridors(Gilbert-Norton et al. 2010), further challenged the concept of *indicator species* as proxies (Cushman et al. 2010). The current prominence of a utilitarian *ecosystem services* portrayal is increasingly questioned (Peterson et al. 2010), with more intrinsic ecosystem functioning as alternative concept. A proposal (Wiens and Bachelet 2010) to focus on the diversity of arena's rather

than current actors in the face of climate change adaptation aligns with a need for investment in ecological infrastructure, rather than protecting current flagship species. In practice, however, the practice of conservation funding decisions does not match these concepts as yet.

In the debate on global incentives for reducing emissions from deforestation and forest degradation (REDD), the issue of "realistic" depends on the negotiated "reference scenario" for national-scale emissions, the specific cut-off point of the forest definition used and the local opportunities for high carbon-stock sustainable development (Swallow 2007).

(2) *Voluntary*: engagement of both ES providers and beneficiaries in a negotiated scheme through free and informed choice at the individual level.

Acting voluntarily contrasts with the providers being the object of enforced restrictions, such as government regulations towards their decisions to land practices (even if the latter implies a right to compensation). A perceived threat of external regulation, however, may induce "voluntary" self-regulation. A weaker form of voluntary decision making refers to agreements at the scale of collective action for providers as often found in customary societies and/or beneficiaries as is common where electricity or water monopolists include a levy.

Voluntary mechanisms require "free and prior informed consent (FPIC)" (Colchester 2004)as a basis for agreements where both sides (ES providers and beneficiaries) can judge whether or not there is a balance between their rights and obligations. The informed part of this refers back to the assessment of realistic, but there is a challenge in the efficiency of delegation (not everybody has to be at every meeting) versus the risks of elite capture and self-declared representativeness on behalf of key stakeholders. Meeting the standards for voluntary thus requires considerable effort in social mobilization (Leimona, Van Noordwijk, B.Villamor et al. 2008).

The domain for voluntary enhancement of ES that can qualify for rewards or payments is the complement of the mandatory protection of such services through land-use restrictions in sensitive areas and rules against pollution of air, water or soil (Swallow et al. 2009). In many Asian countries the regulation is ahead of compliance in many environmental laws; thus, there is a need for national policy dialogues (Leimona, Van Noordwijk, Villamor et al. 2008) to revise legal frameworks.

(3) *Conditional*: benefits received by ES providers depend on performance measures agreed in contracts between parties, with conditions known and understood by all relevant stakeholders.

A key element to distinguish PES and CRES from taxes and subsidies is the degree to which there is a performance basis of conditionality for the rewards/payments rather than an entitlement based on nominal entities such as forest, without specifying the actual services delivered by different forest types in different landscape and climatic conditions. We can distinguish conditionality at the level of input (Did people spend the time on planting trees or guarding the forest?), the condition of the system (Are the trees growing? Is the forest still intact?), or the actual outcomes for ES (Clean water throughout the year.). Therefore, different levels of conditionality exist between local agents, i.e. ES providers and their associated intermediaries, and external agents, i.e. ES beneficiaries and their associated intermediaries. ES contracts link tangible benefits for the ES providers to the actual enhanced delivery of ES (level I), and/or maintenance of agroecosystems in a desirable state (level II), and/or performance of agreed actions to enhance ES or respect for local sovereignty in managing the environment for local plus external benefits (level IV) (Figure 2.1).

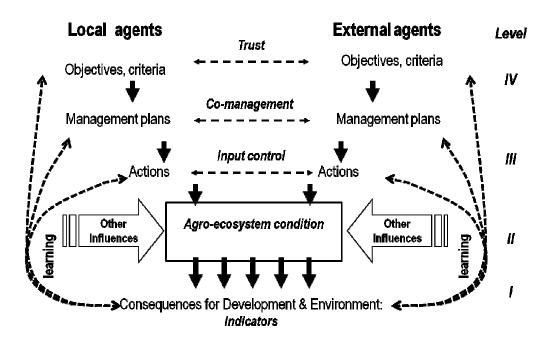


Figure 2.1 Four levels of conditionality between local agents (ES providers and associated intermediaries) and external agents (ES beneficiaries and associated intermediaries) (modified from van Noordwijk et al. 2004b)

Shifting from "inputs" to "condition of the system" implies respect for local managers in their ability to fine-tune decisions on input use, but makes it more difficult to calculate the minimum value of conservation contact. This calls for more subtle negotiations, and also for clear rules for monitoring and evaluation. It creates opportunities for net benefits to emerge at local level, beyond compensation for direct costs of implementation. Conditionality can be used for financial payments (as in most market-based delivery contracts for goods), but also for land tenure in sensitive watershed areas (Suyanto et al. 2008), with maintenance of healthy watersheds as a condition for the continuation of land-use rights.

These three principles (realistic, voluntary and conditional) refer to effectiveness, when measured for impact on ES, and efficiency, when effectiveness is expressed per unit investment by ES beneficiaries. A fourth principle, pro-poor, refers to fairness.

(4) Pro-poor: access, process, decision making and outcomes of the schemes are differentiated by wealth or gender among ES providers and beneficiaries, and support a positive bias towards poor stakeholders in either group to comply with the Millennium Development Goals and as a step towards long term sustainability.

Rural poverty is increased by environmental degradation, but may also contribute to its cause. ES issues cannot be sustainably secured without reduction in poverty, but if payments focus on land owners, they may increase local inequity. The type of reward may need to be based on the local determinants of poverty and address key local concerns.

Leimona et al. (2009) analyzed the potential for PES to have a significant effect on poverty reduction in the uplands of Asia. In terms of cash-flow, the potential is limited if expressed on a per capita basis, as the potential number of beneficiaries is large. The potential total value of financial transfers in enhancing ES can be expressed relative to the current income of poor ES providers. Given a total value, either a small group can benefit substantially or a large group marginally, but policy-relevant outcomes on rural poverty alleviation can only be expected if a large group can benefit at a daily income level that helps in meeting the US\$1 per person per day threshold (or its national poverty line equivalent). Leimona et al. (2009) expressed the per capita benefits in terms of a number of dimensionless ratios of upstream and downstream: area, population density, income, willingness to pay by downstream beneficiaries, transaction costs and the offset-fraction of the opportunity costs of alternative land uses that might generate more income, but provide fewer ES. Using available statistics for Indonesia, an across-the-board target of a 5% increase in disposable income in the uplands is only feasible in specific contexts, where area and population ratios differ from the average and/or if the downstream population is willing and able to pay at least 4% of their income as a contribution to ES provision in the upstream area.

2.4. Action research at sites and national level

The RUPES Phase I has been in operation since 2002 and has developed a set of six action research³ sites in Indonesia, the Philippines and Nepal⁴ to build working models of rewards for ES schemes adapted to the Asian context. Targeted action research is identifying the ES and how can they be measured. It is looking at who the rewards should go to, who will pay the rewards, how and in what form they would be collected, and what amount or form is appropriate. We are analyzing how innovative institutional arrangements and reward mechanisms can be applied to foster local development and environmental conservation.

These questions, in essence, were the basis for the exploration of the realistic, voluntary, conditional and pro-poor principles as elaborated in the conceptual basis of the program (Tomich, Thomas, and Van Noordwijk 2004; Van Noordwijk, Tomich, and Chandler 2004). The four principles as currently recognized (Swallow 2007; Van Noordwijk, Leimona, Ha et al. 2008) became a major vehicle for synthesizing the main lessons learnt from the action research mode, where researchers and project staff reflected together with local project partners on what had been achieved. An overview of the RUPES and learning sites is provided in Table 2.1, with characterization of the main ES issue, the type of conditionality and the mechanism under development.

³ Action research is a systematic, reflective study of one's actions and the effects of these actions will be analyzed, shared, formulated to new plans for action during the next cycle. The Center for Collaborative Action Research defines action research as "a way of learning from and through one's practice by working through a set of reflective stages that helps a person develop a form of 'adaptive' expertise". Source: http://cadres.pepperdine.edu/ccar/define.html downloaded on February 17, 2010.

⁴ Publications in various forms are accessible through the website. The models, along with the national policy dialogues, were initiated in Indonesia, the Philippines and Vietnam. An international workshop for practitioners and scientists reviewed and synthesized the results of the RUPES Phase I project.

Site	Focus of environmental	Conditionality applied	Type of scheme and current status	
	service	(see Figure 2.1)		
Indonesia				
Bungo	"Jungle rubber" agroforestry	Level IV		
	system for conservation of the diversity of local plant species and wildlife habitat	Management plan for rubber agroforestry in general, including specified agricultural techniques	 Hutan desa ("village forest" recognition by central government for local forest management role within watershed protection forest 	
		No slash-and-burn practices		
		Minimizing illegal logging at the buffer zone of the adjacent national park and traditional	 Lesting mini-hydropower as intermediate reward for biodiversity conservation 	
		community forests lubuk larangan	 A private buyer (automotive wheel industry) showing intersect in rubber for 	
		No intensive or commercial harvesting of non timber forest products or hunting	interest in rubber for "green" vehicles	
Cidanau	Water quality and regular flow for private water companies	Level II		
		Planting and maintaining timber and fruit trees with the total minimum of 500 trees ha ⁻¹ for five years	 A private water company is paying US\$120/ha for the contract 	
Singkarak	Water quality for hydropower, native fish conservation and ecotourism	Level IV		
(Watershed)		Planting a 40-ha grassland with timber and fruit trees	 Conservation fund from local government to revitalize organic coffee in the upstream watershed 	
Singkarak		Level I		
(Voluntary Carbon Market)	voluntary markets under land rehabilitation setting	Planting and maintaining a specified number of trees to achieve an agreed amount of carbon sequestration	 Carbon market negotiated with private buyer (consumer goods distributor) 	
Sumberjaya	Watershed rehabilitation for the District Forestry Service	Level II		
(Community Forestry)		Planting and maintaining a specified number of trees with a particular composition of species	 Conditional tenure rewarded to farmer groups 	
Sumberjaya	Water quality for hydropower	Level I		
(River Care)		Conducting collective action in riparian rehabilitation and sedimentation reduction to achieve a specified percentage (>30%) of erosion reduction	 Hydroelectric Power company (HEP) royalty agreements signed for River Care groups along the river 	

Table 2.1 Site level experience in the RUPES Phase I project in Asia

Site	Focus of environmental	Conditionality applied	Type of scheme and current	
	service	(see Figure 2.1)	status	
The Philippines				
Bakun	Water quality for hydropower	Level III		
		Setting up management plan to rehabilitate watershed, including sustainable horticul-ture practices	 HEP royalty agreements signed 	
Kalahan	Carbon sequestration under voluntary market	Level I		
		Planting and maintaining a specified number of trees to achieve agreed amount of carbon sequestration	 Carbon market initial agreement with private buyer (automotive industry) 	
Nepal				
Kulekhani	Water quality for hydropower	Level III		
		Setting up management plan to rehabilitate watershed, including sustainable horticulture practices	 HEP royalty agreements signed 	

Throughout the implementation of the RUPES project, the distinction between rewards (which can come in any currency derived from any of the five livelihood capitals – natural, financial, human, social and physical – and payments (which are expected to be in monetary terms) was a recurrent topic of debate. On further reflection, three paradigms were identified in this debate: commoditized environmental services (CES), compensation for opportunity skipped (COS) and co-investment in stewardship (CIS), as explained in the next section.

2.5. CES/COS/CIS paradigms for compensation and rewards to enhance ES

Communities living in the landscape and managing (*de facto* if not always *de jure*) parts of its resources produce both marketable goods and environmental services (Figure 2.2) through their access to the five livelihood capitals. Each of these capitals increases or decreases flow processes. In addition to that, the community can derive income from the temporary export of labor as another way of using its resources.

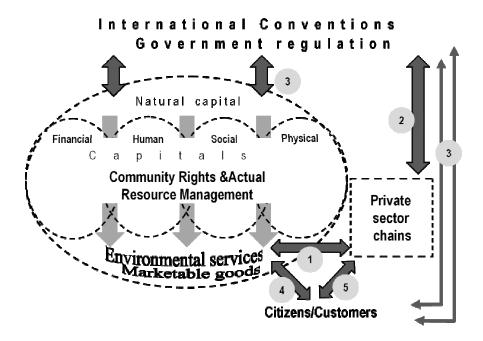


Figure 2.2 Relationships between environmental goods and services provision, actors in the landscape and five assets (capitals): natural (soil, land and water), human (capacity to manage resources), social (healthy local institutions), physical (adequate access to public infrastructure), and financial (adequate money to invest)

In a landscape, the community deals with three other main groups in five major ways (see arrows in Figure 2.2):

- 1) Private sector entities who buy marketable commodities for further processing and trade and/or use the landscape resources for added value (e.g. through hydropower or the sale of drinking water),
- 2) Governments imposing rules on the private sector and their interaction with ES

Government agencies, sometimes acting to represent international conventions, regulating what the community is allowed to do, how it has to organize its administration and how it can be part of development processes prioritized at higher levels,

3) Consumers who buy local goods and may be interested in supporting ES as well,

Consumers elsewhere in the world who opt for competitively priced goods, but also have concerns about the status of poverty indicators, natural resources and human rights in the area.

The government as regulators can use three methods (loosely identified as carrots, sticks and sermons) to influence local resource management: (A) financial incentives (e.g. tax reduction); (B) spatially explicit regulation of resource access and procedures for their enforcement (e.g. putting fences surrounding protected area); and (C) moral persuasion. The regulators obtain their income primarily from the private sector and their political power comes from votes from the local community. In this

latter instance a balancing act arises that can be quite distinct (and distant) from the concerns of the external consumers.

The interactions with the private sector are primarily through the sale of marketable goods, but may also involve investments in provision of agricultural inputs, land clearing and technology, as in outgrower schemes. The private sector transforms local marketable goods and ES (such as a regular supply of clean water) into marketable goods with added value. It prefers to have free access to public ES, but will settle for a range of other options to secure continued access to the resources it needs. Options that link financial outlays to greater security and a competitive edge in resource access are preferred. The private sector, however, also needs to produce goods with competitive pricing for its consumers that match their expectations of quality. If the private sector needs to invest in local ES and human welfare, this has to be reflected in the price of goods.

CES, COS and CIS are three paradigms or ways to organize thinking about, and analysis of, compensation and rewards (including payments) for ES involving various combinations of the actors in Figure 2.2. The three paradigms differ in conditionality (Figure 2.1) and in primary actor relationships (Figure 2.2): arrows 1 and 4 for CES, 2 and 3 for COS and 1, 3 and 4 (backed up by 2 and 5) in case of CIS.

2.5.1 Paradigm CES: commoditized environmental services

Paradigm CES is where ES procurement operates at conditionality level I (Figure 2.1) based on actual service delivery and direct marketability. The CES paradigm is focused on direct interaction between the community which provides ES (or the ES providers) and ES beneficiaries (arrows 1 and 4 in Figure 2.2). The price level for recurrent monetary payments in this paradigm may be fully negotiable (based on supply and demand) and provides new sources of income for those who can control land and the other resources necessary in the production of ES. Innovations can be expected in how to cost-effectively enhance commoditized ES production. There is no explicit poverty target.

2.5.2 Paradigm COS: compensating for opportunities skipped

Paradigm COS is paying land users for accepting restrictions (either voluntary or mandatory) on their use of land. COS has conditionality at level II or III (Figure 2.1). The basis of contracts depends on the achievement of an objectively measurable condition of the (agro)-ecosystem or the expended level of effort (or restrictions in input use). The COS paradigm focuses on relations between government on one hand (on behalf of its citizens) and the private sector and local community on the other (arrows 2 and 3 in Figure 2.2). This paradigm may involve recurrent monetary payments based on restrictions imposed by local or national government and/or voluntarily accepted on privately-owned land with the possibility of collective action. The basis of financial compensation in this paradigm is the opportunity costs of foregoing economically attractive and legally permissible land-use patterns that reduce ES. Poverty reduction targets can be added through differentiation in pay where prices are externally set rather than freely negotiated.

2.5.3 Paradigm CIS: co-investment in (landscape) stewardship

Paradigm CIS is focused on assets and generally aspiring conditionality at level IV (Figure 2.1), with levels II or III in transitional forms. It combines arrow 3 in Figure 2.2 with arrows 4 and 1 (in response to arrows 5 and 2). Relative to a collectively owned or state-owned land and natural resource

base, it can include A) negotiated tenure, conditional on ES maintenance; B) reduction of land-use conflicts and their collateral damage to ES; C) investment in improved public services, feeder roads under community control, and D) land use and development planning that creates employment that does not damage ES. The conditionality level IV (entrust the local resource management) is where the buyers have full trust that the management plan (including local monitoring) set up by the community will enhance the provision of ES with a flexible contract, broad sanctions and a monitoring requirement. CIS explicitly adds social capital to the mix.

2.6. Result

2.6.1 Linking principles, sites and paradigms in RUPES sites

Table 2.2 summarizes the links between different paradigms and principles in enhancing ES. Within the RUPES experience, the voluntary carbon project in Singkarak, Indonesia (Leimona et al. 2006) and Kalahan, the Philippines (Villamor and Lasco 2006) has come closest to the CES paradigm. It relates land use and ES with certified emission reduction as the proxy for measuring ES. The CES paradigm was also tested in a watershed context in the *River Care* case study in Sumberjaya (Suyanto 2007). RUPES and a hydropower company experimented with a performance-based payment for reducing the sediment load in streams based on locally selected actions, after a common diagnostic phase. In practice, however, unraveling the effect of climatic variability and landscape condition on the performance parameter (sediment concentration) proved to be complex (Bruijnzeel and van Noordwijk 2008)⁵. As the case evolved, performance below the previously agreed baseline was still accepted by the buyer as due to force majeure. Explicit appreciation by the hydropower company for the efforts made effectively brought in CIS-type social relationship building beyond a market-based CES.

The market-based CES paradigm presupposes individual property rights because, generally, the contractual arrangement strictly clarifies "who provides what and how much". However, our action research sites showed that collective rather than individual household decisions received most attention, with reliance on existing local perceptions of rights and responsibilities, even for the CES paradigm such as in Singkarak and Sumberjaya . Furthermore, monitoring the actual delivery of ES can be problematic with technical difficulties for the community (Leimona, Joshi, and Van Noordwijk 2009).

2.6.2 Linking principles, sites and paradigms elsewhere

Reanalysis of popular global PES schemes, such as the Proambiante program in Brazil, the Pimampiro case in Ecuador (Wunder and Albán 2008; Echevarria et al. 2004), and Costa Rica's *Pagos de Servicios Ambientales* (PES) program and related ES payment schemes for (assumed) watershed functions in Latin America (Southgate and Wunder 2007) and Asia (Munawir and

⁵ The paper discusses complex interactions between weather and vegetation, and factors influencing the restoration of watershed functions. For example, the intensity of rainfall is the most important factor affecting annual water yield. Humaninduced action, such as removal of forest, initially increases annual water yield. Further, people can influence this process by choosing the type of vegetation (such as replacing trees with less "thirsty" plants such as grasses and annual crops that allow groundwater reserves to recover as long as soil degradation is kept moderate) and the degree of soil compaction in subsequent years. An interesting question that is relevant to any ES payment scheme is, "Who is the main provider of rainfall (that influences annual water yield)?"

Vermeulen 2007; Leimona, Joshi, and Van Noordwijk 2009), shows that these cases fit the COS paradigm. They use the efforts of ES providers (such as planting trees) as the weaker proxy for measuring the ES provisions (such as regular water flow for domestic water users).

	Paradigm CES	Paradigm COS	Paradigm CIS
	(Commoditized Environmental Services)	(Compensation for Opportunities Skipped)	(Co-Investment in Stewardship)
Examples in global literature	Most of the voluntary carbon market	Proambiante program, Brazil Pimampiro, Ecuador PSA program, Costa Rica Most of the payment schemes for (assumed) watershed functions in Latin America and Asia	Grain for Green project, China National PES project, Vietnam Andes, Bolivia (Asquith, Vargas, and Wunder 2008)
Example studies in RUPES (Table 2.1)	Sumberjaya (River Care) Singkarak (Voluntary Carbon Market) Kalahan (Voluntary Carbon Market)	Cidanau	Bungo Singkarak (Watershed) Sumberjaya (Community Forestry) Bakun Kulekhani
Do schemes meet the principles?			
Realistic	Yes, as long as ES is measurable	Only if correctly targeted. Mostly long-term	Mostly long-term
Voluntary	Yes, for those who are in a position to control and enhance ES	Yes, for those with rights and opportunity to reduce ES	Yes, for collective action scheme, FPIC depending on local social capital and decisions
Conditionality (Figure 2.1)	Level I	Levels II-III	Levels I–IV
Pro-poor	Possibly not: pre-supposes tenure security	Possibly yes, depending on allocation rules	Mostly yes, depending on local institutions
ES provision, ensuring the with tangible effectiveness of the project effort level ra		Relatively easy to monitor with tangible indicators at effort level rather than outcome level	Trust-building and reciprocity redress past inequalities
Primary challenge	Considerable risk to the ES providers if their efforts do not pay off. The monitoring process requires technical capacity because of complexity in measuring ES.	The conditionality might not directly link with the ES provision. Buyers have budget restriction for the financial payments	Need high trust between the seller and buyer – similar to COS, the conditionality might not directly link with ES provision and financial opportunity cost might not be fully paid.

Table 2.2 Experience relevant to three contrasting paradigm across RUPES sites (listed in Table 2.1)

Government-driven PES programs, such as the Grain for Green project in China and Vietnam, and RUPES cases in Bungo, Bakun and Kulekhani, highlight that where poverty is a major issue enhancement of ES cannot be disentangled from development needs. The limited capacity of the actors involved and the lack of biophysical data for a full scientific basis for a PES to be implemented are reasons for broader approaches to enhance ES. As discussed above, communities in developing countries depend greatly on social contacts in managing their landscapes. They share customary, inherited values and respect trust and mutual understanding. This norm influences their relationship with ES beneficiaries and other group members of ES providers, and only dealing with people that they trust adds complexity to the scheme. All of these elements indicate that a CES relying on only money transfer between (individual) ES sellers and buyers with strict conditionality generally cannot work in developing countries. However, COS and CIS schemes have risks for not to be pro-poor when the co-benefit of the scheme cannot exceed both the economic and non-economic costs of the schemes. The magnitude of total benefits received by each ES providers is depended on benefit allocation rules among ES providers (Fisher et al. 2010) and robust institutional design (Corbera, Kosoy, and Martínez Tuna 2007), especially under a collective action scheme.

2.7. Discussion and conclusion

A strict interpretation of realistic, conditional and voluntary PES (paradigm CES or commoditized ES) appeared problematic in most sites and situations. The question "Who deserves to be paid for improving ES?" is not simple in current situations where the lack of clarity on natural resource tenure rights is a major problem in developing countries (Giller et al. 2008). The question "Who deserves pay for not destroying natural capital?" is morally suspect in most contexts. What starts off as an additional incentive may soon be seen as an entitlement. When some get paid and others do not, the results may be interpreted as a potential future threat to ES by those who did not get prime attention. The net effect of PES to the overall level of ES may then decline. This perverse effect is often discussed – and there are some early signs that it may be real in a number of situations. It may be related to the transformation of existing (but underperforming) reciprocity norms to a buyer-seller relation without paying an adequate price. Further analysis of the conceptual failure is needed. The "business" language in which PES is often expressed may be partly to blame (Lele et al. 2010; Kosoy and Corbera 2010; Pascual et al. 2010).

Recent experiments on the interface of behavioral economics and psychology support an interpretation that human interactions within a social capital context follow different rationality rather than interactions that directly involve money (Ariely 2009). Experiments showed that people sometimes expend more effort in exchange for no payment (in a social market, expecting reciprocity) than they expend when they receive low payment (a monetary market). Experimental evidence also demonstrates that mixed markets (markets that include aspects of both social and monetary markets) more closely resemble monetary than social markets (Ariely, Bracha, and Meier 2009). Even subtle reminders of money elicit big changes in human behavior. Relative to participants primed with neutral concepts, participants primed with language about money preferred to play alone, work alone, and put more physical distance between themselves and a new acquaintance (Vohs, Mead, and Goode 2006). On the other hand, reminders of money prompted participants to work harder on challenging tasks and led to desires to take on more work as compared to participants not reminded of money (Vohs, Mead, and Goode 2008). Image motivation, the desire to be liked and well-regarded by others, as a driver in prosocial behavior (doing good) is crowded out by extrinsic monetary incentives (doing well) (Ariely,

Bracha, and Meier 2009). Monetary incentives may be counterproductive for public pro-social activities, when they undermine existing norms and are not sufficient and/or durable enough to offset this loss of intrinsic motivation. Replacing the "payment" concept by "co-investment" language is an effort to appeal to both social and financial concepts. Whether or not this can work at a universally human psychological level and/or in a culture-dependent learned set of norms will require further analysis and experimentation.

The interest in long-term assets versus current services varies among the ES and the amount of placebased investment of ES beneficiaries. For example, the economic lifespan of the investment of a hydropower company or drinking water reservoir requires a direct matching with the time over which the ES are needed. A more mobile tanker-level drinking water supplier may have more choices, and thus less reason to invest for long time periods. Global concerns about biodiversity are focused on slowing the rate of anthropogenic biodiversity loss, with a long-term perspective. So, short-term PES schemes, which postpone local extinctions by a few years, are pointless.

Only a small part of the ES can be "packaged" in quantities that can be traded in open markets, detached from the place of origin of the commodity. Reducing net emissions of greenhouse gases may appear to be the least place-bound, since greenhouse gases have similar effects on the atmosphere wherever they are emitted or sequestered. Therefore, the carbon market is probably the closest approximation to a full commoditization of ES. However, even here current contractual obligations include aspects of permanence or the complex and low-value "temporary emission reduction credits" that were created for Afforestation/ Reforestation of the Clean Development Mechanism (CDM) in the Kyoto Protocol and have found little application (Van Noordwijk, Leimona, Villamor et al. 2008).

The comparison of rehabilitation versus avoided degradation or deforestation may illustrate a further point. Rehabilitation may require an initial investment. Avoided degradation or deforestation is a recurrent offsetting of forgone opportunities for more economically beneficial land use that still exists. The institutions for investment in projects that supposedly start a self-sustaining path (such as rehabilitation projects) are more open to private sector engagement than are those involving the long-term modification of incentives (such as avoided degradation or deforestation projects). The latter may be difficult without the involvement of public sector institutions. The illustration above can show the contrast: one-off investment (for rehabilitation) versus recurrent payments (for avoided degradation or deforestation), and flows of ES (due to rehabilitation) versus securing assets (due to avoided degradation or deforestation). The simple PES paradigm thus requires revision or enrichment of both arguments – payment versus investment and flows versus stock.

In a PES concept as defined by Wunder (2005) the markets may ultimately become the mechanism to efficiently balance supply and demand for ES, but at this stage information is restricted, asymmetrical (Ferraro 2008) and incomplete. Brokers are needed to provide access to knowledge and clarify bargaining positions. On the other side of the spectrum, a benevolent top–down governance system that tries to impose fairness in actions to enhance ES as public goods will require detailed knowledge of how ES are affected by the many options and realities in land use. In between these two extreme positions, there is a need for public investment in the development of *boundary objects* or knowledge products that can be accepted by the various stakeholders as a background for their negotiations of

adjusting action. Enhancing ES through forms of compensation, rewards or payments requires linking knowledge and action, and so may benefit from boundary organizations⁶ (Cash et al. 2006).

2.7.1 Scale issues

Within a PES scheme, the financial rewards obtained by voluntary enhancement of ES must at least offset the real opportunity cost of modified land use (and opportunities forgone), after paying the transaction costs. Levels of reward higher than this will provide real benefit, but the benefits may also be thought to derive from local spinoffs through enhanced local ES. In the paradigm of co-investment in (environmental) stewardship (i.e. CIS) this cost–benefit approach is considerably broadened. The function of total capital values (i.e. natural, human, social, physical and financial) supplied to ES providers through various forms of investment and rewards must match their opportunity cost in terms of the functions of all five capitals plus transaction costs. Transaction costs may themselves have a positive aspect of relation-building and external communication that can be valued. This broader approach involves tradeoffs between capital types, as well as tradeoffs between land-use practices that vary in their provision of goods and services. It may defy quantitative analysis.

With global concerns over climate change, the global architecture of incentives to reduce emissions from land use and land-use change (including forestry) is under debate. The criteria of realistic, voluntary, conditional and pro-poor apply at the global scale of interactions between countries, as much as they apply at the local scale of CRES. However, there is considerable scope for nested systems that allow countries to exchange greenhouse gas emissions for financial incentives at the national border, and use this for an array of local incentives for forms of sustainable development that are compatible with "high carbon stock livelihoods" (Swallow and Van Noordwijk 2008). The existing legal framework for forest management may need to be adjusted so that the conditionality is appropriately regulated (Galudra et al. 2008). At the local level a number of barriers to farmer tree planting and community-based forest management have been identified, such as lack of land-use rights, good planting material, know-how on tree management and access to markets for tree products (Roshetko et al. 2008; Van Noordwijk, Suyamto et al. 2008). A multi-scale approach may use paradigm CES in the relationship between countries, exchanging financial capital for verifiable and agreed emission reduction, while the government uses the funds so obtained (or the loans that can be repaid in such a way) for mechanisms that are following COS or CIS language and logic, providing co-investment in generic ES that happen to have carbon co-benefits, rather than targeting emission reduction as their primary goal.

In summary, our experiences in Asia suggest that PES schemes may need to address a livelihoods approach that considers the five capital types (human, social, physical, financial and natural) in their interactions across scales. The interactions of all livelihood capitals address the preconditions for the CES and COS paradigms and may well have to be the foundation for all such efforts. A language of CIS: "co-investment" and "shared responsibility" may be more conducive to the type of respect, mutual accountability and commitment to sustainable development that is needed. It retains reference to social exchange rather than financial transactions. Yet, there are opportunities for phased strategies. After creating a basis of respect and relationships through the paradigm of CIS there may be more space for specific follow-ups in the paradigm of CES for actual delivery of ES to meet conservation objectives. The simple conceptual scheme of buyers, sellers, intermediaries and regulators that was

⁶ Organizations that sit, at least metaphorically, in the territory between science and politics – interfacing or bridging the pursuit of scientific research with policy decision and public actions.

used in many initial developments of PES schemes may need to be modified to incorporate a more holistic livelihoods perspective and the combined efforts through moral persuasion, regulations and rewards to modify local resource-use decisions in the uplands.

3. Can rewards for environmental services benefit the poor? Lessons from Asia

Emerging approaches to payment for environmental services (PES) mostly only focus on the efficiency in provisioning the environmental services. Nevertheless, neglect of the perspectives of all actors in the landscape and their livelihood strategies can jeopardize the success of PES and contradict the global mandate. Rewards for environmental services (RES) link global priorities on poverty reduction and environmental sustainability and are designed to balance effectiveness and efficiency with fairness and pro-poor characteristics. This paper assesses some key issues associated with design and implementation of RES by developing and exploring two propositions related to conditions required for RES to effectively contribute to poverty alleviation, and to preferred forms of pro-poor mechanisms. Our first proposition is that only under specific circumstances will actual cash incentives to individual RES participants contribute substantially to poverty alleviation in ES provider communities. The second proposition is that non-financial incentives to ES providers will contribute to reducing poverty by linking the community (participants and non-participants) to access to various types of capital (human, social, natural, physical and financial). A review of key ratios of relative numbers and wealth of service providers and beneficiaries supports the first proposition and rejects the notion of widespread potential for reducing upstream rural poverty through individual cash payments. Results of community focus group discussions support the second proposition through context-specific preferences for mechanisms by which RES can help trigger conditions for sustainable development.

This chapter is published as Leimona, B., Joshi, L., Van Noordwijk, M., 2009. Can rewards for environmental services benefit the poor? Lessons from Asia. International Journal of the Commons 3, 82-107.

3.1. Introduction

The basic rationale for payments for environmental services (PES) is that without benefit transfers that are conditional on environmental service delivery, decisions on local resource use tend to overexploit resources and ignore effects on external stakeholders. Given sufficient scope of independent decision making by people whose actions influence environmental services (ES), incentives from those who receive the services can be effective to ensure continuity of ES. While beneficiaries of ES would generally like to receive these services free of charge, the legitimacy of resource use by others may have to be accepted and PES may be a viable option if it can lead to actual protection and restoration of natural resources and ES. For upstream ES providers, payments must be sufficient to exceed costs for opportunities voluntarily foregone in order for net benefits to emerge.

Design of PES schemes as an incentive-based approach is an alternative to the command-and-control approach that has usually preceded it (Ferraro 2001; Ferraro and Kiss 2002; Wunder 2005, 2007). Yet, since payments can only be provided for legitimate resource management, the effective functioning of PES mechanisms requires redefinition rather than abolishment of rules and their enforcement. PES refers to a wide range of potential incentives made to ES providers, ranging from one-off direct payments by ES beneficiaries to ES providers to more complex 'market' mechanisms involving offset credits traded among many buyers and sellers (Smith et al. 2006; Scherr et al. 2006). Four types of PES schemes can be distinguished and differentiated by the degree of government intervention in administration of the schemes, by the characteristics of the buyers and sellers, and by the source of payments: (1) private payment scheme; (2) cap-and-trade schemes, under a regulatory cap or floor; (3) certification schemes for environmental goods; (4) public payment schemes, including fiscal mechanisms.

In developing PES schemes, economic incentives are seen as the core consideration and conservation is targeted more directly than when it is integrated into broader development approaches (Wunder 2005). Realistic schemes need to be based on clear and recognizable cause-effect pathways involved in the production of ES. Proxies representing these pathways can be accepted as a basis for conditionality only in so far as these proxies are themselves subject to regular evaluation and refinement.

Neglect of the perspectives of all actors in the landscape and their livelihood strategies can jeopardize the success of PES schemes, such as when programs are disrupted by communities who do not benefit from a PES. Furthermore, under global imperatives such as the United Nations Millennium Development Goals (MDG), concerted action will be required by all sectors of society to achieve MDG targets such as halving the number of people living in absolute poverty by the year 2015. Balance at the nexus of conservation and poverty alleviation is needed to achieve these dual goals. But how to combine PES with broader development approaches remains a major challenge in Asia.

PES mechanisms need to balance effectiveness and efficiency with fairness and pro-poor characteristics, with transaction costs as obstacles to both. Advocates of effectiveness and efficiency tend to see transactions in economic terms and generally prefer the term 'payments'. Proponents of fairness and equity dimensions as elements that need to be added to effectiveness and efficiency prefer the broader concept of 'rewards'⁷. (Van Noordwijk, Leimona et al. 2007) developed a set of

⁷ In this paper, we consistently use 'rewards for environmental services (RES)' for our concepts and findings and 'payment for environmental services (PES)' for other special cases focused on financial transactions.

principles and criteria⁸ for rewards for environmental services (RES) that are summarized in four attributes (realistic, conditional, voluntary and pro-poor).

- (a) *Realistic*: A RES should be able to reduce and avoid threats to environmental services that are likely to happen in the absence of further intervention; to do so, benefits gained by both sellers and buyers need to be tangible and sustainable. For ES intermediaries, there must be sufficient values accruing from ES to support development of RES mechanisms.
- (b) *Conditional*: A RES should be able to connect actual ES provision with the reward being provided, in a manner that ensures transparency regarding conditions when rewards can be granted or not.
- (c) Voluntary: A RES is voluntary when engagement of ES providers in RES schemes is based on free choice rather than on being the object of regulation. The key distinction between RES and purely regulatory solutions to ES issues is that both buyers and sellers voluntarily agree on RES contractual agreements. Bargaining power of both buyers and sellers can increase with insights into each other's strategies.
- (d) *Pro-poor*: A RES considers equitable impacts on all actors, and design of RES mechanisms is positively biased towards poor stakeholders.

In this paper, we assess some key issues associated with design and implementation of RES by developing and exploring two propositions related to conditions required for RES to effectively contribute to poverty alleviation, and to preferred forms of pro-poor mechanisms. These propositions are explored through analysis and empirical findings from a set of case study sites in Asia where RES projects are being implemented.

3.2. Key issues for Rewards for Environmental Services

The pro-poor nature of a RES scheme can be interpreted from either a design or a poverty impact perspective. RES strategies can be deliberately designed to be biased in favour of the poor when considering tradeoffs between the efficiency and fairness of the mechanisms employed (Gouyon 2003); (Van Noordwijk, Leimona et al. 2007). From a poverty impact perspective, a RES can be assessed by its contribution to poverty reduction through payments that actually reach poor land users or poor ES providers. A RES could, for example, target support for small and medium sized farmers and land owners, and even give them additional portions of benefits such as income from RES (Hope et al. 2005); (Van Noordwijk, Leimona et al. 2007).

3.2.1 Stages in developing RES and their constraints

Literature on PES is already rich with discussions on a broad range of issues and constraints in establishing pro-poor PES, mostly in the context of Latin America (Pagiola, Arcenas, and Platais 2005; Grieg-Gran, Porras, and Wunder 2005; Robertson and Wunder 2005), with some in Asia (Tomich, Thomas, and Van Noordwijk 2004; Huang and Upadhyaya 2007) and only a few thus far in Africa (Ferraro 2007). Our summary of these constraints is framed by four stages of RES development, recognizing that high transaction costs can be an important constraint in all stages:

⁸ Indicators of such criteria are available in draft version.

- (a) Scoping. This stage clarifies linkages between land management by ES providers and the ES that are actually provided. ES intermediaries and buyers target specific areas considered to be environmental service hot-spots. This spatial specificity may not coincide with areas where the poor live (Grieg-Gran, Porras, and Wunder 2005; Van Noordwijk, Leimona et al. 2007), and the poor may be excluded from such schemes because they may not qualify as ES providers. Even when the poor are legitimate ES providers, they usually own limited land. Most ES services (and payments) are based on particular land use at a given spatial scale. As small land-holders, the poorer members of a community will receive smaller proportions of benefits from PES than their better-off neighbors with larger land holdings. Moreover, PES programs require long-term investment in order to achieve significant environmental impacts, so where land tenure is insecure, it may be difficult to attain these types of investments (Pagiola, Arcenas, and Platais 2005).
- (b) *Stakeholder analysis of RES key actors*. Problems at this stage appear similar to those in the first stage, especially regarding inclusion versus exclusion of the poor as ES providers.
- (c) Negotiation between ES sellers and buyers. Insecure land tenure can become a constraint for ES sellers in negotiating with buyers. It can undermine the legal legitimacy of sellers and limit their access to financial services needed to conduct activities required by the contractual agreement. And since poor people usually have less power in negotiation, there are risks that their voices will be neglected or undermined during contract formulation.
- (d) Implementation problems in reaching the poor. Four types of negative outcomes may be associated with RES implementation. Firstly, PES may provide incentive for powerful groups to take control of currently marginal lands (Landell-Mills and Porras 2002); (Grieg-Gran, Porras, and Wunder 2005; Pagiola, Arcenas, and Platais 2005). Secondly, livelihoods of the landless may be negatively affected if PES conditions limit their access to forested land (Kerr 2002), especially where the landless are women or herders whose livelihoods depend on gathering non-timber forest products, but who do not participate in PES programs. Thirdly, farm laborers may lose their jobs when land use practices promoted by PES have much lower labor intensity (Pagiola, Arcenas, and Platais 2005). Fourthly, since most PES are area-based, there is an obvious risk the local distribution of rewards may further enhance existing disparity in wealth.

3.2.2 Cash incentives and non-financial incentives of RES⁹

The RES argument is built on local provision of environmental services that benefit external stakeholders, but which depend on deliberate human action. Environmental services to be delivered are often supplied at suboptimal levels due to competing opportunities to produce marketable goods and/or participate in paid service or industrial (urban) jobs. RES as a source of income that is in a form equivalent to the benefits derived from marketed goods may shift decision making along the goods versus services trade-off curve for local agroecosystems. This argument may seem to favour financial forms of freely disposable rewards, unless another form of rewards more effectively provides welfare at a collective action level that an individual would not be able to buy with cash in hand.

⁹ We define cash incentives of RES as direct financial payments from ES buyers to ES providers (participants of RES) either to improve their land use practices or to increase ES provisions. Non-financial incentives of RES are non-cash benefits gained by ES providers because of their engagement in the scheme, such as capacity building provided by intermediaries for participants of RES, collective benefits (such as infrastructure), access to microcredit, or various types of recognition from government, which in aggregate can contribute to broader development efforts and include non-participants of RES.

In order to have a significant effect, rewards must be sufficient relative to income and at least commensurate with costs of opportunities that must be forgone. Only then can RES seriously influence decisions about land use and their impacts on local natural capital and provision of environmental services. This criterion may be easier to meet when poverty levels are high.

Cash payments are frequently viewed as having the highest degree of flexibility because they can be converted to local goods and services as prioritized by the receiver. Any other form of reward can be seen as indirect and 'patronizing'. Notwithstanding these valid arguments, in practice, it is often clear that cash payments are much smaller than opportunity costs for people to fully provision an environmental service (Grieg-Gran, Porras, and Wunder 2005; Huang and Upadhyaya 2007); (Leimona, Jack et al. 2008). In most cases, the quantum of payment, often about US\$1 per capita per year, is too small to be very meaningful for receiving households. Thus, we have seen that communities often prefer that cash available for payments be used for village or community funds for social and local development activities. For example, in Cidanau, Indonesia, farmer groups have mobilized themselves to use their payments in ways that can benefit all community members, including protecting and enhancing local water supplies, including investment in water pipes, and building a mosque (Munawir and Vermeulen 2007). In Latin America, communities in a PES initiative for watershed protection in Santa Rosa and Los Negros in Bolivia agreed on an annual payment of one artificial behive for every 10 ha of forest protected for a year (Asquith, Vargas, and Wunder 2008). This has a cash equivalent of about US\$3/ha/year, plus the value of accompanying apicultural training. Other alternatives discussed, including road improvement and marketplace or bridge construction, were more costly. They assumed the mediating NGO would be able to deliver a ready-made complete 'package' of benefits, which appeared to be a rational preference because local capacities for savings, investment and entrepreneurship are limited. Indeed, PES recipients in Santa Rosa specifically rejected the option of payments in cash (Asquith, Vargas, and Wunder 2008; Robertson and Wunder 2005).

Preference for non-financial payments in the Latin American case is consistent with findings from other case studies in Asia (Munawir and Vermeulen 2007; Huang and Upadhyaya 2007). The most frequent reason given by rural people is that money is spent rapidly for conspicuous consumption and in the end leaves no long-run benefits for their livelihoods. However, cases from Cidanau and Brantas show that when access to information and facilitation is available from external parties such as NGOs or local government to support capacity building for starting new business ventures and income diversification, then cash payments can provide small amounts of immediately accessible start-up capital for these new livelihood options (Munawir and Vermeulen 2007).

In developing RES, the service being sold to external groups may also benefit the sellers. Internal benefits to ES sellers may appear to weaken the negotiating position of sellers based on arguments such as "why should we pay for a conservation effort that also benefits the sellers?" But ES buyers often must acknowledge that their limited budget will not be sufficient to provide a competitive choice relative to more profitable alternative land use. Thus, inclusion of additional non-financial benefits received by local people for managing or protecting ES can actually enhance chances for a successful RES when budgets of buyers are limited.

Benefits of non-financial payments can be channelled to a community as a whole and not just to the poor providers among them. Another type of consideration that can often be important is the use of public funds by government or other non ES-buyers to invest in specific assets and infrastructure, such as schools, health centres, or strengthening of human capital with skills not available locally.

Such investments may provide benefits within a timeframe that is compatible with expected external benefits from the environmental service. Thus, various forms of co-investment and mutual responsibility may be able to emerge among ES sellers, ES buyers and government units with compatible mandates.

3.3. Methods

3.3.1 Propositions

Based on our review of literature, case studies and empirical experience, we developed two propositions related to the effectiveness of financial rewards in alleviating poverty:

Proposition 1: Only under *specific circumstances*, will cash incentives from payment for environmental services contribute *substantially* to increasing disposable income and thus poverty alleviation of environmental service providers.

Proposition 2: Indirect non-financial benefits at community scale for those who engage in a RES scheme contribute to reducing poverty by linking the community (both participants and non-participants) to *access* to critical forms of capital, including human, social/political, natural, physical (e.g. infrastructure) and financial (e.g. microcredit).

We explored these propositions at two levels: 1) a model of the potential magnitude of financial payments and their relevance for upstream income (Proposition 1); and 2) analysis of findings from focus group discussions at six RES action research sites across Asia in order to capture stakeholder perceptions of poverty, constraints faced by ES providers, and preferred types of RES (Proposition 2).

3.4. A model of RES value as fraction of upstream income

Assessment of proposition 1 requires estimates of the potential total value of financial RES transfers relative to current income of poor ES providers. Given a total value, either a small group can benefit substantially or a large group marginally, but policy-relevant impact on rural poverty alleviation can only be expected if a large group can benefit at a daily income level that helps in meeting the \$1 per person per day threshold (or its national poverty line equivalent).

In formulating estimates for a potential RES we use an upstream/downstream terminology that can be taken literally in the case of watershed services, and more abstractly in case of biodiversity or climate change mitigation.

A RES scheme that is based on willingness to pay of downstream beneficiaries can generate a total volume of payments TP_d (\$ day⁻¹):

$$\Gamma P_{d} = A_{d} P_{d} I_{d}, \beta_{d}$$

where A_d = Area downstream (ha), P_d = population density downstream (ha⁻¹), I_d = per capita income downstream (\$ day⁻¹) and β_d = fraction of income that is potentially available for such payments. The per capita benefits, expressed as fraction of the upstream income that this can generate upstream (RP_u) are:

(1)

 $RP_{u} = TP_{d} (1 - T) (1 - \alpha_{u}) (A_{u} \cdot I_{u} P_{u})^{-1}$ (2)

where A_u = Area upstream, P_u = population density upstream, I_u = per capita income upstream, T = fraction of downstream payments that is needed to cover the transaction costs and α_u = fraction of what the upstream population receives that is offsetting the opportunity costs of alternative land uses that might generate more income but provide less environmental services. By combining equations (1) and (2) we obtain:

$$RP_{u} = (A_{d} A_{u}^{-1}) (I_{d} I_{u}^{-1}) (P_{d} P_{u}^{-1}) \beta_{d} (1 - \alpha_{u}) . (1 - T)$$
(3)

which expresses the per capita benefits in terms of a number of dimensionless ratios: area, population density, income, willingness to pay by downstream beneficiaries, transaction costs and offset-fraction. RP_u may have to be a 'significant' fraction of upstream income before upstream land users will take notice of the opportunity and respond.

As a criterion for use in exploring proposition 1, we tentatively postulate a modest target of 5% of current average annual disposable income of upstream rural households as a meaningful contribution to poverty reduction. Analysis of existing data can provide the ratios of downstream/upstream population densities, the areas involved and the relative income levels.

3.5. Rewards for environmental services initiatives

To assess proposition 2, we synthesize lessons from the RUPES project¹⁰, which seeks to develop propoor RES mechanisms in Asian contexts. Analyses are based on five years of implementation at six RUPES action sites and other partners' sites in Indonesia, the Philippines and Nepal, combined with findings from participatory research conducted to elicit information about people's perceptions and preferences related to potential payments for environmental services.

The study sites (Table 3.1) include biodiversity-rich jungle rubber (Bungo), good quality sources of upstream river and spring water (Singkarak), suitable land and climatic conditions for coffee plantations (Sumberjaya) and for upstream agricultural crops such as vegetables and rice (Bakun and Kulekhani), and both high biodiversity and abundant water (Kalahan). All sites are forest areas considered to be "under threat", where communities are allowed to harvest non-timber forest products for their own consumption. As in upstream areas in other parts of Asia, average areas of household cultivable land are less than 2 hectares, and most sites are located in undulating upstream areas.

¹⁰ The Rewarding Upland Poor for Environmental Services that they provide (RUPES) project Phase I was a project coordinated by the World Agroforestry Centre (2002-2007). The goal of the project was to enhance the livelihoods and reduce poverty of the upland poor while supporting environmental conservation through rewards for ES. For further reference, see http://www.worldagroforestrycenter.org/sea/networks/rupes/index.asp. To enhance the livelihoods and reduce poverty of the upland poor while supporting environmental conservation on biodiversity protection, watershed management, carbon sequestration and landscape beauty at local and global levels.

Site	Focus of ES	Current status		
Indonesia				
Bungo	Jungle rubber for conservation of the diversity of local plant species and wildlife habitat	 Testing mini hydropower as intermediate reward for biodiversity conservation A private buyer (automotive wheel industry) showing interests for rubber for "green" vehicles 		
Singkarak	 Water quality for hydropower, native fish conservation and ecotourism Carbon sequestration for voluntary markets under CDM setting 	 Conservation fund from local government to revitalize organic coffee in the upstream watershed. Carbon market negotiated with private buyer (consumer goods distributor) 		
Sumberjaya	 Water quality for hydropower Watershed rehabilitation for the District Forestry Service 	 Conditional tenure rewarded to farmer groups Hydroelectric Power company (HEP) royalty agreements signed for River Care groups along the river 		
The Philippines				
Bakun	Water quality for hydropower	HEP royalty agreements signed		
Kalahan	Carbon sequestration under voluntary market	Carbon market initial agreement with private buyer (automotive industry)		
Nepal				
Kulekhani	Water quality for hydropower	HEP royalty agreements signed		

Table 3.1 Action sites for testing reward mechanisms

Bungo. In Bungo, farmers are committed to preserving jungle rubber biodiversity. The challenge of developing mechanisms for payments for biodiversity services is that jungle rubber does not shelter any charismatic animal species. Rather, it functions by providing important corridors that allow movement of wild animals and dispersal of plant species. Rubber gardens in Bungo household portfolios consist of both small plots of intensively managed rubber and small plots of extensively managed jungle rubber located either near their villages or further away. Farmers regard jungle rubber as a second best management system, after the more intensive monoculture plantations they would plant if they had the resources to do so. Farmers agreed to maintain jungle rubber based on rewards that enhance the value of their intensively managed agroforestry plots, while awaiting a longer term RES. The bundling of biodiversity conservation and watershed functions from jungle rubber is also being tested by installing micro hydropower plants to bring electrical supply to villages.

Sumberjaya. About 40 percent of this 45,000 ha watershed is protected forest. It has a history of conflict, including forced evictions that caused relationships between local people and various levels of government to deteriorate rapidly. The RUPES-Sumberjaya project has facilitated conditional tenure agreements for community-based forest management that provide rewards by reducing transaction costs for possible win-win solutions. Under this approach the government acknowledges that properly managed agroforests can bring the same watershed benefits as natural forests. In exchange for secure land tenure, farmers promise to conserve existing patches of natural forest and to use good management practices. Another RES scheme employs a RiverCare group to respond to

challenges of conditional reward schemes. Community members of this group learned to monitor and control local sources of sediment in their streams and take soil conservation actions. Under a financial reward scheme, the hydropower company provides some upfront funds and then pays additional specified amounts based on effects actually achieved. RUPES also tested direct payments to the community based on a sliding scale starting at US\$250 for a sediment reduction of less than 10%, and up to US\$1,000 for a sediment reduction of 30% or more. This is an example of a payment for watershed services directly tied to delivery of the service – in this case reduction of sedimentation in the river.

Singkarak. Singkarak Lake is located in West Sumatra, well known for its culture of blending its matrilineal society with Islamic tradition, entrepreneurship, a strong tradition of village governance (Nagari), and collective management of land belonging to clans (Ulayat Kaum) and local Nagari groups (Ulayat Nagari). In 2002, National Strategy Studies on CDM conducted by the Indonesian Ministry of Environment identified the Singkarak watershed as a potential site for implementing a national reforestation-carbon project. But despite its preparedness, the project has no confirmed buyers of the carbon. One of the difficultness in identifying investors is that the project was initiated when most rules regarding implementation of the Kyoto Protocol and the carbon market in Indonesia were still in an embryonic stage. Beyond the carbon market, the RUPES-Singkarak team sought to have hydropower royalty money flow to upstream communities, to clarify links between land use and environmental services, and to facilitate emergence of appropriate institutional arrangements for managing land use. In 2005, the Nagaris surrounding the lake received about US \$40,000 under their first allocation of hydropower royalties. The system uses criteria that include compensation for damage to livelihoods in *Nagaris* bordering the lake, which favors relatively poor *Nagaris*. Funds are intended to provide incentives for maintaining healthy environmental conditions. As the amount of royalties available depends on the amount of electricity produced, all players have a strong interest in the good performance of the hydropower company.

Bakun. The Philippines also has a policy of royalty payments for hydro-power. There is a tax of about 2% on the value of power produced, some of which is meant to be spent locally, but rarely is. At the Bakun site there is also an agreement between the hydro-power company and local government providing a royalty of another 2% of the value of the power in return for watershed protection. But there are no specific targets for watershed protection. The Bakun Indigenous Tribes' Organization (BITO) has attempted to negotiate additional payments, but has not succeeded. BITO is also negotiating with the local government to utilize a portion of their royalty revenue for conservation. BITO has been more successful in negotiating an agreement with the hydro-power company for a new project. The company will also pay an annual amount of P500,000 (about US\$10,000) to the *barangay* government where its plant is located. The *barangay* of 316 households will benefit from these payments, which were negotiated by BITO and facilitated by the National Council of Indigenous Peoples (NCIP).

Kalahan. The Kalahan forest reserve in Nueva Vizcaya province of the Philippines supports the livelihoods of approximately 550 Ikalahan families, as well as forests with diverse plant and animal species. Resources in the reserve, which covers 14,730 hectares of ancestral land, are managed by the indigenous Ikalahan people under an agreement with the Philippine Government. Originally hunters and gatherers, the Ikalahan have been swidden farmers for at least two centuries, coaxing the thin, acidic soils of their land to produce their traditional food, sweet potatoes or *camote*. Implemented by the Kalahan Educational Foundation (KEF), the RUPES project is developing contracts for carbon sequestration with carbon buyers. Monitoring of forest reserve carbon stocks is an on-going activity

for avoided deforestation buyers. To date, the KEF has conducted preliminary activities to prepare for these markets, especially through project idea notes and awareness building among members of the indigenous group.

Kulekhani. In Nepal, the Kulekhani watershed is located in Makwanpur district of the Central Development Region of Nepal, 50 km southwest of Kathmandu. The watershed supplies water to two major hydropower plants that generate about 17 percent of Nepal's current total hydroelectricity. The state hydroelectric company by law pays royalty to the central government, who then channels part of the royalty back to districts. Thus, the hydropower company, the central and district governments all benefit from the hydrology services that Kulekhani conservation activities provide, making all three potential buyers. Existing policy is for generators to pay a 6% royalty on the value of hydro-electric power they produce. The distribution of the payment is 88% for the central government and 12% for the district. After formal assessment of the current socio-political scenario and existing laws and regulations in Nepal, an alternative mechanism of reward transfer was proposed wherein the district government sets aside a portion of its hydropower royalty from the central government for the upland communities. A newly established group with representatives of Kulekhani communities proposed conservation programs as their contract commitment to the royalty share. The project has been successful in securing an agreement that 20% of the royalty paid to the district will be given to the local village administration (known as the Village Development Committee) at Kulekhani. This amounts to 0.144% of the value of power produced, which for Kulekhani is about US\$50,000 per vear.

3.6. Participatory approach and data analysis

To explore the second proposition, we conducted focus group discussions with communities at each site on how they perceive poverty, constraints in implementing RES, and preferred types of RES. To ensure consistency in the process and the outputs of focus group discussions at various locations, we conducted a cross-site training workshop and developed a set of working procedures and agreements on research steps to be undertaken at all sites. The results from each focus group discussion were collated into coherent categories to identify patterns and analyse their responses.

Participants in these discussions were members of communities where RUPES project activities had been implemented. Most participants were already familiar with RES principles. One limitation of this method is that local perspectives could be biased towards on-going interventions because RUPES and other stakeholders were making progress towards RES. Table 3.2 shows the number of targeted respondents from each site.

All case study analyses employed a multidimensional perspective of poverty, drawing to some extent on the Sustainable Livelihood Approach (SLA) originally developed by (Chambers and Conway 1992). SLA is a unified concept of well-being that encompasses both economic and non-economic aspects, and it has been used both for project design and for evaluation of impacts (Ashley and Hussein 2000). Assumed advantages of SLA are that it is people-centred and participatory, and that it recognizes the importance of 'assets' that the poor do not own. It is also informative about causal processes that reduce or increase poverty (Mukherjee, Hardjono, and Carriere 2002); (Grieg-Gran, Porras, and Wunder 2005). Critics have pointed out that effects of different assets are overlapping (Angelsen and Wunder 2003); (Grieg-Gran, Porras, and Wunder 2005). Despite such valid critiques, SLA can at least provide a useful checklist of possible livelihood impacts related to introduction of environmental service rewards.

Sites	Targeted respondents	Number of respondents	Percentage of households
Indonesia			
Bathin III Ulu, Bungo	Five groups in sub-villages at jungle rubber locations	90	28
Paninggahan, Singkarak	Eight groups in two Nagari or village levels	80	43
Sumberjaya	Three community groups:		
	 two community forestry groups; 	103	27
	2) one River Care group;	105	21
	one land conservation group.		
The Philippines			
Bakun	Three main clusters based on elevation:		
	1) lower (1 barangay or village);	124	39
	2) middle (4 barangays); and	124	39
	3) upper (2 barangays)		
Kalahan Ancestral	Two community groups based on elevation:		
Domain	1) high elevation – (3 barangays); and	40	27
	2) low elevation – (4 barangays)		
Nepal			
Kulekhani	Seven village development committees or VDCs	97	7
	То	tal 534	3

Table 3.2 Sample respondents representing the households of ES providers at each site

3.7. Result

3.7.1 Payment for environmental service value as fraction of upstream income

The model of PES value as a fraction of income suggests that downstream to upstream ratios of population density, income per capita, and coverage area can provide rough estimates of minimum financial transfers to ES providers. For example, if there is an ability of the downstream population to pay about 1 percent of their income in order to generate an increment from RES equivalent to 5 percent¹¹ of income in the upstream population, the ratio of downstream population density to upstream density must be at least five. In other words, the number of ES buyers must be at least five times greater than the number of ES providers.

¹¹ We select the 5 percent as the minimal threshold for an appreciable financial incentive share to income.

Spatial analyses of agroecosystems in Indonesia conducted by the World Agroforestry Centre (ICRAF) estimated the ratios of downstream to upstream population density and the ratios of downstream to upstream areas covered by agroecosystems (Table 3.3). The ICRAF team identified the ratio of downstream / upstream agroecosystem areas by their relative positions in a digital elevation model (DEM). Their analysis also found that the downstream to upstream ratio of population density in Java/Bali was 2.2 (Since urban poverty is a major problem in Indonesia, ratios of downstream income to upstream income also tend to be low. The average range of the ratio between urban and rural income in 2003 was about 1.3 for cities with moderate level of income, such as ones outside Java, to 2.0 for cities with high income level, and this proportion has been stable since 1996. Transaction costs of community-based resource management in Nepal were found to range from 14 to 26 % (Adhikari and Lovett 2006). This range of values appears reasonable and is supported by research on transaction costs of small scale carbon projects where they were found to range from 13 to 30 % of total project cost (EcoSecurities and Development 2003); (Cacho and Wise 2005).

Table 3.4). Java/Bali agroecosystems represent a typology that has potential problems related to watershed functions. The ES beneficiaries are rice-field farmers or urban citizens, while their upstream neighbours practice intensive mixed cropping. Watershed problems in these settings are mostly reduced water quality caused by heavy use of agricultural chemicals and fertilizers; and/or insufficient water quantity due to competing domestic and agricultural uses. Another important typology is found in islands outside Java and Bali, where downstream farmers cultivate tree crops or intensive mixed crops areas and forests are located upstream. The potential ES problem in such areas is forest biodiversity loss due to crop expansion. The ratio of downstream to upstream area ranges from 0.06 (rice/urban downstream and forest upstream) to 0.79 (mixed tree crop downstream and forest upstream). In other words, upstream areas are more extensive in comparison to downstream areas in almost all parts of Indonesia.

	Population Density Pd Pu ⁻¹	Area A _d A _{u⁻¹}	Factor (Population Density x Area)
Lowland: rice/urban; Upland: intensive mixed	1.6	0.36	0.58
Lowland: rice/urban Upland: forest	11	0.06	0.66
Lowland: intensive mixed; Upland: forest	6	0.26	1.56
Lowland: tree crop mixed; Upland: intensive mixed plantation	0.6	0.56	0.34
Lowland: tree crop mixed; Upland: forest	3.6	0.79	2.84

Table 3.3	Downstream/upstream ratios of population density and areas covered by agroecosystem
	combinations found in Indonesia

Source: adapted from (Hadi and Noordwijk 2005)

Since urban poverty is a major problem in Indonesia, ratios of downstream income to upstream income also tend to be low. The average range of the ratio between urban and rural income in 2003¹² was about 1.3 for cities with moderate level of income, such as ones outside Java, to 2.0 for cities with high income level, and this proportion has been stable since 1996. Transaction costs of community-based resource management in Nepal were found to range from 14 to 26 % (Adhikari and Lovett 2006). This range of values appears reasonable and is supported by research on transaction costs of small scale carbon projects where they were found to range from 13 to 30 % of total project cost (EcoSecurities and Development 2003); (Cacho and Wise 2005).

Population density ratio (downstream/upstream)	Jawa/ Bali	Sumatra	Sulawesi	Kalimantan	NTT/ NTB/ Maluku	Papua
Downstream: rice/urban; Upstream: intensive mixed crops	2.2	0.6	1.8	-	-	-
Downstream: rice/urban Upstream: forest	-	6.4	-	-	20.0	6.8
Downstream: intensive mixed; Upstream: forest	-	3.7	6.3	5.8	8.0	
Downstream: tree crop mixed ; Upstream: intensive mixed plantation	-	0.7		0.6	-	-
Downstream: tree crop mixed; Upstream: forest	-	2.5		4.6	-	-

Table 3.4	Ratio of downstream/upstream population density in agro-ecosystem combinations that occur in
	various areas of Indonesia

Source: adapted from (Hadi and Noordwijk 2005)

Using the data above, we undertook a modelling exercise to illustrate use of information on downstream-upstream population density, area, and welfare in assessing the feasibility of an ES reward scheme based on cash payments. First, we generalize the above information as defaults for Asian conditions. We then multiply each factor to make the estimated ES payment more realistic. We consider a payment 'realistic' if the value to income fraction is more than 0.05, or the payment is more than 5 percent of disposable income. Second, we show how ES payments as income fractions vary among different scenarios.

¹² Formal data from BAPPENAS – the Indonesian National Planning Agency downloaded from <u>www.tempointeractive.com</u>

Table 3.5 Multiplying factors for targeting payment of 5 percent of upstream income

Scenario	$A_d.A_u^{-1}$	Id.Iu ⁻¹	P_{d} . P_{u} -1	eta_{d} .		Т		α		TPu
Default	1	2	2		0.01		0.3		0.5	0.0140
Downstream/upstream area ratio	3.57									
Downstream/upstream income ratio		7.14								
Downstream/upstream population density ratio			7.14							
Downstream willingness and ability to pay					0.04					

Our analysis suggests that if we consider current Asian upstream-downstream situations as defaults, several conditions need to be satisfied to achieve target payment levels as follows (Table 3.5): (1) the downstream coverage area should be at least 3.6 times larger than the upstream coverage area; (2) downstream buyers should have income at least 7.1 times higher than the upstream sellers; (3) the number of downstream buyers should be 7.1 times larger than the number of upstream sellers; (4) buyers should be willing and able to pay at least 4 percent of their income as a contribution to ES provision from upstream.

Scenario	$A_d.A_u^{-1}$	ld.lu ⁻¹	Pd. Pu ⁻¹	β _d .	Т	α	TPu
Default	1	2	2	0.01	0.3	0.5	0.0140
ES providers occupied large area	0.2	2	2	0.01	0.3	0.5	0.0028
ES buyers occupied large area	4	2	2	0.01	0.3	0.5	0.0560*
Poor downstream buyers	1	0.5	2	0.01	0.3	0.5	0.0035
Rich downstream buyers	1	5	2	0.01	0.3	0.5	0.0350
Highly populated upstream area	1	2	0.75	0.01	0.3	0.5	0.0053
Highly populated downstream area	1	2	10	0.01	0.3	0.5	0.0700*
Low willingness and ability to pay of buyers	1	2	2	0.003	0.3	0.5	0.0042
High willingness and ability to pay of buyers	1	2	2	0.05	0.3	0.5	0.0700*

Table 3.6 Outcomes from different scenarios on area, population density and welfare

Note: * indicating that such scenarios have potential for downstream-upstream ES transactions

In other words, a cash payment scheme that seeks to contribute substantially to poverty alleviation will require certain conditions: targeted ES buyers occupy a relatively large area with high population

density, such as big cities, and high willingness and ability to pay relative to their income (Table 3.6). The analysis did not include the forgone income of ES providers joining a RES scheme or the transaction costs involved. Transaction costs in developing a RES scheme involve costs of stakeholder participation, negotiation processes and institution building, which usually are expensive (Perrot-Maître and Davis 2001). These costs may increase further if other aspects of implementation are included, such as monitoring and enforcement, conflict management, and making necessary changes in legal and regulatory frameworks. Inclusion of opportunity costs and transaction costs will indeed reduce the net share of RES payments that increase upstream incomes.

3.8. Local perspectives on poverty

This section examines local people's opinions on factors that contribute to poverty. Poverty factors are classified into the five types of capital used in the Sustainable Livelihoods Approach (SLA), as shown in Table 3.7.

Capital/Site	Bungo	Singkarak	Sumberjaya	Bakun	Kalahan	Kulekhani
Financial	Low income Lack of financial investment	Low income	Low income	Low income Lack of financial investment	Low income No financial planning No savings Low prices of farm products	Low income
Physical	Poor road infrastructure	Not mentioned	Poor living condition	Poor living condition Poor access to road	Lack of farm irrigation and farm inputs (fertilizer, good quality seed) Small number of livestock Poor access to road	Poor living condition Poor road infrastructure No access to market
Human	Lack of knowledge Laziness Lack of future planning Lack of creativity Poor health services	Low education level	Low education level Poor nutrition status No access to job market Poor access to children education Poor health services	Low education level Laziness Unmotivated and bad working attitude	Low education level Laziness	Low education level No access to job market Poor health services Insecure food supply Large family size

Table 3.7 Local perspectives on factors contributing to poverty

Capital/Site	Bungo	Singkarak	Sumberjaya	Bakun	Kalahan	Kulekhani
Natural	Small land size Disturbance of pests and disease to rubber plantation	Not mentioned	No access to good quality of land	Small land size	Small land size	Small land size
Social	Not mentioned	Insecure land ownership	Low social participation	Not mentioned	Not mentioned	Not mentioned

While results show substantial variation among communities at different sites, some general similarities exist. In the case of human capital, for example, lack of knowledge and access to higher education are the most important aspects that people at sites in all types of landscapes perceived as poverty related. Lack of human capital mainly limits opportunities for better jobs. Site-level discussions revealed that access to health services is also an important problem at most study sites, and especially in Kulekhani, Sumberjaya, and Bungo. With the exceptions of Singkarak and Sumberjaya, access to education is limited to elementary level, and drop-out levels are high. The condition is worse in Kulekhani where surveys indicate not more than 50% adult literacy rates.

Compared to other sites, perceived need for physical/financial capital is the highest in Kalahan, where all land is either remote core forest or conservation forest. Communities in Kalahan use poorly maintained roads that are often inaccessible during the rainy season. The nearest market for upstream communities in Kalahan is about 11 to 24 km, depending on road condition, whereas distance to market at other sites varies from 1 to 5 km.

Although people at case study sites in all types of landscapes have low income¹³, they rated financial capital as being only moderately associated with poverty. Discussions revealed that people have access to credit from various sources, which can include both formal sources (bank credit, local cooperatives, microcredit) and informal sources (relatives, friends, middle-men). Trends toward increasing levels of consumptive credit with high interest rates are associated with changing lifestyles in rural areas that include increased levels of consumption.

These findings capture fairly well existing poverty conditions at each site, and also disclose major livelihood concerns of communities including social aspects. At all sites except Sumberjaya, small size of landholdings (natural/financial capital) was seen as an attribute of poverty, whereas social capital was not mentioned. In the case of Sumberjaya, communities have a higher social diversity that includes three major ethnic groups: Semendo (native Lampung), Javanese (from Central and East Java) and Sundanese (from West Java). Sumberjaya was a target area for migration from Java and widespread evictions were experienced in the past, which has resulted in high levels of legally insecure land tenure. This also happened in Kalahan in the past, where the indigenous people, the Ikalahan, struggled for the legal control of their ancestral domain claims. Interestingly, no site other than Bungo mentioned lack of other types of natural capital, and in Bungo this was in connection to investments for controlling pest and diseases in the field.

¹³ Secondary data from 2000-2005 show that income per capita in these areas is less than US\$2 per day (Philippines National Statistics Office, 2000; Bakun Municipal Baseline Survey 2005; Bungo District website www.bungokab.go.id; The Nepali Makawanpur DDC 2003; Sumberjaya in Numbers 2003; Tanah Datar in Numbers 2002).

3.9. Perceived constraints on rewards for environmental services

Locally perceived constraints on implementing RES schemes are summarized according to the four stages of RES development (Table 3.8):

Stages/Site	Bungo	Singkarak	Sumberjaya	Bakun	Kalahan	Kulekhani
Scoping	Not mentioned	Limited land size to provide ES	Not mentioned	Lack of information about types of land management practices	Not mentioned	Not mentioned
Stakeholder analysis	Difficult to identify (international) buyers	Not mentioned	Weak local institutions	Not mentioned	Individual rights/ local equity Ensuring transparency of decision	Not mentioned
Negotiation	Lengthy and cumbersome	Lengthy and cumbersome Unbalanced power of negotiation, low capability of sellers to	Conflict existing with potential buyers Time consuming Limited funding from	Unsure that rewards will flow back to the community	Asymmetric information available between sellers and buyers Unclear negotiation	Potential risk that the poor's concerns neglected Lengthy and cumbersome
Monitoring and implementation	Difficult to monitor ES	Not mentioned	Not mentioned	Not mentioned	rules Payment not sustainable	Not mentioned

Table 3.8	Local perspective of constraints at each RES development stage
-----------	--

- (a) Scoping by identifying valuable ES and measures to increase them. A constraint expressed in Bakun was lack of information about types of land management practices to maintain watershed functions. In Singkarak, people mentioned limited land ownership that might limit ability to contribute to ES provision.
- (b) Stakeholder analysis of RES key actors. Bungo communities had difficulty in identifying buyers, and even the notion of global buyers for biodiversity seemed very abstract for them. For Kalahan and Sumberjaya, internal constraints among community members were mostly related to needs for strengthening their local institutions before dealing with buyers, and for improving balance with regard to local equity (such as rights for being consulted and making collective decision) and transparency of information (such as contract contents, type of rewards gained).
- (c) *Negotiation between ES sellers and buyers.* People at sites in all types of landscapes easily recognized this stage and identified it as a serious constraint. They are also concerned about the cumbersome nature of negotiation processes (due to power imbalance between the sellers and

buyers, or even between sellers and government or intermediaries: "rewards never flow back to community"). The long gap between project planning and its realization is also problematic. A further concern is that buyers might not have enough funds for equitable RES.

(d) Implementation and monitoring of contractual agreements. At this stage, people focused on the difficulties in monitoring ES. Bungo communities mentioned concern about procedures for monitoring biodiversity. They are worried about contractual obligations resulting from the negotiation stage and how well local people will adhere to agreed practices. The sustainability of RES implementation was one of the concerns of people in Kalahan.

3.10. People's preferences for rewards

In order to facilitate comparison with findings in Section 2.2 on factors contributing to poverty, we analysed preferred forms of rewards identified by communities by classifying them under the five types of SLA capital (Table 3.9).

Capital/Site	Bungo	Singkarak	Sumberjaya	Bakun	Kalahan	Kulekhani
Financial	Not mentioned	Not mentioned	Cash	Not mentioned	Financial assistance	Not mentioned
Non direct financial	Cooperative for credit access	Reduction in electricity bill	Access to soft loans Forming of a farmer cooperative	Reduction in electricity bill	Access to soft loan	Reduction in electricity bill
Physical	Micro- hydropower Supply of rubber seedlings Road infrastructure Integrated pest management tools	Farming tools Road infrastructure	Road infrastructure	Road infrastructure	Road infrastructure Access to market	Road infrastructure Access to market
Human	Training and cross-site visit	Trainings for alternative small business	Agricultural extension Information on agricultural technology Access to labour market	Health services Access to labour market Educational services Trainings for alternative small business	Public services	Trainings for alternative small business, such as ecotourism management and non-timber forest product
Natural	Not mentioned	Not mentioned	Not mentioned	Not mentioned	Not mentioned	Not mentioned

Table 3.9 Expected environmental service rewards by local community

Capital/Site	Bungo	Singkarak	Sumberjaya	Bakun	Kalahan	Kulekhani
Social	Recognition as environmental champion	Recognition as environmental champion	Community forest permit	Security of land tenure	Trust from government (to maintain good environment)	Recognition as environmental champion

Two communities, in Sumberjaya and Kalahan, clearly requested reward money. Communities in all case study sites demanded various forms of indirect cash assistance (such as access to productive credit and reduction in electricity bills), productive physical inputs or assets (such as seedlings, farming tools, roads, access to market), and improvements in human capital (such as health and education services, training for alternative livelihoods and small business). People in Sumberjaya and Bakun demanded social capital in the form of community forestry permits and secure land tenure. These preferences might have been driven by their history of violence due to insecure land tenure. People in all other sites (Singkarak, Bungo, Kulekhani and Kalahan) solicited recognition of and trust in their environmentally-benign land management activities.

3.11. Discussion and Conclusion

Increased global commitments to poverty alleviation and conservation¹⁴ are inducing scientists and policy makers to focus on balancing trade-offs between poverty and conservation. This paper combined theory and case study evidence of RES in an attempt to analyse the contribution of actual cash for individual ES providers to poverty alleviation, and to observe other non-financial benefits gained by communities engaging in such schemes.

Our model of the income share of RES payment value demonstrates that RES can only have a significant effect on rural income in upstream areas that provide ES if the scheme (1) involves upstream providers who have low population density and /or a small area relative to the beneficiaries and downstream beneficiaries who have relatively higher income than the upstream providers; (2) provides highly critical and non-substitutable environmental services that are substantial and worth paying; (3) is efficient and has low opportunity and transaction costs, but high willingness and ability to pay of downstream beneficiaries. Analysis of income and spatial data on agroecosystems in Indonesia indicates that this condition may be difficult to achieve given the population and income structures of downstream and upstream areas in Asia. Although the Asian data shows upstream income levels tend to be lower than those in downstream/urban areas (IFAD 2002), the ratio between urban and rural income is still quite low (less than 2.0). Indeed, in East Africa where the highlands provide more profitable agricultural products, we noted that upstream income can even be somewhat higher than downstream/urban income (Brent Swallow pers. comm). Despite current limitations on data, we recommend this simple model as a useful tool for initial diagnosis to determine the feasibility of implementing a RES/PES scheme. Accurate diagnosis during very early stages can help avoid useless investment and over expectations about the role of RES in alleviating poverty.

The RES initiatives in Asia analyzed in this study were quite heterogeneous in their types of poverty, landscape characteristics and environmental services provided. They also differed in their socio-

¹⁴ Examples of global commitments are the general acceptance of the Millennium Development Goals and Millennium Ecosystem Assessment and associated international agreements, such as Convention on Biological Diversity.

cultural backgrounds, and in their modes for involvement of local communities. This reinforces the view that each site needs a localized design for pro-poor RES that takes into account their specific local perspectives, as well as the dominant types of landscapes and the particular environmental services that are most important within the local context.

Assessment of people's perspectives on factors contributing to their poverty in the context of developing a RES payment approach highlights many interesting insights. Results can help portray social, economic and institutional dimensions of current situations that need to be recognized in designing pro-poor RES approaches that are suitable for local conditions. One particularly important aspect of pro-poor RES design is to identify rewards that match with people's needs and expectations. From our analysis, we conclude that rewards in the forms of human capital, social capital and physical capital – or what are often referred to as non-financial incentives – are very often the most preferred and possible types of rewards. This supports our second proposition on how non-financial incentives can make important marginal contributions to local livelihoods, which was especially clear in the case of conditional land tenure in Sumberjaya. Moreover, literature on collective action in natural resource management indicates that social capital of community members influences the magnitude of transaction costs. Higher levels of social cohesion and trust within the community and its external linkages are associated with lower transaction costs. This suggests that investments that provide non-financial benefits to communities, such as strengthening social capital, can help reduce overall costs of RES implementation.

Among the various stages of RES development, constraints faced by communities at the stages of 'stakeholder analysis' and especially 'negotiation' seem to be the most important initial hurdles for communities in all types of landscapes. Although not all communities at RUPES action sites have reached the 'implementation and monitoring' stage, communities at sites dominated by remote core forest and conservation forest seem to be particularly concerned about monitoring of services like biodiversity and carbon sequestration. Overall, it appears that the criteria 'voluntary' and 'conditional' for establishing rewards for ES are the most important issue for local communities. Under our theoretical framework, 'voluntary' refers to involvement based on free choice by each community rather than their being the object of regulation. This relates to all levels of decision making – internally within communities, and externally in their relationships with ES intermediaries and buyers. Furthermore, a conditional RES must ensure transparency regarding conditions when rewards can be granted or not. In designing a RES, solving problems at local levels related to voluntary participation and conditionality can help make the whole process more effective. Beyond that, the roles of intermediaries and buyers are also very important in ensuring that the RES is realistic and pro-poor.

We limited our study to action research sites that were selected from a larger set of candidates on the basis of expectations that all essential requirements for RES could be met. Thus, these sites may not necessarily represent the broader conditions of all upstream areas of Asia. However, this study's results can contribute to on-going debates related to the interface of fairness and efficiency in providing rewards for environmental services in Asia.

Reconciling multiple ecological knowledge for rewarding watershed services in the uplands of Indonesia

Environmental management in the uplands affects water flows. Environmental policies to secure watershed services for downstream stakeholders have traditionally been based on command and control approaches. In the past decade, participatory approaches, economic incentives and negotiation schemes involving many stakeholders have enriched such policies, with variable degrees of success. Although watershed functions are generally negatively influenced by financially profitable land use practices, the general argument for economic incentives and rewards to modify the decisions of land users is not sufficiently strong to lead to effective downstream-upstream reward schemes. Payments for quantifiable watershed services, use rights conditional on the maintenance of environmental quality, and respect for the identity and sovereignty of upland people all have a role in watershed management, but their interaction is poorly understood. We analyzed four case studies in Indonesia of emerging schemes to reward land managers for the watershed services that they actually provide. Our hypothesis is that reducing discrepancies and improving synergies of ecological knowledge of local people, that of public opinion and policy makers, and that of hydrologists and modellers in PES increases effectiveness of a PES scheme. Early diagnoses of differences and synergies among these knowledge systems will clarify expectations from all relevant actors, avoid unrealistic targets for quality of watershed services, help define conditionality of RWS and offer appropriate monitoring procedures. Experience with strategic use of information and vested interests of intermediaries and donors imply that credibility, salience and legitimacy of knowledge for any RWS need to be secured before it can be used in actual negotiations. The case studies showed considerable discrepancies between the three main knowledge systems on quantitative aspects of water flows in relation to forest and tree cover, but showed agreement on factors affecting the quality of surface water and slope stability.

This chapter is adapted from Leimona, B., Lusiana, B., Van Noordwijk, M., Ekadinata, A., Mulyoutami, E. 2011. Reconciling multiple ecological knowledge for rewarding watershed services in the uplands of Indonesia. World Agroforestry Centre.

4.1. Introduction

Degradation of watersheds reduces human well-being by affecting the supply and quality of fresh water and increasing the frequency of water-caused disasters. Increased intensity of land use in uplands, however, also provides livelihood options for a growing population. The trade-off between economic demands and watershed conservation is a chronic problem in maintaining healthy watersheds (Barbier and Burgess 1997; MA 2005), with the risk of overshoot of the carrying capacity of watersheds and a downward spiral of land degradation.

Managing this trade-off and shifting the decisions of land managers towards conservation are expected to be supported by policy instruments, such as public investment and market based instruments (Tomich, Thomas, and Van Noordwijk 2004; Asquith and Wunder 2009; Smith et al. 2006). Public investment in restoration efforts seems unavoidable, and as prevention is better than cure, a direct public role in preventing degradation is logical. Market-based instruments for watershed services to internalize the negative externalities of watershed problems are expressed in monetary units and speak the same language as the direct economic benefits of land use.

Inspired by the way Costa Rica changed its forest subsidy scheme into a "Payment to Ecosystem Services" (PES) in the 1990's (Chomitz, Brenes, and Constantino 1999), the last decade has seen wider experimentation with payments to markets for watershed services as policy and institutional options in managing watersheds. Costa Rica made substantial progress in (involuntarily) charging the captive audience of water users, and more limited progress in charging beneficiaries of the biodiversity and carbon sequestration users as the basis of their payments (Pagiola 2008). Strong path dependency in the way payments to service providers originated in previous forest subsidy schemes; however, imply considerable room for improvement in the efficiency with which the schemes generate environmental services (Ferraro and Simpson 2002; Ferraro 2004). Lessons from other public incentive schemes (Jack, Kousky, and Sims 2008) suggest how the environmental, socioeconomic, political, and dynamic context of a PES policy is likely to interact with policy design to produce policy outcomes, including environmental effectiveness, cost-effectiveness, and poverty alleviation.

While the initial success and visibility of the Costa Rica program has encouraged experimentation elsewhere, including in Asia and Africa (FAO 2007; Smith et al. 2006; Van Noordwijk and Leimona 2010; Swallow et al. 2010), a more critical literature is now emerging that suggests approaches supporting collective action at the local community level and address issues of fairness for all involved actors are now seen as essential to achieve success. This shift suggests a need to blend different perspectives and knowledge of various relevant actors during the planning and implementation of any PES schemes in enhancing watershed services.

However, key actors in setting watershed policy often develop plans based on perceptions rather than scientific realities and traditional ecological knowledge. The watershed rehabilitation efforts, including the ones under an rewards for environmental service (RWS)¹⁵ scheme, mostly neglect farmers' local practices {Joshi, 2004 #42} and concentrate on large-scale tree planting as a "one-size-fits-all" solution. The trend from the late 1980's onward shows that participation, inclusion of a social dimension, dialogue, and the concept of "farmer first" have become the central tenets of

¹⁵ In the rest of the text, rather than "payment", we will use the broader term "reward for watershed services" (RWS), for any policy instruments that enable land managers (in this case, communities that are managing their lands in the upper part of a watershed) to receive benefits from downstream beneficiaries for the services provided by a well-managed watershed.

environmental management, acknowledging the importance of local ecological knowledge¹⁶ (Chapman 2002; Schalenbourg 2004). Therefore, in designing and implementing an RWS scheme, it is important to obtain and understand the knowledge and perceptions of different stakeholders on the hydrological issues and watershed management in a particular area (Pelz and Gannon 1979; Rhoads et al. 1999).

This paper reviews and synthesizes the multiple ecological knowledge systems in hydrological scoping study for rewarding watershed services schemes in Indonesia. Although the recognition of multiple knowledge system has been common in watershed management (Olsson and Folke 2001; Olsson, Folke, and Berkes 2004; Rhoads et al. 1999), analysis of such knowledge for negotiated rewards for environmental services has not yet become common practice and described in literature. Our hypothesis is that reducing discrepancies and improving synergies of ecological knowledge of all actors in PES increases efficiency and fairness in negotiating a PES scheme. Section 2 clarifies the research methodology of assessing multiple knowledge systems. Section 3 describes four case of the knowledge scoping in Indonesia: Singkarak –West Sumatra, Sumberjava – Lampung, Kapuas Hulu – West Kalimantan and Talau -East Nusa Tenggara. These watersheds are the target for testing and implementing RWS schemes located in different landscape and climatic zones across Indonesia. In Section 4, we present our findings based on the knowledge of the local stakeholders and public/policy makers and the ecological knowledge of the hydrologists, and a review of the rewards for watershed services in Indonesia. Finally, the last two sections discuss the interaction of the three knowledge systems and analyze the uptake on the watershed services scoping study results by the ES intermediaries in designing and implementing the RWS, and present our conclusion.

4.2. Theoretical framework

Stakeholder negotiation is a key stage in establishing a conservation agreement among RWS stakeholders that can lead to an established RWS scheme. It requires optimal and symmetric information among the providers, beneficiaries, and intermediaries of the RWS schemes as a minimal necessity to guarantee a relatively conflict-free agreement and to avoid a tedious process of negotiation (Ferraro 2008; Van Noordwijk, Tomich, and Verbist 2002). During the negotiation process, the flows of knowledge can be upwards from land managers as ES providers and intermediaries to downstream stakeholders as ES beneficiaries, as well as downwards from downstream stakeholders to upstream communities, and the interaction can potentially enrich both (as knowledge is a non-consumable good, not reduced by its use).

Van Noordwijk et al. (2001) proposed the concept of a "negotiation support system" (NSS) in integrated watershed management that provided a solution that "optimizes the way in which multiple objectives could be achieved, and then would make decisions to be imposed on the various actors and stakeholders". The integrated natural resource tools used with the NSS concept were to respond to the fact that any multi-stakeholder process will engage a large number of individual decisions coming from different perspectives and accessing different sources of knowledge and information. Further, these individuals communicate through different technical means to organize exploitation, and with different objectives, constraints, priorities, and strategies (Van Noordwijk, Tomich, and Verbist 2002; Dixit and Olson 2000; Olsson, Folke, and Berkes 2004).

¹⁶ We define ecological knowledge as experience acquired of direct human contact with the environment

The generic term *watershed function* means different things to different stakeholders in different situations and it may be constrained by gaps in understanding of the watershed functions and service provisions. The watershed functions are derived from human-induced landscape through land-cover types and spatial patterns driven by mostly external policy and planning of watershed management (Figure 4.1). The combination of upstream dynamic of land use change and external drivers will provide both positive and negative consequences for downstream community. To close the feedback loop (Figure 4.1), external stakeholders, such as policy makers and downstream users utilize decisive (i.e. regulations), incentive (i.e. payment for environmental services) and facilitating (i.e. moral persuasion) environmental policy tools to modify upstream land use practices in producing positive externalities. Ideally, such policy tools will allow positive impacts in managing negative environmental externalities in countries with strong institutions and good governance, the reality in many developing countries is otherwise (Van Noordwijk, Tomich, and Verbist 2001; Tomich, Thomas, and Van Noordwijk 2004). Therefore, at least four aspects have to be considered in enhancing the likelihood of negotiated policy tools, including RWS schemes: (1) shared perceptions of way identifiable watershed functions are influenced by upland land use and affect downstream interests; (2) existence of trade-offs between the local utility of upland land-use decisions and these identifiable watershed functions; (3) presence of community scale institutions that effectively facilitate collective land-use decisions and that can secure compliance with agreements; (4) presence of trust among all relevant actors as a basic condition for negotiation and compliance by all partners to agreements (Van Noordwijk 2005{; Jeanes et al. 2006).

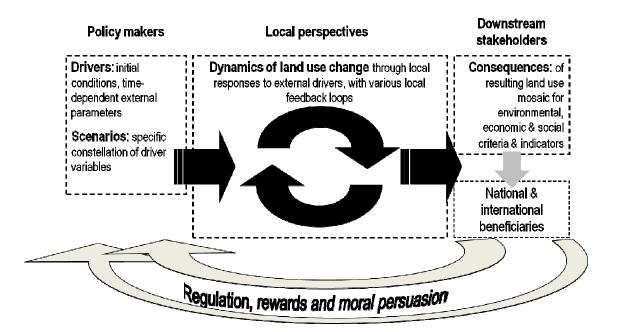


Figure 4.1 Feedback loop influencing real drivers of behavioural and land practice changes (adapted from Jeanes et al. (2006))

In practice, efforts to link scientific and empirical knowledge and action on the ground are a complicated and difficult endeavour. Analysis of *boundaries* in a knowledge-action system or

boundary work is defined as "the process through which the research community organizes its relations with the worlds of action and policy making" (Cash et al. 2002; Clark et al. 2010). The exploration on the interaction of the three knowledge systems needs to appreciate the knowledge and its explanatory systems in its local context and against its empirical basis, before it can be compared with generic, de-contextualized science. The boundary work studies in developing countries indicated that articulation of users' demand for technical information is one of the essential contributions of boundary work and the extreme politicization of formal knowledge is not uncommon in rural development situations (Clark et al., 2010).

Clark et al. (2011) recently explored how the knowledge generated by A) a single discipline or B) by multiple disciplines and knowledge systems can be used for 1) general enlightenment, 2) decision support for key stakeholders and 3) negotiations among multiple stakeholders who tend to have and selectively use multiple knowledge claims. Conflicts over the use of uplands in active forest margins and efforts to turn round a current lose-lose situation for local and external situations have been the archetypical case where negotiation support needs to balance multi-stakeholder process of trust building as well as knowledge requirements (van Noordwijk et al., 2001).

4.3. Materials and Methods

This study employed a combined qualitative and quantitative research methodology, encompassing both primary and secondary analysis of empirical evidences from Indonesian cases (Table 4.1). The four case studies were based on hydrological assessment gathering information and synthesizing the three knowledge systems: local, public/policy maker and modeler/hydrologist ecological knowledge (Jeanes et al. 2006).

The local's and public/policy maker's knowledge acquisition method was modified from the knowledge based system approach (Dixon et al. 2001). It was started with stakeholder analysis to comprehend the actors in watershed management and their roles by conducting stakeholder identification. The next step was knowledge articulation through capturing the perceptions of the stakeholders who were local stakeholders and policy makers on hydrological functions, water movement and the consequences of land use options on the landscape. Local people are the actual land managers who work and interact with the watershed landscape on a day-to-day basis. Policy makers at the regency and provincial level are people who have been given a mandate to control and manage the watershed areas assuming that the policies they create will have a strong influence on the future condition of a watershed.

The hydrological modelling uses the existing data available in the public domain and refers to the generic characteristics of the hydrological modelling, ensuring the ability of the approach to be repeatable across sites within different climatic zones. Based on this premise, the following are the activities of hydrological modelling (Jeanes et al. 2006):

- 1. Gathering and reviewing existing relevant information on climatic and hydrological data of the watershed, including rainfall, river flow data and land cover maps;
- 2. Analyzing land cover/land use change and its consequences to water balance, including the river flow of the watershed;
- 3. Modeling the water balance of the watershed, including scenario analysis of plausible land cover changes and their likely impacts on watershed functions.

 Table 4.1
 Research components of local, public/policy makers, and hydrologist ecological knowledge

Local ecological knowledge				
Goal	Local-specific analysis of problem, its cause and effect.			
Source of information	Key informants, village members			
Documents needed	Base map as a foundation for participatory mapping			
Questions asked and topics explored	Where are hot-spots within watershed causing degradation?			
	What are existing patterns of land use in such watershed?			
	Who contribute to the current land use pattern?			
	Why do these land-use patterns developed?			
	What are the examples of areas that decrease or buffer degradation of watershed?			
	Do good practices in solving such watershed problems exist? What are those practices?			
Public or Policy Maker Ecolog	ical Knowledge			
Goal	Analysis of perceptions about problems of environment and water resource at watershed level, and their root causes and effects.			
Source of information	Government officers, community leaders, general public including downstream stakeholders			
Documents needed	Base and thematic maps			
	Reports on environmental and watershed profiles			
Questions asked and topics explored	What and where do watershed problems occur? Who caused the watershed problems and what are the reasons?			
	What are past and current pattern of: (1) land use, (2) forest cover, (3) river flow, (3) water quality and use, (4) lake, (5) river?			
	Are any developmental projects planned within the watershed? Will these projects cause environmental degradation?			
Modeller or hydrologist ecolog	jical knowledge			
Goal	Plausible land use change scenarios with analysis of drivers and impacts to watershed of such scenarios			
Source of information	Land use modeller and hydrologist			
Documents needed	<i>Spatial data</i> : topographic, landform, geology, soil, natural vegetation, land use time series and administrative maps. <i>Climatic</i> data: daily rainfall			
	Hydrological data: daily water level of water body			
Questions asked and topics explored	What changes occurred in watershed? What are the drivers of such land use changes?			
	How do land use change influence water balance and use within the watershed?			
	What are main indicators in influencing water quantity and water quality of the watershed?			
	What are impacts of land cover on water balance and river flow of the watershed?			

The hydrological modelling recognizes multiple scales (Ranieri et al. 2004; De Groot et al. 2010) ranging from the plot level, where infiltration is influenced by the condition of the topsoil, via the stream level that generally involves multiple farms, to the river level that is influenced by domestic water use and waste management as well as land use, and finally to the catchment level that may include industrial and (semi) urban use as well. To model the influence of current and future land use change to a watershed's hydrological function, we applied the GenRiver 2.0 computer software modelling (van Noordwijk 2002; van Noordwijk et al 2010) with the minimum 20 year-time-series climatic and hydrological data. GenRiver is a simple water balance model that simulates river flow. It was developed for data-scarce situations and is based on empirical equations. The model can be used to explore the basic changes in river flow characteristics across spatial scales, from the patch level, through the sub-catchment to the catchment level. Appendix 1 shows the equations for measuring watershed indicators used in the hydrological models.

To analyze the landscape configuration and land use dynamics of a watershed, we acquired spatial data from satellite imagery for land cover mapping, a digital elevation model for watershed characterization, and from thematic maps for the analysis of the landscape configuration. The next step was to conduct terrain processing for watershed delineation and analysis of land use/cover changes and their trajectories.

Complete studies at each site have been coordinated by the World Agroforestry Centre (ICRAF) in Aceh (Khasanah et al. 2010), Singkarak (Farida et al. 2005), Kapuas Hulu (Lusiana et al. 2008) and Talau (Lusiana et al., 2008). For the Sumberjaya case, studies of the three knowledge systems were conducted separately, that is hydrological ecological knowledge (Verbist et al. 2005), and local and public ecological knowledge (Agus, Gintings, and Van Noordwijk 2002; Chapman 2002; Schalenbourg 2004).

In addition, we organized a series of interviews with key stakeholders, mostly the project managers, who were involved in the implementation of RWS schemes. The interviews aimed to gain some information on: the progress of the RWS schemes, the types of scenarios that had resulted from the scoping study applied to establish conservation contracts between ES providers and buyers, and information on the strengths and weaknesses of the application of multiple knowledge in designing and planning an RWS scheme. Three of the sites were coordinated by the World Wildlife Fund (WWF) Indonesia in collaboration with the consortium of "Equitable Payment for Watershed Services" of CARE International, and the International Institute for Environment and Development (IIED) (Kapuas Hulu –West Kalimantan and Talau –East Nusa Tenggara). The other two sites (Singkarak – West Sumatra and Sumberjaya – Lampung) were action research sites of the Rewarding Upland Poor for Environmental Services (RUPES Phase 2) project coordinated by ICRAF in collaboration with local NGOs and government.

4.4. Case studies from watersheds in Indonesia: setting the scene

Figure 4.2 shows the location of the four case studies on scoping study in Indonesia: Singkarak –West Sumatra, Sumberjaya – Lampung, Kapuas Hulu –West Kalimantan and Talau –East Nusa Tenggara. The sites represent substantially different human and landscape characteristics across Indonesia. Kapuas Hulu is dominated by a tropical forest landscape with very low human density, while the remaining sites have medium to high population density and are dominated by agricultural landscapes ranging through complex tree crops and horticulture to paddy field. Being in the driest part of

Indonesia, grassland for forage is the most common land cover in Talau. The main characteristics of the sites are summarized in Table 4.2.



Figure 4.2 Location of watershed scoping study sites in Indonesia

	Singkarak	Sumberjaya	Kapuas Hulu	Talau
Province	West Sumatra	Lampung	West Kalimantan	East Nusa Tenggara
Regency and Population density (person.km ⁻²)	<u>Upper</u> : Solok (62) <u>Down</u> : Tanah Datar (245)	West Lampung (150)	Kapuas Hulu (7)	Belu (145)
Catchment area (hectares)	10,780	54,190	980,000	72,000
Main land use/cover	Agriculture	Complex mixed tree crop	Forest	Grassland
% Forest coverc (year)	16 (2002)	15 (2002)	90 (2004)	6 (2004)
Climatic condition/ No. of wet months	Humid tropics/ 5	Humid tropics/ 7	Humid tropics/ 10–12	Dry/ 4
Total annual rainfall mm year ⁻¹	2760	2500	4100	1605

Table 4.2 Main characteristics of study sites

^a Based on population density of regency in 2004 (BPS, 2005). The average population density for Indonesia in 2004 was 121.7. ^b Forest cover refers to the time when the study was conducted; the year is that of the Landsat-TM acquisition that became the basis for the "current" land cover map.

4.4.1 Singkarak – West Sumatra

Singkarak Basin is a watershed forming part of Bukit Barisan consisting primarily of volcanoes with Lake Singkarak situated in the middle of the basin with. A hydroelectric project located in the downstream section of the watershed has diverted most of the lake outflow from its natural outlet (the Ombilin River) to the Anai River that flows westward into the Indian Ocean near Padang. The

Minangkabau is the dominant ethnic group in Singkarak with a matrilineal culture governing and enforcing its ethnic norms and conventions. Dryland agriculture and fisheries provide the main income sources for the majority of people around Singkarak Lake, while 10% of the people still practice swidden agriculture or shifting cultivation.

4.4.2 Sumberjaya – Lampung

Sumberjaya watershed as the main contributor of the Way Besai River is located around the Bukit Rigis covering the West Lampung district. Downstream of the Way Besai River, a HEP company produces about 480–2042 MWh of electricity daily that is distributed to three provinces in Sumatra. Multi ethnicity characterizes the Sumberjaya communities consisting Semendo ethnic group and migrants from Java (Sundanese and Javanese). The Semendo people mostly practice slash and burn agriculture, while the migrants practice permanent coffee-based plantations on the hilly slopes and paddy field along riparian strips. In general, there are two types of Robusta coffee garden in Sumberjaya: monoculture and a multi-strata system. The multi-strata system refers to agroforestry coffee systems that have been practiced since the late 1980s, where farmers plant various timber and fruit trees in their coffee gardens.

4.4.3 Kapuas Hulu – West Kalimantan

Kapuas Hulu Basin located in the northern part of West Kalimatan is the source of most of Kalimantan's rivers flowing to Central Kalimantan province and Sarawak. Malaysia. In the upstream part of Kapuas Hulu lies the Betung Karihun National Park, a hotspot biodiversity area and one of the last frontiers of natural habitat in Kalimantan (Curran, 2004). Forest is the dominant land cover in Kapuas Hulu covering 90% of the total watershed. The Kapuas Hulu Basin is the home of several indigenous Dayak tribes: Iban, Kantu', Tamanbaloh, Kayan, Bukat, and Punan. The Iban and Kantu' people are mostly farmers with the egalitarian characteristics of being more open and democratic. The Tamanbaloh and Kaya people are also farmers with a more complex leadership structure. The Bukat and Punan people are forest gatherers and hunters who live in small groups; their leadership structure is based on seniority and skill. Farmers cultivated their horticulture lands more intensively in Sibau catchment, while in Kapuas, the main livelihoods of the local stakeholders were gathering forest products and extensive local agroforestry practices (*tembawang*).

4.4.4 Talau – East Nusa Tenggara

The Talau watershed is a cross-country watershed encompassing Indonesia and Timor Leste. Rivers from the Talau watershed drain to the Ombai Strait in Timor Leste. Water springs are the main source of water for people in the area. Two important sub-catchments in Talau are Lahurus and Motabuik, representing respectively, 2 and15% of the total watershed area. The Lahurus sub-catchment provides water to the domestic users and the Public Water Service of Atambua (PDAM Atambua). The Motabuik sub-catchment is the upper most in the upper catchment for which data on river flow are available. Grassland is the most dominant land cover in this area (66%) and forest constitutes only 1% of the area.

The dominant ethnic groups in the Belu Regency are the Tetun (Belu), Dawan (Attoin Metto), Bunak (Marae) and Kemak with strong cultural traditions still influencing their daily life. Customary law exists and influences their management and use of natural resources. The Belu ethnic group recognizes three strata of law: (i) *Kneter/Neter* - way of life, (ii) *Ktaek/Taek* – norms, and (iii) Ukun

badu –the taboos and restrictions. The last stratum sets the rules for natural resource management stating that natural resources (soil, water, big rocks, big trees, mountain, etc) are considered sacred and have owners. Sacred lands are usually owned communally and are governed by all ethnic group members.

4.5. Results

This section describes the findings from four case studies on the ecological knowledge of each actor: local communities as ES providers, public-policy makers as ES beneficiaries and regulators, and ecological modelers as neutral actors providing scientific facts. We also present the implementation of current RWS schemes at each site. This information is to analyze how the scoping study applying the multiple ecological knowledge influences the PES practices.

4.5.1 Singkarak – West Sumatra

Local and public-policy makers' viewpoints

In Singkarak, communities observed that the overall water availability is rather good in the Paninggahan area (one of the upstream *nagari*) and water becomes slightly scarce only in the dry season. They also observed that the problem of flooding around the lake has increased since the construction of the hydroelectric dam by HEP at the exit point. Floods enter the paddy fields around the lake. People surrounding the lake also have water quality problems caused by domestic pollution in addition to over consumption that can decrease their fishing harvest from the lake. They perceived that the hydroelectric power (HEP) company was not able to provide as much electricity as was expected because of high fluctuations in the level of the lake.

The type of tree (pine versus broadleaf) is perceived to have an effect on the amount of evapotranspiration from their foliage with a subsequent influence on the total availability of water in the soil and water flowing downstream. The local people claim that soils have "dried up" after pines were planted in previously forested areas. In recent years, pine has been used extensively in reforestation programs in the area. As a solution to the negative influence of pines tree on water availability, local stakeholders mentioned mahogany and teak as examples of species that do not need much water.

In 2003, under the leadership of their elected local leader i.e. *wali nagari*, villagers developed a village regulation on river protection. The purpose of this regulation was to protect the existence of a native fish species (*ikan bilih*) by allowing fish of a certain size to be harvested. The district government bought these fish and released them into the lake. Local communities were only allowed to catch the fish in the lake.

The government officials also mentioned season, land coverage, soil type, and tree type as factors influencing water availability. Reforestation is seen as increasing land coverage that can decrease evaporation. An informal government group also agreed that trees help to hold water in the ground, reducing runoff and soil erosion. Government officials said that forest clearing to the south of Singkarak Lake is causing most problems with flooding mainly because there is less forest area that can hold water and reduce flooding. Farmers have a similar opinion about the factors influencing

flooding and the subsequent effect mainly on rice crops and also damaging fields and irrigation channels.

Hydrological modelling findings

The water balance model suggests that the overall shortfall of water for electricity generation is a problem of timing or lack of effective storage capacity; the storage capacity of the lake at the peak of the rainy season is insufficient to retain the water, so it is allowed to overflow into the Ombilin River. The main issue is whether the upstream watershed could retain enough water to provide stable flows during the dry season for around 2–3 months. Figure 4.3 shows the modelling results¹⁷ of different land use scenarios of the watershed: (1) all degraded lands are converted to natural forest; (2) business as usual: current mixed land use; (3) all lands are severely degraded. The hydrological modelling revealed that the presumed positive relationship between reforestation efforts and water availability for HEP was not likely to exist. Climatic variation influences the performance of the hydroelectric power company more than the land use changes in the basin.

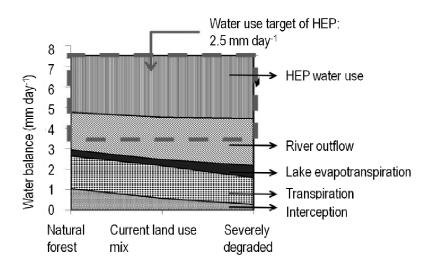


Figure 4.3 Water balance of Singkarak basin with different land use scenarios (Farida et al. 2005)

In addition to that, decreasing water quality will trigger eutrophication in the lake. Although this condition will not affect the overall debit of the lake, it will in the end reduce the efficiency of HEP to produce hydroelectricity. Therefore, maintaining water quality in the lake is important for all stakeholders. Priority actions would have to focus on the rivers and streams that currently carry the highest sediment, nutrient, and organic pollutant loads, most noticeably the Sumani River that drains the largest area of intensive horticulture and passes by a medium-sized town. Pollution control at the point source level will have to complement efforts based on land cover.

¹⁷ This paper will only show important and relevant results of the hydrological study. Complete results can be obtained from working papers of Rapid Hydrological Appraisal of Singkarak

Current RWS scheme

The existing local government regulation states that the surface and ground water tax is allocated 30% to the province, 35% to the district producing the water, and 35% to other districts in West Sumatra. Similar to the water tax, the hydropower royalties stopped its distribution at the district level. In the beginning of the scheme, the local intermediary negotiated the redistribution of the water tax and hydropower royalty to local communities through *nagaris* as rewards for watershed service schemes. This was under the assumption that land rehabilitation through reforestation would increase the amount of water in the lake resulting in a better water supply for commercial water uses.

Starting in 2010, at the nagari level, farmers managed 49-hectares degraded lands are involving in a voluntary carbon market (VCM) scheme with a private company from the Netherlands. This scheme applied participatory tree-selection with the farmers in rehabilitating their degraded land considering their local knowledge on tree species and market potential. In the same year, a proposal to Ministry of Environment was submitted by 12 nagari leaders surrounding the Lake Singakarak proposing various lake management techniques adjusted to the needs of each nagari.

4.5.2 Sumberjaya

Local and public-policy makers' viewpoints

In Sumberjaya, farmers cultivated coffee on steeper erosion-prone land and paddy field along the riparian area face flooding problems and river bank abrasion. They converted primary and secondary forest to monoculture and multistrata or agroforestry coffee gardens. Farmers have been prepared to invest heavily in artificial fertilisers to increase productivity and also applied a range of erosion restraint measures in their coffee gardens, such as terraces, trenches, ridges, and pits. They selected certain tree species, such as *Gliricidia* and positioned them and manipulated the plant components on the basis of soil management issues. Farmers are well aware of the consequences of an over enthusiastic regime of soil cultivation on steep ground, and identified the risk of soil loss if other conservation measures are not put in place.

In 1998, the local government and its Forestry Department depicted that uncontrolled deforestation and conversion to coffee on the slopes have led to a tremendous increase of erosion and reduction of discharge of the Way Besai River. This negatively impacts operation of the newly constructed Way Besai hydro-power dam. Water availability for irrigated paddy rice downstream was reduced. The enforcement of forest boundaries led to the eviction of thousands of farmers between 1991 and 1996. Evicted farmers were resettled on the infertile acid lowland peneplain or converted swamp forest of northeast Lampung. After the political change of 1998, farmers needing a living returned to the area, often under silent approval of the local government that needed income and was interested in economic development.

Hydrological modelling findings

A time series of daily rainfall and discharge (water flow) data showed that although on average rainfall remained constant over the years, the average discharge had increased, with the likely cause being the conversion of forest to coffee gardens reducing evapotranspiration. A real decrease in the low flows in the Way Besai in the dry season did occur; however, the number of years with a prolonged dry season also decreased. An increase of El Niño years (1976 versus 1991, 1994, and

1997) induced the perception that dry season flows had been reduced by the local land use change rather than by global climate change.

In Sumberjaya, the ICRAF scientists tested the rate of erosion under various land use types (forest, bare soil, multi strata and monoculture coffee systems) in two plots during 2001–2005. The research revealed that soil properties have a greater influence on the rate of erosion compared to the intensity of tree cover (Figure 4.4). The first plot showed that the rate of erosion was between 4 tonne/ha/year for forest and 30 tonne/ha/year for bare soil, while the second plot showed that the rate of erosion ranged between 0.1 (forest) and 4 tonne ha-1 year-1 (bare soil) under the same treatments (Verbist et al., 2005). The rate of erosion of coffee gardens was in between the rates for bare soil and forest. The highest rate of erosion occurred in 3-year-old coffee garden then gradually declined as litter layers established the soil cover. The Sumberjaya watershed has an old crater landscape with a high diversity of geological substrates. Even under dense forest cover some pristine headwaters can turn quite turbid. Further, the research show that land use plays a less important role in river sedimentation compared to the geological characteristics (Verbist 2008). The overall sediment yield at the watershed level was caused by landslides, river bank collapse, and contribution of dirt footpaths. The research showed that catchments with relatively high forest cover (more than 30 % coverage) are also the ones with the highest sediment yield.

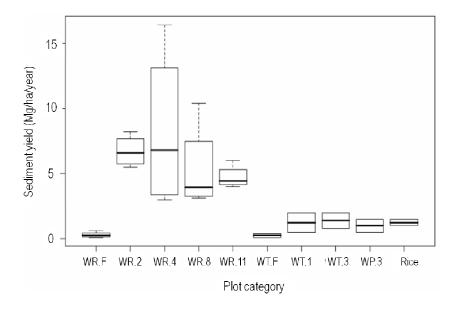


Figure 4.4 Average of plot level erosion in Sumberjaya for monoculture coffee and forest in three subcatchments (Verbist 2008)

Note: WR = Way Ringkih sub-catchment; WT = Way Tebu sub-catchment; WP = Way Petai sub-catchment; F= forest; the numbers 1, 2, 3, 4, 8, 11 referring to the age of monoculture coffee gardens in the year 2 of the measurement

Current RWS scheme

In 2001, the Ministry of Forestry promulgated decree 31/2001 on community forestry. The decree provided guidelines for community forestry (HKm) contracts requiring farmers to form farmers' organizations, and follow management guidelines approved by local forestry officials. The HKm permit in a protection forest area could be considered as a reward for watershed services since a condition for farmers joining the voluntary program was to plant a minimum 400 trees per hectare. Conditional tenure security to utilize forest land has a probationary period of five years and can be extended to a maximum of 25 years if the farmers' HKm group accomplishes all its criteria and indicators.

The River Care scheme coordinated by ICRAF was a collective action program organized by communities living along the riparian strip who undertook the responsibility for producing clean water by reducing soil sedimentation. The payment was made in cash (USD 2,222 in Gunung Sari) or as a micro hydroelectric power plant with a capacity of 5000 watt (in Buluh Kapur) with a similar monetary value to Gunung Sari if the community could reduce the sediment by 30% or more. There was a reducing level of rewards of USD 833, USD 555, and USD 278 for sediment reductions of 21–29, 10–20, and less than 10%, respectively. Every three months, the scheme was monitored by an external stakeholder, such as the local Forestry Service.

4.5.3 Kapuas Hulu

Local and public-policy makers' viewpoints

In Kapuas Hulu, different tribes and livelihood options strongly influence the land use pattern along the river. People in the upstream tend to have less permanent dwellings, use subsistence practices and less technology. They are mostly hunters and subsistence food-gatherers with high income uncertainty. They perceived erosion and landslides caused by logging activities in the upstream areas and riparian zones as leading to high economic loss. In Sibau and Mendalam, people blamed the establishment of shortcuts across river banks to speed up water transportation as a cause of sedimentation. The Mendalam people were also concerned about the recent establishment of a forest concession company in the area. In Kapuas, mining and small-scale logging were considered to be the main factors.

The Dayak people in Kapuas Hulu use their own customary law in managing the forest. The ethnic law limits the provisioning service of the forest solely to domestic uses with permission granted by the *adat* leaders, for activities such as timber and animal harvesting. They also defined protected areas including forest and Sadong Lake and had some rules on fishing practices, such as banning fishing using electric shocks and poisons. The Melayu Sambus community agreed to avoid the use of pesticides and insecticides when opening up new lands and did not allow outsiders to open up and exploit lands in their area. In Mendalam, they were planning to establish an *adat* forum on watershed management.

The Public Water Service (PDAM) of Putusibau in the capital of Kapuas Hulu indicated that turbidity was problematic and had resulted in a decrease in the water quality for domestic uses. Furthermore, gold mining activities had the potential to increase water pollution due to toxic mercury use. Local community and policy makers mentioned that the environmental problems in this area were forest degradation, river siltation, lack of fresh water, and high water pollution. The high threat of forest loss and fragmentation caused by fire, logging, and mining activities was perceived to be decreasing the

hydrological function of the watershed. River siltation leading to river shallowness could disturb river transportation as boats were the main vehicle in this area.

Hydrological modelling findings

Between 2001 and 2004, the forest area in the Kapuas Hulu basin decreased by about 130 km² and the total area managed by farmers increased by around 42 km². This change was insignificant in the context of the total basin area, but it represented a substantial relative increase in the agricultural land. In addition, settlement had more than doubled within this period. These changes mostly occurred in the provincial land area designated as "dry agricultural" zone. Most of the land changes occurred along the river outside the National Park area.

Exploration on the effect of forest conversion on the landscape water balance revealed that reducing the forest cover in the area would increase the surface run-off and reduce the soil-quick flow. Thus, this has to be anticipated by healthy riparian zones to avoid an increase in sedimentation of the river. The landscape water balance analysis also showed that up until 2004, the run-off fraction in the Kapuas Hulu Basin was low, revealing the ability of the Kapuas Hulu basin to maintain its watershed function, particularly related to maintaining river flow (Figure 4.5). However, there were already signs of degradation at a smaller catchment scale. Estimation of landscape water balance at the smaller catchment level of the Mendalam sub-catchment indicated the run-off fraction was six times that of the overall basin (Lusiana et al. 2008).

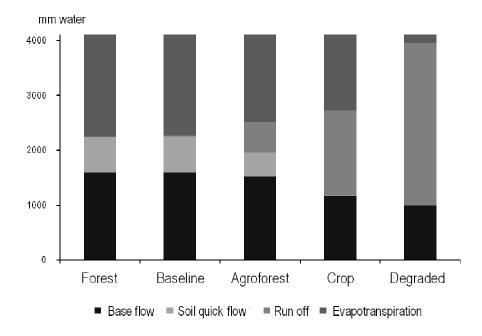


Figure 4.5 Water balance of Kapuas Hulu basin at different land use scenarios (Lusiana et al. 2008)

Current RWS scheme

Current progress showed that the facilitators were focusing on rehabilitation along the riparian zone and the establishment of a local agroforestry system or *tembawang* to reduce sedimentation in five villages in the Mendalam sub-watershed. The facilitators chose to focus on the Mendalam sub-catchment due to the development of intensified systems in the area (vegetable plots, coffee systems) and also the threat of a forest concession being opened up in the area. The district government allocated about USD 20,000 annually to each village through their village budget. The fund was available for allocation to both individual participants of the PES program and to village revenue. The percentages of both allocations have not been decided yet. The land rehabilitation was organized on private lands owned by the local stakeholders since the district government represented their target buyer, that is, the local public water service (PDAM)

4.5.4 Talau

Local and public-policy makers' viewpoints

Local knowledge on the seasons and climate is tightly linked to knowledge of the planting calendar because of the long dry season (8 months) and the short rainy season (3–4 months). The severe dry season influences the selection of plants grown by the local people. Local people believe that the forest has an important role as a ground water provider, regulator, and also as a source of livelihood. Local people also have a well-articulated understanding of the relationship between vegetation, soil, and water availability. According to them, plants that are suitable in the water spring area are species that have deep roots that can hold water in the ground, such as betel nut, mahogany and candlenut. Local people said that teak is not a good plant to plant close to water springs, as it takes a lot of water but does not keep water in its roots or stem and instead releases water into the air. The forest is associated with the existence of water springs. Tree density and tree species are significantly linked with ground water availability. Trees function as rainwater holders, groundwater keepers and prevent erosion.

The local stakeholders have institutionalized the protection of water sources, access to water, and water allocation. Sub-ethnic groups or clans treated springs as sacred groves. They controlled and regulated springs and their use. The *mamar* or forest surrounding water springs ((Sumu 2003)) is protected from livestock and loggers. People who belong to the clan are allowed to use some economic plants such as *sirih* (*Piper betle*) and pinang (*Areca catechu*). In the past, only people of the clan were allowed to use water from springs. People from other clans need to ask permission and would be penalized if they refused to comply. However, recently, customary law no longer has such a stronghold. This has triggered conflicts over water use in some parts of the area, mainly due to the distribution of water to other areas outside the surrounding village.

Hydrological modelling findings

From the limited information available on river flow, the overall pattern of the Talau river flow can be described in three phases: the early part of the rainy season, when the soil and landscape storage capacity for water is recharged; the second part of the rainy season, when a larger proportion of the current rainfall is transmitted to the river; and the dry season, when the river (and spring) flow depends on the gradual release of stored water underground. The buffering capacity of the Talau watershed is less in years with high rainfall and consequently high total water discharge. River flow in the Talau watershed is strongly seasonal; the risk of flash floods is especially high in the second part

of the rainy season, when the storage capacity of the landscape is saturated and strong rainfall is passed on to the river without much buffering. The landscape water balance both in the Talau watershed and the Lahurus sub-catchment shows strong seasonal differences (Figure 4.6). Actual evapotranspiration is much lower than the potential evapotranspiration, due to the strong seasonality of rainfall and the limited storage capacity of water in the soils.

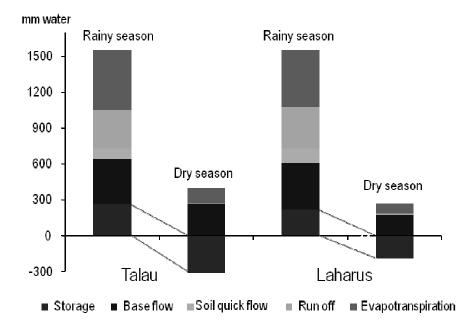


Figure 4.6 Estimated annual water balance of Talau watershed and Lahurus sub-catchment during rainy season and dry season

From an eco-hydrological perspective, it is likely that planting more trees in the area, as currently suggested by local people and policy makers, will not substantially increase low flows and there is a risk of even lowering the current baseflow (Figure 4.7). Estimation using models showed converting non-productive land (defined as grassland and bush/shrub land) into agroforestry systems or forest does not change the annual low flow. Nevertheless, adding trees into the landscape reduced surface runoff and increased soil-quick flow. This result implied that rainfall will not reach the river as soon as it occurs, increasing the watershed buffering capacity and consequently flash flooding can be avoided. Assuming that runoff is highly correlated with soil erosion, a reduction in surface runoff also suggests a reduction in soil erosion and therefore improved water quality.

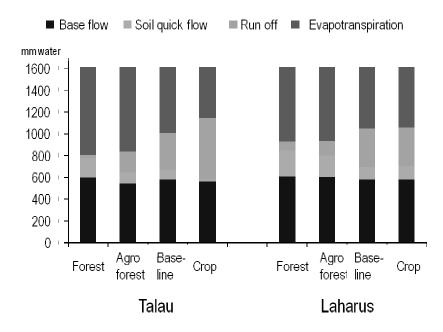


Figure 4.7 Water balance of Talau watershed and Lahurus sub-catchment at different land use scenarios (Lusiana et al. 2008)

Current RWS scheme

In 2007, a Memorandum of Understanding (MoU) was signed between the Belu district government and the community group of Lasiolat representing seven villages in the Lasiolat sub-district, Belu as a response to the facilitation of the RWS scheme by CARE/WWF. The MoU stated the general role and the responsibility of both parties so that the community would be actively involved in the watershed conservation program, while the local government actively supported and implemented jointly the program. As a result, the local government allocated some funds through the relevant district service, that is, the Forestry and Plantation Services of the Belu district, for watershed conservation as part of their annual budget. In 2008, they allocated about USD 48,000 and estimated a similar amount annually up to 2011.

4.6. Discussion

4.6.1 Gaps among the three knowledge systems

Most of the upstream communities in the study sites use water for domestic consumption and smallholder agriculture, such as paddy fields, fishponds, and plantations. They recognized the importance of the services of their ecosystems, such as the importance of forests and rivers, and connected these services to benefit their livelihood including cultural rituals. Therefore, their perceptions of the hydrological problems are mostly through processes that influence their daily activities and income. Furthermore, communities perceived that they could suffer from watershed problems caused by the presence of external stakeholders, such as the construction of hydroelectric

power schemes worsening flooding, the presence of a municipal water company reducing water supplies for local uses, or the presence of a concession company carrying out extensive logging upstream.

Farmers at all sites mostly were able to describe in detail the different elements within their landscape, the interactions among them and their cause-effect relationships. Local communities tended to focus on solutions at the plot level and had limited ability to formulate larger scale ecological processes. They were aware of and applied a variety of techniques to solve their watershed problems. The solutions applied were somewhat consistent among sites even though the sites are geographically dispersed. For example, people at all sites consistently mentioned mahogany as an example of a tree species that retained water but they had different opinions about teak.

In finding solutions, local community members sought location-specific solutions while general public and policy stakeholders referred to generic solutions in the form of forest protection and rehabilitation through reforestation as important actions in responding to floods, soil erosion, and riverbank abrasion. Policy makers, however, gave more attention to the role of the forest in providing beneficial watershed services (Verbist, 2005, Schalenbourg, 2004). For example, the Singkarak case showed that solutions preferred by policy makers (mass reforestation by planting pines) to solve watershed problems could cause problems to other stakeholders (drying up water resources due to the high evapotranspiration rate of the pines). In Kapuas Hulu, solutions to the watershed problems focused more on the removal of perverse policies, such as the granting of permits to logging companies, rather than changing land use practices at the local level. Gouyon (2002) and van Noordwijk et. al. (2004) proposed the removal of the current negative impacts on the environment and the rural poor before designing and implementing an RWS scheme.

Cross-site analysis showed that the reality check provided by knowledge integration approach presented rich information on causes of watershed problems and solutions (Table 4.3). In some cases, imbalance in supply and demand for ES (for example, water allocation in Talau and overfishing in Singkarak) and human-induced activities with no direct relations to land use change (for examples, cutting the river bank in Kapuas Hulu) caused more watershed problems than local (upstream) land use practices. In the Sumberjaya case, coffee plantation under multistrata-systems could produce litter layers that prevented soil erosion. This was different from the previous perception that generalized all coffee plantations as the main cause of river sedimentation.

Further, the results from the simulation model helped to ascertain whether stakeholders' perceptions and understanding of the hydrological situation and their solutions to tackle emerging problems actually represent what is currently happening or what could happen in the future. For example, analysis of the landscape water balance of Kapuas Hulu showed that the condition of the basin under the "business as usual" scenario was similar to the forested condition, reflecting that this scenario can still maintain its hydrological function since the tree cover in the area is still "pristine" with almost 100% tree cover.

	Singkarak	Sumberjaya	Kapuas Hulu	Talau
Initial perceived problem	Deforestation at the upstream of watershed caused floods and decrease of the water level of the lake, thus disturbing the operational of hydroelectric power company (HEP).	Forest conversion to coffee agroforestry gardens caused increase of sediment yield, thus clogging the HEP electricity generator and causing low electricity production.	Forest conversion to agriculture and illegal logging causing increased of sediment yield, thus decreasing the water quality for drinking water company.	Deforestation surrounding the water spring decreased water supply from the spring.
Results from hydrological analysis	Decrease of water level was caused by ineffective watershed buffering in retaining water during rainy season. Downstream water quality was influenced by high domestic and agricultural pollutants. Floods were mostly caused by river stream diversion by HEP.	Sedimentation mostly was caused by instable geological characteristics of the watershed. Coffee plantation less than 3 years, landslides (occurred in forested area), river bank collapse, and dirt footpaths were sources of sediment yield.	Low run-off showed that watershed was still well-functioning with the current land practices and changes. Intensive use along riparian causing river bank collapse and river edge cutting for boat transportation were sources of sediment yield.	Lack of water from water springs dominantly was caused by climatic changes and ineffective watershed in buffering water. Overconsumption and unwise use of water from the spring worsened water management and caused conflicts.
Management implication from local perspectives	Reforestation uses trees with low evapotranspiration. Local wisdom maintains clean water stream in the upstream and conserving native <i>ikan bilih</i> .	Simple sediment retention construction and planting deep root trees, including compaction of dirt path were useful to reduce surface erosion.	<i>Tembawang</i> traditional agroforestry system along riparian zone helps reducing pressures to soil erosion.	Reviving local wisdom of spring water management can help solving internal conflicts.
Management implication for watershed management and RWS	Upstream village level: maintaining current intact environment, i.e. biodiversity conservation such as organic coffee, bundled VCM and watershed services. Villages surrounding the Lake: improving water quality of the Lake and connecting river.	Collective action to conserve riparian zone involving village members along the river. Individual and collective action to manage coffee garden by applying simple construction and multistrata tree- planting.	Collective action to conserve riparian zone involving village members along the river. Collective action to maintain intact forest in the upper watershed as a potential for REDD+ type schemes. Law enforcement on illegal logging and logging permits.	Collective and individual action to promote tree- planting to increase watershed buffering. Spring water management with wise consumption and regulated extraction of PDAM.

Table 4.3 Analysis of multiple ecological knowledge and its management implication for RWS

4.6.2 Constraints in the application of multiple knowledge in RWS implementation

Our case studies showed that the availability of information is a prerequisite for increasing the quality and sustainability of RWS programs. The review found that the factors influencing the design and implementation of RWS programs are varied and beyond the availability of multi-perception ecological knowledge and scientific data.

Strategic use of information

Ecosystem services intermediaries have an important role in determining the strategic use of environmental information. As mentioned earlier, many conservation actions are only based on general beliefs, such as that planting trees in the upper watershed can increase the volume of the stored water in a lake downstream, or even more extreme, many believe indisputably that planting trees can solve all environmental problems. Potential ES buyers or ES consumers may have intrinsic motivations based on this common myth and assume that certain conservation practices are able to enhance ES provision to their benefit. Revelation of the scientific fact that planting trees, conversely, can actually reduce the base flow due to an increase in evapotranspiration, as shown in the Singkarak case study (Van Noordwijk, Leimona et al. 2007), may reduce investors' motivation to participate in any RWS scheme, when the buyers' interest is water quantity increment. Moreover, an incomplete understanding of forest versus watershed problems can produce undesired results—namely, a misconception that reforestation is not important. Intermediaries as benevolent environmental agencies might deter the disclosure of these "contradictory" facts and will carefully consider the strategic use of scientific-based information and avoid creating reduced moral motivation in buyers engaging in the scheme. Asheim (2010) presented empirical support for this effect.

Vested interest of donors and implementing agencies

Van Noordwijk et al. (2004) hypothesized that both ES buyers and sellers would have to strategically consider options and threats to accomplish both their and others' benefits (and losses). Applying SWOT analysis (the abbreviation for strengths, weakness, opportunities and threats) they explained that stakeholders tendentiously preferred "starting with easy wins rather than most urgent issues". This tendency also seems to apply in our case studies where implementing agencies selected pilots with complete historical data or strategically interposed other agendas rather than establishing an RWS scheme per se. In addition, donors' obligations have a great influence on determining hotspots or a targeted pilot area, in which case the selection of the defined ES has been made not based fully on scientific facts but purposively chosen as the option that best matches with project design documents or that is the nearest to the locations of potential buyers. This is not uncommon, since often a donor's indicator for a successful RWS scheme is skewed towards having a successful transaction between sellers and buyers with a contract, clear business case, or memorandum of understanding signed by both parties. In the domain of public policies, there is a long history of the selective use of science (Galudra and Sirait, 2009), where forests and watershed functions are part of the considerations as well.

4.6.3 Applying nested and multiple prototypes in RWS

Our case studies and other global experiences indicated that the PES schemes currently practiced were still at the relatively small scale and pilot level (villages or sub-watershed levels). Most of the schemes were donor-driven with a limited budget, time frame, and high transaction cost since this approach is relatively new and needs a huge investment to mature (Grieg-Gran, Porras, and Wunder

2005; Leimona, Joshi, and Van Noordwijk 2009). This discrepancy between the spatial and temporal scale in providing ES and investment in case studies implies that most of the cases cannot be used to prove the strict PES concept, where an environmental service becomes a tangible commodity transacted between its sellers and buyers. Therefore, we recommend that PES project managers might adopt a negotiated situation by applying nested and multiple prototypes in establishing RWS (Table 16). Van Noordwijk and Leimona (2010) identified three paradigms in the PES domain: commoditization, compensation, and co-investment. The applicability of these paradigms differs in relation to the clarity with which the concept of ES is understood in a local context, and the type of conditionality, efficiency, and degree of focus on fairness and equity.

The salience, credibility and legitimacy – aspects of knowledge in the way it is communicated among multiple stakeholders (Clark et al., 2010) – not only applies to scientific knowledge, but also to the local and public policy makers components of ecological knowledge. Any RWS scheme can be interpreted as having an *efficiency* dimension, that can be analyzed as the objectively measurable enhancement of specified watershed functions in relation to the financial inputs required, and a perceived *fairness* dimension, which is only partially captured by an objectively measurable degree of equity (Pascual et al. 2010).

Across the multiple scales that most watershed management issues entail, we can envisage the use of multiple incentive paradigms –commoditization environmental services (CES), compensation for any opportunities skipped (COS), and co-investment in landscape stewardship (CIS), as introduced by van Noordwijk and Leimona, 2010), and achieve a balance between fairness and efficiency at each scale (Figure 4.8). We presume that the applicability of the CIS, COS and CES paradigms of van Noordwijk and Leimona (2010) varies with scale.

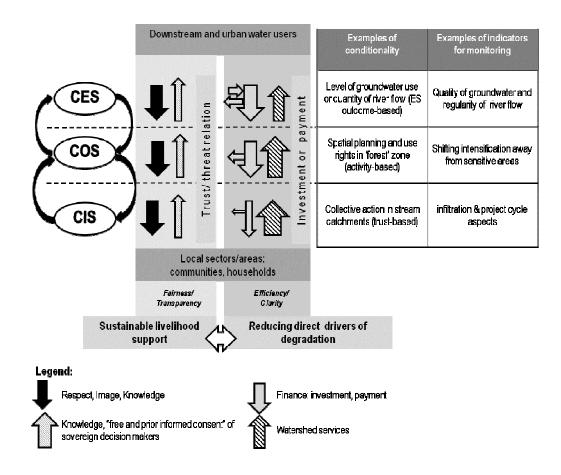


Figure 4.8 Conceptualization of the cross-scale exchanges in the "fairness" and "efficiency" domains of rewards for watershed services.

4.7. Conclusion

Integration of stakeholders' knowledge and perceptions on hydrological issues prior to Rewarding Watershed Services (RWS) scheme development could help to clarify how the watershed service is provided, who could be responsible for providing this service, and how the watershed service is being impacted upon at present. This leads to a better understanding of how rewards can be channelled to effectively enhance or at least maintain the underlying hydrological functions. The case studies showed that integration of multiple knowledge systems has helped to clarify the level of conditionality between the potential seller and the environmental service that the potential buyer is seeking.

Early and thorough analysis of the multiple knowledge systems involved in planning, designing and negotiating incentives for enhancing watershed services could help in increasing the quality and sustainability of the emerging policies and schemes by acknowledge the common hydrological issues among local stakeholder, enhancing the social capital between stakeholders, increasing the perceived fairness dimension of any resulting RWS and provide objective forecasts on how ecosystem services will respond to watershed management. However, the five case studies differ in the stage of

development of RWS and the long-term sustainability of the emerging schemes cannot be empirically judged yet. Nevertheless, results showed that the recognition, appreciation, and use of multiple knowledge systems in the early stages of planning and designing an RWS scheme has provided a "no-regrets" option, allowing for effective communication strategies and also allowing intermediaries and project managers to facilitate negotiations between ES providers and ES beneficiaries towards operational and sustainable reward systems.

Appendix 1. Quantitati	ve watershed functior	indicators (Van	Noordwijk et al. 2011)

Criteria	Indicator
1. Transmit water	Total water yield (discharge) per unit rainfall(TWY)
	$TWY = \Sigma Q/(A * \Sigma P) = 1 - (\Sigma E / \Sigma P)$
	Q = river discharge
	P = rainfall
	A = area
	E = evapotranspiration
2. Buffer peak rain event	a).Buffering indicator for peak flows given peak rain events (BI)
	$BI = (P_{abAvg}-(Q_{abAvg}/A))/P_{abAvg}$
	$= 1 - Q_{abAvg} / (A P_{abAvg})$
	with
	$P_{abAvg} = \Sigma \max(P-P_{mean},0)$
	$Q_{abAvg} = \Sigma \max(Q-Q_{mean}, 0)$
	b). Relative buffering indicator, adjusted for relative water yield (RBI)
	$RBI = 1 - (P_{mean} / Q_{mean})^* (Q_{abAvg} / P_{abAvg})$
	c). Buffering peak event (BPE)
	BPE = 1-Max(daily_Q-Q _{mean}) /(A*Max(daily_P–Pmean))
	d). Highest of monthly river discharge totals relative to mean monthly rainfall
	e). Fraction of total river discharge derived from Surface quick flow (same day as rain event)
	f). Fraction of total river discharge derived from Soil quick flow (one day after rain event)
3. Realease gradually	a). Lowest of monthly river discharge totals relative to mean monthly rainfall
	b). Fraction of discharge derived from slow flow (> 1 day after rain event)
	$\Sigma Q_{slow}/(\Sigma Q) = (\Sigma P_{infiltr} - \Sigma E_{S+V})/\Sigma Q$ with
	Pinfiltr = amount of rainfall infiltrated into the soil
	ES+V = evaporation from soil surface and transpiration by plants

Note: Q (mm/day) = [Q(m³/sec) x24 hourx3600 sec/hour]/[A(km²) x10⁶ m²/km²)]x10³ (mm/m) P_{mean} = average rainfall Q _{mean} = average debit P _{abAvg} = rainfall above average Q _{abAvg} = debit above average

5. Designing a field experiment of an environmental service procurement auction for watershed services in the Sumberjaya watershed, Indonesia

Payment for environmental services (PES) is a market-based, conditional and voluntary policy option that, in this study, provides incentives for maintaining watershed services. The setting of this study is a watershed area in Lampung, Indonesia, where soil erosion has broad implications for both on-site and off-site environmental damage. A key condition of PES is transparency regarding the conditions under which incentives or rewards can be granted. Balanced information and the power of transaction are the basis for any environmental service (ES). A contract procurement auction is an alternative mechanism for extracting information from ES providers on levels of payments or incentives that will cover their costs when joining a conservation program. In this chapter we focus on designing a market-based payment for watershed services and using procurement auction method to reveal hidden information on the opportunity costs of supplying environmental services. This is an initial application of a procurement auction method in a rural setting in a developing country. Our study resulted in a set of auction rules for determining how limited watershed rehabilitation funds could be allocated. Our results show that a sealed-bid, multiple round, second-price Vickrey auction with a uniform price can be applied where most of the auction participants have a low education level, low asset endowment, small plot size, and where market-based competitiveness is not common. The rate of contract accomplishment was moderate and this may be influenced by many other factors such as the farmer groups' leadership and their institutional arrangements for conducting conservation activities. The implication of these findings is that designing a proper conservation auction method and estimating the 'right' value for contracts form only minimal requirements for the success of any conservation contract.

This chapter is modified from Leimona, B., Jack, B.K., Lusiana, B., Pasha, R., 2009. Designing a procurement auction for reducing sedimentation: a field experiment in Indonesia. Research paper. Economy and Environment Program for Southeast Asia (EEPSEA) and Leimona, B., Jack, B.K., 2010. Indonesia: a pilot PES auction in the Sumberjaya watershed. In: OECD (Ed.), Paying for biodiversity: enhancing the cost-effectiveness of payments for ecosystem services. OECD Publishing, Paris, France, pp. 161-178.

Elements of this case study have been previously published in Jack, B.K., Leimona, B., Ferraro, P.J., 2008. A revealed preference approach to estimating supply curves for ecosystem services: use of auctions to set payments for soil control in Indonesia. Conservation Biology 23, 359-367.

5.1. Introduction

A payment for environmental services (PES) is one example of a conservation approach that provides incentives for maintaining the functions of a watershed by considering the supply and demand of environmental services. The central principles of this approach are that those who provide environmental services (ES) or the ES providers should be rewarded for doing so, and that those who receive the services should pay for their provision based on the performance in enhancing ES (Ferraro 2001; Ferraro and Kiss, 2002; Pagiola and Platais, 2002). Compared to previous conservation approaches, the approach's main innovation is the conditionality or the transparency of conditions wherein incentives or rewards can be granted (Wunder, 2005; van Noordwijk et al 2008). As a consequence of this conditionality, PES requires voluntary contractual relationships between ES providers or farmers as land managers¹⁸ and ES buyers.

The conditionality of the PES requires transparent information and a balanced power of transaction as the basis of any ES contracts to ensure fairness and effectiveness. Information asymmetry exists when one actor has more or better information than the other on their benefits in being involved in the PES scheme. Two important information asymmetries in the design of PES contracts are *hidden information* or lack of information while negotiating a contract and *hidden action* or lack of information about the performance of the agreed contract or lack of ability to retaliate for a breach of an agreement (Latacz-Lohmann and Schilizzi 2005; Ferraro 2004).

Hidden information (adverse selection) that often occurs in designing and negotiating a PES scheme is the lack of information on the opportunity costs of supplying environmental services (Ferraro 2008). The amount of incentive required by farmers to change their behaviours to enhance environmental services is private information. If the incentive is too low, it will not motivate ES providers to improve their land-use practices and provision of ES. If the incentive is too high, the PES will fail to provide environmental services effectively from a given budget.

A PES contract procurement auction is an alternative policy mechanism to extract from ES providers the information on level of payments or incentives that at least cover all their costs in joining a conservation program (Latacz-Lohmann and Schilizzi 2005; Ferraro 2004). It is defined as "a process through which a buyer of environmental services invites bids (tenders) from suppliers of environmental services for a specified contract and then buys the contracts with the lowest bids" (Ferraro 2008).

Procurement auctions on conservation contracts have been successfully implemented in the United States, Australia and Europe (Stoneham et al., 2003). The award of contracts on the basis of competitive bidding is a method frequently used in procuring commodities for which there are no well-established markets (Latacz-Lohmann and van der Hamsvoort, 1997; Ferraro, 2008), such as in markets for environmental services.

While inverse auctions for PES have been applied in a number of developed countries, they have to date not been widely adopted in developing countries. This chapter examines one of the few applications of inverse auctions in a rural setting of a developing country, namely in Lampung, Indonesia. A pilot PES scheme was implemented in 2006-2008 to induce farmers to reduce sedimentation in two sites in the Sumberjaya Watershed: Way Ringkih (Site 1) and Way Lirikan (Site

¹⁸ In our context, we denote farmers as environmental service suppliers since they have a role in maintaining the environmental benefits from the watershed. Their decisions on land use practices influence the provision of environmental services (ES) from this landscape, including clean water, high biodiversity and the beauty of the landscape.

2). Site 1 consists of two villages Talang Kuningan and Talang Harapan, and Site 2 consists of Wanasari I and Talang Anyar. This study resulted in a set of auction rules to determine how the limited budget of the watershed rehabilitation fund, financed by the parastatal hydropower company, would be allocated. Additionally, the aim of this pilot was to obtain an understanding of the drivers of farmers' willingness to accept (WTA) compensation for a conservation contract and to assess the feasibility of using auctions in a developing country context.

In this chapter, we focus on designing a procurement auction method to reveal hidden information on the opportunity costs of supplying environmental services. This is the first application of procurement auction method in a rural setting of a developing country, where most of the auction participants have a low education level (less than seven years of education), low asset endowment, small plot size (most owned land of less than 0.5 hectares) and where market-based competitiveness is not so common.

5.2. Theoretical Framework

5.2.1 Experimental Auction

Experimental auction methods are becoming more commonplace in non-market valuation because of their perceived benefits relative to previously used contingent valuation survey methods. The reason is that participants have more incentives to reveal their true value for a product compared to a hypothetical survey setting. In this case, real products and real money are exchanged in an experimental setting (Lusk, Feldkamp, and Schroeder 2004). The mechanism is particularly useful in low-income countries where markets are imperfect and households can behave in ways very different from profit maximization (Ferraro 2004).

Four auctions are commonly used in the literature that can theoretically reveal any private information asked for (or *incentive compatible*): the English auctions, second price (Vickrey auction), Becker-DeGroot-&-Marschak (BDM) and random n-th price auctions. The structure of each mechanism is outlined in Table 5.1 (Lusk, Feldkamp, and Schroeder 2004). The most widely recognized and straightforward method is the English auction. In an English auction, the experimenter opens the auction at a relatively high price and begins running down in fixed increments. Depending upon the setup of the auction, participants either offer descending bids or signal their willingness to stay in the auction as prices are decreased over time. The auction ends when only one participant is willing to accept the current price. This participant wins the contract, and s/he is paid.

The other three types of auctions, namely: second price, BDM and random n-th price auctions basically modify the one-shot, sealed offer auction wherein each participant independently fills out and submits an offer-submission card that specifies the per-hectare price proposed to join the program. In a second price auction, the individual with the lowest bid wins the auction and is paid the second lowest bid amount for joining the program. The BDM mechanism induces individuals to truthfully reveal certainty equivalents for lotteries. In the BDM elicitation procedures, a random number or price is drawn from a pre-specified distribution. Individuals with bids lesser than the randomly drawn price 'win' the auction and are given the contracts at the randomly drawn price. The random n-th price auction introduced by Shogren et al. (2001) combines elements of two classic demand-revealing mechanisms – the second price and the BDM mechanism. The random-n-th-price auction works as follows: each bidder submits a bid, each bid is rank-ordered from highest to lowest.

A random number uniformly-distributed between 2 and k (k bidders) is selected. Each of the (n-1) lowest bidders wins the contract at the n-th price.

The three auctions above give participants incentives to tell the truth because each auction separates what they say from what they are paid. Sincere bidding is the weakly dominant strategy. In examining the effects of varying numbers of bidders, more aggressive bidding happens in first price auction, while this treatment has essentially no impact on bidding in second-price auction and results in lower bids in third-price auctions (Kagel, 1995). Shogren et al (2001)concluded that second-price auction does a reasonable job on aggregate but falls short at the individual level. Comparison of the random n-th price auction showed that the second-price auction works better on-margin, and the random n-th price auction works better off-margin.

Lusk et al. (2004) investigated the effect of several procedural issues on valuation estimates from experimental auctions. They conducted multiple bidding rounds for the second-price and the random n-th price auctions because market prices are endogenously determined and subjects could incorporate market feedback into their valuations. On the other hand, in the BDM mechanism, market prices are exogenously determined, and as such, subjects receive no meaningful feedback from additional rounds. They found that the choice of auction institution significantly (both statistically and economically) influenced bids. Results indicated that the second price auction generated higher valuations than English, BDM, and random n-th price auctions, especially in latter bidding rounds, and that the random n-th price auction statistical that the English and BDM auctions.

	Auction Institution			
	English	Second Price	BDM	Random n-th Price
Participant procedure	Sequentially offer ascending bids	Simultaneously submit sealed bids	Simultaneously submit sealed bids	Simultaneously submit sealed bids
Winning bidder	Participant who offers the last bid	Participant with highest (or lowest) bid	All participants with bid greater (or lesser) than a randomly drawn price	All participants with bid greater (or lesser) than a randomly (n-th) bid
Number of winners	1	1	0 to all participants	n-1
Market feedback?	Yes, with multiple rounds	Yes, with multiple rounds	Yes	No
Market price	Last bid offered	Second highest (or lowest) bid	Randomly drawn price	n-th highest (or lowest) bid

Table 5.1 Incentive compatible auction¹⁹

5.2.2 Designing a PES Procurement Auction in Developing Countries: Some Considerations

A sealed-bid auction maintains anonymity. In a developing country where village leaders and elders have significant roles and dominance in decision-making, a sealed-bid auction is considered more

¹⁹ Modified from Lusk et al. (2004)

appropriate compared to an English or Dutch auction(Ferraro 2004). A second price auction is also relatively easily to explain and to be understood by participants, making the bidding process more transparent.

In procurement auctions, the reserve price is the maximum acceptable bid²⁰. The announcement of a reserve price can influence the bidding decision and hide the bidders' true value. However, the bidders also can implicitly interpret the information revealed by winning bids as reserve prices in multiple round auctions (Latacz-Lohmann and Schilizzi 2005).

Two pricing mechanisms in auctions are uniform pricing and discriminatory pricing. When more than one product is available in an auction, the auction may have multiple winners with different winning bid values. With uniform pricing at a procurement auction, all winners are paid the price offered by the winner with the lowest winning bid. For discriminatory pricing, all the winners are paid their exact bid amounts.

Alix-Garcia et al (2003) showed that uniform pricing may be more equitable while discriminatory pricing is more cost-effective. A complete list of possible implications for each pricing rule is listed in Table 5.2. Latacz-Lohmann and Schilizzi (2005) showed that under uniform pricing a bidder's bid only determines the chance of winning but not the payment received. It was assumed that the bidders' dominant strategy thus is to bid their true opportunity costs.

Element	Uniform	Discriminative	Description
Bidding strategy	+	-	Under discriminatory pricing, ES seller's bid determines both chance of winning and price to be received for selected activities
			Under uniform pricing, ES sellers' bid only determines chance of winning, so it reveals WTA more accurately
Transaction cost	+	-	Uniform pricing requires relatively more simple administration when dealing with many ES sellers
Fairness	+	-	ES sellers in discriminative pricing earn no profits if they submit offers equal to their opportunity costs
Political interest	-	+	High opportunity cost farmers can be disappointed when uniform pricing is applied
Efficiency of ES buyer	-	+	ES buyers might achieve environmental objective at least cost (McKee and Berrens 2001; Cason and Gangadharan 2004)
			For ES sellers, since conservation payment is a non-stochastic income, it would lower their income uncertainty (Riley and Samuelson 1981)
Effect of risk aversion	+	-	Risk-averse participants inflate their bids under

Table 5.2. Comparison between two pricing rules: uniform and discriminative

²⁰ Shor, Mikhael, "Reserve Price" Dictionary of Game Theory Terms, Game Theory .net,

<http://www.gametheory.net/dictionary/ url_of_entry.html> Web accessed: June 06, 2008

Element	Uniform	Discriminative	Description
	(not exist)	(exist)	discriminative pricing
Effect of over-bidding	+	-	Over bidding will increase expenditure under
	(not exist)	(exist)	discriminative bidding

5.3. Methods

As part of a PES project on the island of Sumatra led by the RUPES Phase II (Rewards for, Use of and Pro-poor Investment of Environmental Service scheme) of the World Agroforestry Centre (ICRAF), this pilot auction was implemented to elicit private information on landholders' payments in return for soil conservation investments on private coffee farms. The farmers are environmental service suppliers as they play a role in maintaining the environmental benefits from the watershed. Their decisions on land use practices influence the provision of environmental services (ES) from this landscape, including water quality, biodiversity and scenic beauty. Information on the supply curves can be valuable for designing conservation-payment programmes; estimating these costs accurately can inform conservation planners of the financial, ecological and socioeconomic implications of future scaled-up PES programmes.

The Sumberjaya watershed is dominated by coffee crops in erosion-prone uplands. Erosion transports sediment loads to sensitive aquatic ecosystems and has serious negative effects on the resident flora and fauna. Moreover, a gradual reduction in soil organic carbon due to erosion can, depending on its deposition site, lead to a reduction in ecosystem carbon storage (van Noordwijk, Suyamto et al. 2008). Finally, soil erosion in Sumberjaya contributes to the rapid siltation of a downstream hydropower reservoir (the PLTA Way Besai reservoir, located approximately 30km downstream of the reservoir) that provides local irrigation services and electricity for three provinces in Sumatra (Sihite 2001; Ananda and Herath 2003). Erosion control is an impure public good that generates both private benefits and positive externalities. As a result, farmers tend to under-invest in soil conservation. The watershed rehabilitation fund in Indonesia is mostly obtained from the corporations' conservation funds. The legal basis of this scheme is the Letter of Ministry of Parastatal Company Affairs over Corporate Social Responsibility Partnership Programs. It was cited that 1% of net-benefit of state-owned companies should be allocated for developing environmental programmes with the communities. This scheme could be seen as potential mechanisms for rewarding transfers through a governmental public investment scheme.

Several preparatory steps were taken before the procurement auction was conducted (Figure 5.1). First, the sample population and potential auction participants were identified at the sub-watershed level. Second, the conservation contract that would be offered in the auction was designed. In designing the contract and local institution to implement it, some basic information was needed, such as: What problems would be solved by the conservation project? Do the local farmers have any knowledge in solving the watershed problems? What are these appropriate conservation techniques? What are the farmers' preferences for terms of payment? When does the contract begin? Third, some elements of the auctions were tested and selected through two types of experiments: laboratory auction experiment with students and field framed experiments with farmers²¹ (Harrison and List

²¹ This taxonomy of field experiments proposed by Harrison and List (2004) differentiated between field experiments from conventional lab experiments:

A conventional lab experiment is "one that employs a standard subject pool of students, an abstract framing, and an imposed set of rules";

2004). The final step was to conduct a natural field experiment and monitor the contract accomplishment of farmers who obtained a contract for one year.



- Identifying the potential auction participants as environmental service providers through a rapid socioeconomic survey
- Assessing watershed problems and local management options through transect walk and focus group discussion

Contract development and auction design

- Leveling conservation knowledge and understanding through focus group discussion and village training sessions
- Designing conservation contracts through focus group discussions.
- Designing auction mechanism using results from conventional laboratory experiments with students and framed field auctions with farmers

Contract allocation and implementation

- Implementing natural field experiment auction
- Analyzing auction bids to allocate contract and bid behaviour to understand the nature of the submitted bids

Contract monitoring and evaluation

- Monitoring contracts and performances every 3 months
- Conducting post-auction interviews with participants.
- Transferring payment

Source: Adapted from Leimona et al. (2009)

Figure 5.1 Flow of research in designing a market-based PES

Several on farm techniques effectively reduce soil erosion from smallholder coffee farms in the watershed (Agus, Gintings, and Van Noordwijk 2002). Four focus group discussions involving 76 farmers from three villages led to the selection of three scientifically appropriate techniques: soil infiltration pits, vegetation strips and ridging between coffee trees. Farmers preferred these techniques for their suitability, familiarity and simplicity (Leimona et al. 2009). All three are scalable and verifiable, and thus appropriate for contracts that make payments conditional upon performance. Moreover, the contracted techniques reduce erosion without decreasing coffee production and incur few fixed costs, requiring primarily labour investments using tools already owned by the farmers. Components of landholders' WTA were anticipated to include both observable characteristics, such as

A *framed field experiment* is an experiment that "employs a nonstandard subject pool with field context in either the commodity, task, or information set that the subjects can use";

A *natural field experiment* is "the same as a framed field experiment but where the environment is one where the subjects naturally undertake these tasks and where the subjects do not know that they are in an experiment"

plot slope, and unobservable characteristics, such as the opportunity cost of labour and individual discount rates. Bids in an incentive compatible auction capture all of these factors, and thus reveal the distribution of WTA within the population.

We observed the socioeconomic factors influencing the auction participants in submitting their final bids by applying a regression analysis with *Reverse Helmert* coding (or difference coding) as the additional coding systems for ordinal and categorical variables using the STATA 9.1 software. This system compares each level of non-numeric variables to the mean of the subsequent level(s). Each variable is compared to the mean of previous level(s)²².

We analyzed the validity of applying this auction design in a rural setting in Indonesia by testing some factors. These factors were (1) technical factors, such as: farmers' understanding of auction rules, easiness of the rules, appropriateness of the bid offered during the auction, and fairness of the auction process; (2) social relationship factors, such as: impact on relationships between contracted and non-contracted farmers, general interpersonal relationships between communities, and information exchange between farmers; (3) environmental perception factors, such as awareness of soil and water conservation and rate of contract accomplishment.

For analyzing the social relationship factors (impact on relationships between contracted and noncontracted farmers, general interpersonal relationships between communities, and information exchange between farmers) and environmental perception factors (awareness of soil and water conservation and the rate of contract accomplishment), we applied Fisher's exact tests between two independent categorical variables. Fisher's exact test predicted the relationship between noncontracted and contracted farmers on each social and environmental variable. The application of Fisher's exact test assumes that each cell has an expected frequency of five or less.

As suggested by Ferraro (2004), in addition to survey data collected on the observable characteristics of auction participants, the risk preferences and time preferences of participants were also considered. To date several approaches have been used to assess the importance and nature of risk aversion. Simple lottery choice tasks involving cash prizes were used to estimate the degree of risk aversion as well as specific functional forms. This experiment was based on six lottery choices from real situations (Holt and Laury 2002).

Individual discount rate can represent time preferences. Harrison et al (2002) indicated that constant discount rates for specific household types were assumed, but not the same rates across all households. Respondents will be asked a simple basic question in order to elicit an individual discount rate: for example, applying to a time horizon of six months, do you prefer Rp. 50,000 in one month or Rp. 50,000+x in seven months? This delayed option involves greater transaction costs and the revealed discount rate would include these subjective transaction costs. By having both options entail future income, individuals hold any transaction costs or concerns about experimenter default constant.

5.4. Result

This section discussed the results from the natural field experiments in two sub-watersheds involving 82 farmers. We presented the selection of auction design and described their implementations. The

²² Introduction to SAS. UCLA: Academic Technology Services, Statistical Consulting Group.

from http://www.ats.ucla.edu/stat/Stata/webbooks/reg/chapter5/statareg5.htm#HELMERT (accessed July 10, 2009).

procurement auctions result in participants' bid capturing the supply curve for conservation contract. We compared the conservation costs captured from the auction and the cost estimates based on labour investment to gain some insights for efficiency gains from the auction. Finally, we analysed the rate of contract accomplishment and results from interviews with participants. The interviews revealed level of understanding of the auction, social relationship, and environmental perception after the farmers participated in the auction.

5.4.1 Auction design and implementation

The socio-economic characteristics of the farmers (*i.e.* the auction participants) are: low education level (below seven years of education), low asset endowment, small plot size (mostly less than 0.5 hectares), where familiarity with market based competitiveness is not particularly common. Several of the auction design elements were selected to respond to these characteristics and general rural situations in developing countries, where most of the participants had strong social binding among their community members, and where village leaders and elders have significant roles and dominance in decision making (Ferraro 2004). Auction elements were chosen for their simplicity, equitable payments and transparency to ensure each participant had the freedom to reveal their own bids without any external interference. A sealed bid auction was conducted to maintain anonymity. The second price auction was selected since it was relatively easy to explain and be understood by the participants, hence making the bidding process more transparent.

An effort-based payment mechanism was chosen because the time frame of this project was too short for accurate output based (*i.e.* level of sedimentation reduced) performance payments. Inaccurate measurement of environmental service outcome would bias the performance achieved by the farmers and at the end, could cause any disappointment both from providers and buyers. Table 5.3 summarises the design characteristics of the auction.

To provide an incentive for truthful cost revelation, a uniform price rule was used, where the final contract price equals the lowest rejected offer price. Under this uniform price rule, bidders who bid above their true values cannot benefit from overbidding. This is because the price is set by the lowest rejected bid, and bidders risk losing the contract at a price they would have been willing to accept. Bidders who bid below their true value increase the likelihood of winning a contract at a price below their minimum acceptable price. Thus, all bidders' best (weakly dominant) strategy is to bid their true WTA. They can do no better, and sometimes worse, by misrepresenting their WTA. In contrast, discriminative price procurement auctions, where winning bidders receive a contract price equal to their own bid (Stoneham et al. 2003), or under a uniform price rule where the price is set by the last accepted offer, bidders have strategic incentives to inflate their bids to levels above their true WTA. Furthermore, Alix-Garcia et al (2003) show that uniform pricing may be more equitable, while discriminatory pricing is more cost-effective.

In game theory, a reserve price is the maximum acceptable bid²³. For this auction, a reserve price was preset, but was not announced since the announcement of reserve prices can influence the bidding strategy (Latacz-Lohmann and Schilizzi 2005). However, the bidders can also implicitly interpret information in their winning bids as reserve prices in multiple round auctions. To avoid bidder learning between preparatory bidding rounds, only the winning ID numbers were announced, and the total conservation budget was not revealed.

²³ Shor, Michael. "Reverse Price" Dictionary of Game Theory. Game Theory.net http://www.gametheory.net/dictionary/CitationInformation.html Web accessed: July 13, 2011

Table 5.3 Characteristics of reverse auction design

Characteristic	Implementation
Auction type	One-sided, sealed bid procurement auction
Bidding units	Willingness to accept (WTA)
Budget limit	Predetermined, concealed
Number of rounds	7 provisional, 1 binding
Announcement of provisional winners	By ID number
Bid timing	Simultaneous
Pricing rule	Uniform, lowest rejected price
Tie-breaking rule	Random in determining tied winners
Bidder number	Known, fixed
Activities contracted	Determined in advance

Source: Jack, Leimona and Ferraro (2008), Leimona et al (2009)

The conservation auction was carried out on consecutive days in two nearby villages in a single sub watershed. The villages were selected based on hydrological studies showing their contribution to sediment loads. A random sample of participants from the sub district population would have provided results more in keeping with the purposes of this study, but the interests and preferences of ICRAF to integrate its biophysical and socioeconomic research precluded this approach.

The primary occupation in the two villages is coffee farming, most of which takes place on small, individually owned plots that are not subject to any land use regulations. The auction was limited to owners of private coffee plots, and excluded plots on state forest lands which are subject to other regulations. One village comprised 55 households, 53 of which owned private agricultural land. Of these, five rented or sharecropped their land, leaving 48 eligible households, all of which participated in the auction. In the other village, 55 of the 87 households owned private agricultural land. Of these, 20 rented or sharecropped their land. Thus 35 households were eligible, and 34 participated in the auction. To ensure that participants understood the contract requirements, all participating farmers attended field training. The theory and practice of erosion control management techniques were presented, and site visits were made to adjacent villages where erosion control management was already in place.

Farmers, each designated with an identification number, submitted sealed bids representing their per hectare price for accepting a conservation contract. They had to reveal an average willingness-to-accept per hectare, rather than a different price for each hectare of their property because we believed farmers would have found varying prices per hectare confusing and because uniform-price auctions in which bidders bid multiple units are not necessarily incentive-compatible (Ausubel, Cramton, and University of Maryland at College Park. Dept. of 1996). Farmers were informed that payments would be made in three instalments, with the second two conditional upon verification of compliance. The multi-instalment payment plan provided incentives for compliance for the duration of the contract, which mitigated valuation problems associated with moral hazard (*i.e.* lowering bids because of the expectation of lax enforcement). In addition, the farmers expressed a preference for periodic payments during focus group discussions, likely due to a lack of access to credit markets. As the primary

purpose of the auction was to accurately estimate supply curves (rather than to maximise the conservation benefits per dollar spent), plots were not ranked by their erosion mitigation potential. Farmers were aware that enrolment decisions were based solely on their bid price per hectare. Contracts were treated as discrete (*i.e.* either all or none of plot was contracted), though contracting could also have treated hectares as the discrete unit.

In each of the two villages, the auction lasted 2-3 hours, during which the participants heard the contract described, received instructions about the auction, and submitted their bids. Following Cummings *et al.* (2004), the auction was designed with several provisional rounds preceding the final allocation round. After each provisional round, the bidder identification numbers of provisional winners were announced. No price information was provided between rounds and participants were not allowed to converse. Bids were revised and re-submitted for each round, a process designed to increase familiarity with the mechanism (Cummings, Holt, and Laury 2004). Participants were informed of the number of provisional rounds in advance to ensure that final round bids were based solely on WTA and not subjective expectations about the number of rounds. Jack (2009) noted that the multiple familiarisation rounds in Sumberjaya auction resulted in reduced bid inflation, thus allowing a larger land area to be enrolled – or in other words, increases the efficiency of the auction.

The contractual arrangements between the two sites were different. At Site 1, two farmer groups (one from each *talang*) signed the contracts. The members arranged working in rotation, shifting from one plot to another until all the contracted activities were finalised. At Site 2, farmers signed individual contracts with ICRAF. In other words, there were two group contracts at Site 1, and 15 individual contracts at Site 2.

5.4.2 Auction outcomes and environmental impacts

Of the 82 auction participants bidding on 70 ha, 34 participants received contracts for soil conservation activities on a total of 25 ha at an average price of USD 171.70 (1 USD = 9000 IDR) (Table 5.4). The total budget of around USD 4 450 was combined with the uniform pricing rule to determine the contract price of USD 177.78/ha in the first village and USD 166.67/ha in the second village.

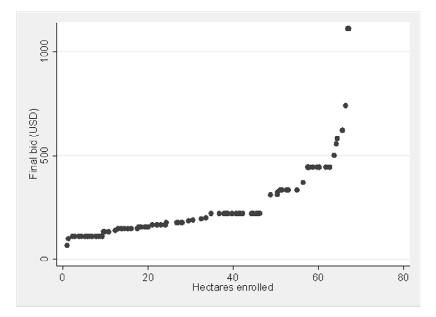
Number of participants	82
Number of contracts awarded	34
Number of hectares bid	70
Number of hectares contracted	25
Contract price per hectare	171.70
Mean bid per hectare	263.14
Median bid per hectare	181.67
Minimum bid per hectare	66.67
Maximum bid per hectare	2 777.78
Standard deviation	344.91

Table 5.4 Summary statistics of the reverse auction (USD per hectare)

Source: Jack, Leimona and Ferraro (2008)

Just over one additional hectare of conservation investment would have been purchased if participants were paid their own bid (*i.e.* discriminative-price auction). However, as explained above, bid inflation under a discriminative-price rule would reduce these gains. In the following discussion, we did not consider a single high outlier bid.

Figure 5.2 presents the aggregate supply curve from the two villages, *i.e.* describing the number of hectares enrolled in the program for any given price. It follows an exponential distribution with increasing marginal costs. Note that this supply curve represents short-run costs as estimated by the participants, which may change as participants learn more about the contract or the contractor. Measuring a supply curve in terms of erosion abated would be preferred over the proxy measure of hectares under soil erosion mitigation activities. Most conservation payment initiatives, including this study, measure performance by land use activities rather than actual services supplied, because of monitoring difficulties and the risk burden for landholders (Wunder 2007).



Source: Jack, Leimona and Ferraro (2008)

Figure 5.2 Supply curve resulting from reverse auction

5.4.3 Efficiency Gains from the Auction

To assess the efficiency of the auction, alternative methods were used to estimate the costs of the contracts prior to the auction. Labour costs were expected to comprise the primary investments needed for the contract. Labour cost information was thus elicited using two approaches. First, during focus groups, farmers were asked to estimate the labour requirements of the contract. Estimates were based on wages, number of hired workers and number of work days. The average costs approximated by the farmers were USD 300 per hectare, including forgone wages from the farmer's own labour investment. Second, cost information was collected as part of a household survey, asking about time investments for past implementation of soil conservation activities. The estimates based on retrospective calculations were slightly lower, around USD 225.

The cost estimates based on labour investments are 30 to 75% higher than the auction price of USD 171.70 per hectare, and 24 to 65% higher than the median bid. Based on estimated labour costs, 14.8 to 19.8 hectares of contracts could have been enrolled under the available budget, as opposed to the 25 hectares actually purchased under the auction (26% to 69% more). On the other hand, the mean bid price was between the two estimates based on labour costs, suggesting that these methods may have been fairly accurate in estimating mean values. This outcome does not indicate that the labour cost estimates were inaccurate, simply that they provided incomplete measures of farmers' WTA.

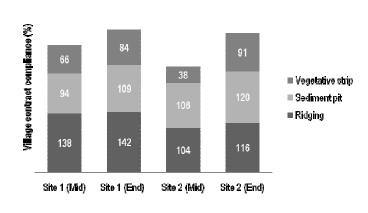
5.4.4 Contract monitoring

The research team conducted two qualitative (third and ninth month of contract signing) and quantitative (sixth and twelfth month of the contract signing) monitoring activities in the field. The qualitative monitoring obtained information on the contract implementation using open-ended questions. The enumerators checked the general quality of the conservation structure and asked farmers whether or not they had any difficulties in implementing their contacts. During quantitative monitoring, enumerators measured the size of sediment pits and observed the quality of the ridging and grass strips. They also surveyed social interactions among farmers and other conservation structures that were not required by the contract, such as water drainage and terracing. This monitoring involved two external evaluators from the District Forestry Service who independently gave scores to the farmers' accomplishments. The head of the village accompanied the team as a witness to fair evaluation. Farmers who were not able to accomplish at least 50% of the contracted activities had to give up and could not continue their contracts. At the final monitoring, the implementing agency paid the remaining fund to farmers who had accomplished at least 80% of the contracted activities.

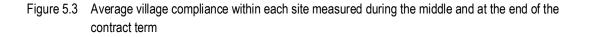
The mid-term monitoring revealed that most farmers successfully completed their obligations. Figure 5.3 shows the average compliance for Site 1 and 2 at the six month quantitative assessment and at the end of the contract. Only one contract was terminated early; a farmer from Site 2 only achieved 4% of the required activities after six months. The exit interview revealed that the main reason for such performance was the higher opportunity cost for getting other side jobs than the contract value.ⁱ

After one-year of contract implementation, again most of the farmers showed good progress in implementing their contracts. Farmers constructed ridgings and sediment pits over and above the demands of the contract, but they lagged behind in planting the vegetative strips. Farmers also practiced other conservation techniques such as the building of terracing and drainage that could optimally support the contracted conservation efforts. All farmers constructed terracing, which could be done simultaneously with ridging and half built drainage systems.

The successful completion of planting vegetative strips was found to be influenced by other farm priorities. For example, in Talang Kuningan, Site 1, planting was successful, partly because they used it as extra fodder for their livestock (goats). However, in Talang Harapan, Site 1, the absence of livestock removed this extra incentive and less effort was put into planting vegetative strips. This highlights how conservation measures are especially successful when they are mutually advantageous for the landholders.



Source: Leimona et al (2009)



In summary, 19 out of 34 farmers successfully accomplished the contract requirements (*i.e.* 55% across the two sites). Fourteen farmers did not pass the final evaluation and one farmer failed during the mid-term evaluation. Most of them failed in planting the grass strips although many of them constructed both ridging and sediment pits, even exceeding the contractual agreement. We decided that for the final decision, the percentage of accomplishment would not be calculated cumulatively. We did not add up all the percentages but evaluated these individually. Thus, farmers who failed one of the contracted components were not eligible for the final payment. Although the rate of accomplishment could be categorised as low, we could not conclude that the overall conservation effort was not successful. Table 5.5 shows that the rate of accomplishment was greater than 80% for all contracted techniques: ridging (128%), sediment pits (114%), and grass strip (88%).

Table 5.5 Rate of cor	ntract accomplishment
-----------------------	-----------------------

	Total number of farmers	Number of failed farmers	Rate of success (%)
Site 1	19	10	47
Talang Kuningan	9	0	100
Talang Harapan	10	10	0
Site 2	15	6	67
Wanasari I	10	4	70
Talang Anyar	5	2	60

Source: Leimona et al (2009)

Each *talang* (sub-villages) across the two sites had different rates of success in accomplishing their contracts. At Site 1, all farmers (100%) in Talang Kuningan fulfilled their contractual agreement,

while in Talang Harapan, no farmer received the final payment. The rate of success at Site 2 was higher (67%) and well distributed at each *talang* compared to Site 1, with a 47% rate of success. The different contractual arrangements and institutions are likely to have influenced the rate of success of each *talang*.

An exit interview was conducted to examine the underlying motivations for contract performance. Most of the Talang Harapan farmers, where group contracts were issued, cited the lack of leadership and poor coordination as the major reasons why their group was not motivated in performing well. The field assistant observed that the group did not choose the leader voluntarily, and the group leader was not an active community member. Farmers also cited time constraints as a factor, due to other activities, such as harvesting coffee, working in the rice field and other gardens, engaging as daily labourers, and renting motor bikes. Unsuitable weather was another factor. In reality, many other farmers could easily find grass and accomplish fully the conservation activities with the current weather. However, most of them felt that they could not accomplish the contract at the sixth month as this coincided with the coffee harvesting period. Some of the farmers also assumed that receiving a low score during the mid-term evaluation could influence the final result, hence lowering their motivation to complete the contract.

The farmers suggested some improvements to increase the conservation program's rate of success. At least six farmers proposed having individual contracts rather than group contracts because weak coordination among members could make the whole group fail. Some contract components should be more flexible, they said. Most of them agreed that there should be sanction and that the current sanction was suitable. None of the farmers had problems with the design of the auction and the contractual agreement. Subsequent analysis showed that there was no significant difference in conservation awareness level, understanding on the auction design (rules, complexity), information quality and level of satisfaction between farmers who complied fully with the contract and those who did not.

5.4.5 Design Factors: Farmers' Understanding of Auction Design and the Auction Aftermath

A post-auction interview revealed that most farmers understood the rules when implementing the conservation auction (Table 5.6). Three farmers out of 48 (4 percent) did not understand the rules and all of them lost. About 32 percent of the farmers, both winning and losing, understood the rules very well. Most farmers were satisfied with the completeness of information provided by the facilitators when implementing the auction. The participants found it relatively easy to understand the rules for implementing the auction and for deciding the winners. The wining farmers interpreted the rules more easily compared to the losing ones. Most farmers thought that the auction process and the determination of the winner had been conducted fairly (88 percent). The farmers who felt that the auction was unfair mostly lost. Most farmers (78 percent) were fully aware that competition was taking place the auction participants in order to win the contract and that the budget of auctioneer was limited.

Variable	Frequency	Frequency	Total
	Non-contracted (N=48)	Contracted (N=34)	
Understanding of the auction rules			
Not understand at all	3 (0.06)	0 (0.00)	3
Moderately understand	16 (0.33)	8 (0.24)	24
Quite understand	11 (0.23)	12 (0.35)	23
Understand	3 (0.06)	3 (0.09)	6
Understand very well	15 (0.31)	11 (0.32)	26
Complexity of the auction rules			
Very difficult	2 (0.04)	1 (0.03)	3
Quite difficult	17 (0.35)	14 (0.41)	31
Quite easy	7 (0.15)	10 (0.29)	17
Easy	18 (0.38)	7 (0.21)	25
Very easy	4 (0.08)	2 (0.06)	6
Fairness of the auction implementation			
Not fair	7 (0.15)	3 (0.09)	10
Fair	41 (0.85)	31 (0.91)	72
Awareness of competition among participants			
Not aware	10 (0.21)	9 (0.26)	19
Aware	38 (0.79)	25 (0.74)	64
Contract value received			
Too low	19 (0.40)	5 (0.15)	24
Not too low	17 (0.35)	17 (0.50)	34
Moderate	12 (0.25)	12 (0.35)	24
High	-	-	-
Too high	-	-	-
Willingness to change the offer			
Yes	12 (0.25)	12 (0.35)	24
No	36 (0.75)	22 (0.65)	58

Table 5.6 Descriptive analysis of post-auction technical factors

Note: proportion in parenthesis

As predicted, about 40 percent of the losing farmers considered the contract value per hectare to be too low. About 70 percent of all participants found that the value was either not too low or moderate. The median appropriate total amount of contract value per hectare according to interviewed farmers was USD 246 (Rp. 2,000,000) or about 12.5 percent higher than the cut-off price. Most of them would be likely to change their previous bid if they had another chance to offer a new bid. From the follow-up interview, however, we found that 32 percent of farmers wanted to change their previous bids, 28

percent of farmers would decrease their offer and the remaining 40 percent of farmers would increase their offers. A statistical test revealed that the average final bid as the result of the auction differed to the mean of the appropriate amount of contract value in the participants' opinion after the auction (Table 5.7). The overall value proposed after the auction was higher.

The bidders' (farmers') learning process is influenced by the number of wins from previous rounds as well as farmers' perceptions of auction design factors. Data from the multiple bids submitted by each individual allows insights into farmers' understanding of the auction and learning across the multiple bidding rounds. Jack (2009) provides an analysis of the learning observed in the auction using the adjustments of bids between rounds as an indicator of learning and finds that individuals are responsive to previous round outcomes and rejects a simulated null hypothesis of random bidding. The data suggests that individuals do use the trial rounds to learn how to bid, but conclusions about whether they learn about the auction structure itself or about the value of the contract remain unclear.

Table 5.7	Contract value	per hectare offered by	y farmers after auction

Variable	Mean	Standard Deviation	Minimum	Maximum	P-value
Appropriate total amount of contract value per hectare	246	120	161	753	0.0000***
N: 80 individuals					

N: 80 individuals Note: *p<.15, **p<.10, ***p<.05

We used the framework of bid adjustments during the trial as a proxy way of learning (Jack 2009) to further investigate farmer responses about understanding the auction process (Table 5.8). The independent variable was *bid adjustment for each respondent at each round* and the dependent variables were parameters representing farmers' perceptions of design factors such as *understanding of auction rules, easiness of the rules, fairness of the auction process* and *awareness of competition between participants*. We found that farmers who stated that they "understand" the auction rules had reliable different mean of bid adjustments compared to the average mean of bid adjustment of farmers who stated "not understand at all", "moderately understand", and "quite understand". Farmers who thought that the auction rules were very difficult or difficult (level 1 and level 2). We analyzed the mean bid adjustments of farmers who were not aware of competition. The latter had a lower mean of bid adjustment.

Variables	Coefficient	Standard error	P-value
Understanding of the auction rules			
Not understand at all	-		-
Moderately understand	-0.1077	0.06	0.09**
Quite understand	-0.0262	0.05	0.57
Understand	-0.1035	0.05	0.03***
Very understand	-0.0121	0.05	0.80
Easiness of the rules			
Very difficult	-	-	-
Difficult	-0.0019	0.07	0.98
Quite easy	-0.0856	0.04	0.04***
Easy	0.0112	0.05	0.82
Very easy	0.0191	0.05	0.70
Fairness of the auction implementation			
Not fair	-	-	-
Fair	0.0054	0.04	0.90
Awareness of competition between participants			
Not aware	-	-	-
Aware	-0.0604	0.04	0.14*
Number of observation = 492			
Number of groups = 82			
Wald chi-square(12) = 49.94			
Prob > chi-square = 0.00			
Note: *p<.15, **p<.10, ***p<.05			

Table 5.8 Farmers' understanding of auction design

5.4.6 Social relationship factors: impact on communities

As far as social conditions and interaction among community members was concerned, the auction participants experienced slightly significant changes (Table 5.9). There was a statistically significant 5-percent difference between the non-contracted and contracted farmers when evaluating the relationship between winners and losers. Non-contracted and contracted farmers had an almost similar perspective on interpersonal relationships among the community in the *talang* after the auction. The impact on information exchange between farmers was statistically significant at 10 percent. The contracted farmers gave better evaluation of the social impacts of the auction and of conservation contract activities compared to the non-contracted farmers.

Variable	Frequency	Frequency	Fisher's exact tes
	Non-contracted (N=48)	Contracted (N=34)	P-value
Impact on relationships between winners and losers			0.143*
Very bad	0 (0.00)	0 (0.00)	_
Bad	5 (0.10)	6 (0.18)	
Quite good	17 (0.35)	9 (0.26)	
Good	21 (0.44)	19 (0.56	
Very good	5 (0.10)	0 (0.00)	
Impact on general interpersonal relationships among the community			0.175
Very bad	0 (0.00)	0 (0.00)	
Bad	3 (0.06)	2 (0.06)	_
Quite good	18 (0.38)	13 (0.38)	
Good	21 (0.44)	19 (0.56)	
Very good	6 (0.13)	0 (0.00)	
Impact on information exchange between farmers			0.055**
Very bad	1 (0.02)	0 (0.00)	
Bad	7 (0.15)	0 (0.00)	_
Quite good	19 (0.40)	17 (0.50)	
Good	13 (0.27)	14 (0.41)	
Very good	8 (0.17)	3 (0.09)	

Table 5.9 Perspective of non-contracted and contracted farmers on social impacts

Note: proportion in parenthesis

5.4.7 Environmental perception factors: awareness of conservation and rate of accomplishment

There were no significant differences between contracted and non-contracted farmers of their awareness and willingness to implement soil and water conservation on their land (Table 5.10). Some farmers expressed the view (via interviews) that enthusiasm amongst farmers for conserving the environment and for land conservation practices improved after the training, meeting and auction process.

Variable	Frequency Non-contracted (N=48)	Frequency Contracted (N=34)	Fisher's exact test P-value	
Awareness of soil and water conservation			0.188	
Very bad	0 (0.00)	0 (0.00)	-	
Bad	2 (0.04)	1 (0.03)	_	
Quite good	30 (0.63)	16 (0.47)	_	
Good	7 (0.15)	12 (0.35)	_	
Very good	9 (0.19)	5 (0.15)	_	
Willingness to implement soil and water conservation			0.340 (0.509)	
No	2 (0.04)	0 (0.00)	-	
Yes	46 (0.96)	34 (1.00)	_	

Table 5.10	Perspective or	n environmental	impacts from	non-contracted	and contracted farmers	
------------	----------------	-----------------	--------------	----------------	------------------------	--

Note: results from 2-sided Fisher's exact test are in parenthesis. The others are calculated from 1-sided Fisher's exact test. For the frequency column, proportion is in parenthesis

5.5. Discussion and Conclusions

Based on the outcomes from the laboratory and field experiments as well as theoretical considerations, the design of this pilot auction was a sealed bid auction with budget constraints, random tie rule, uniform pricing rule, minimised collusion, announced ID numbers of provision winners and announced number of rounds. The auction followed a fairly standard format, with a single buyer and multiple sellers submitting sealed bids representing their WTA the soil conservation contract for their plot. Bids were assessed according to a per hectare price and the cut-off price was determined by a pre-set budget constraint.

The auction for the PES programme in Indonesia was designed using a uniform price rule for fairness reasons. The literature on auction design finds that uniform pricing is more likely to reveal farmers' true opportunity cost because bidders only determine the chance of winning. However, uniform pricing is relatively less cost-effective compared to the discriminative price rule.

The auction was a multiple round consisting of eight rounds with the last binding round. The benefit of multiple rounds was that farmers learned from the rounds of the auction. However, the announced last round may introduce forms of strategic behaviour. Concealing the number of rounds will give

participants higher uncertainty because they have their own subjective probability distribution about the chance of the last round. By announcing the last round, the benefits from farmers' learning on the previous round and the advantages of a one-shot auction for the last round were combined.

The rate of accomplishment at the final monitoring was moderate. The reasons for this were various, ranging from lack of leadership and coordination among farmer group members, difficulty in finding grass seedlings to accomplish the contract, and coincidence with coffee harvesting time. In this specific case, private contract tends to be more successful compared to collective contract when leadership is lacking or "champion" among the community members does not exist. Institutional aspects and contract flexibility might influence the accomplishment of conservation efforts. Analysis showed that there were no significant differences in level of understanding, complexity, and competitiveness and conservation awareness between compliant and non-compliant farmers.

A limitation of this study is that all units of the pilot site were treated as homogeneous, with respect to their contribution to erosion and downstream sedimentation. These sites' contribution to environmental services is also heterogeneous, related to hydrological and geophysical factors that are unlikely to be correlated with cost. The emphasis of this pilot auction was to assess the feasibility of the auction approach in a developing country context and to obtain an understanding of farmers WTA and the drivers thereof. A scoring rule giving higher values to plots that contribute more to downstream problems is preferable. For instance, plots located on steeper slopes and closer to rivers and streams could be assigned higher values so as to enhance the cost effectiveness of a larger scale auction. The simplifications in this pilot auction were deemed appropriate for the research and valuation intentions of the study. For a larger scale allocation auction, modifications such as using supply curve information resulting from this procurement auction would be more appropriate. Such valuation information provides a reasonable platform for designing a scaled up fixed payment scheme, including differential rates and eligibility rules necessary for targeting participants.

The design of an experimental auction should fit the purpose of overall objectives of a conservation program. In this case, the challenge was to design and administer a fair auction for farmers with low formal education, prone to social conflicts, and influenced by power structures within their community.

6. The livelihood impacts of incentive payments for watershed management in West Java, Indonesia

The case study presented in this chapter is located in Cidanau Indonesia, a watershed for supplying domestic and industrial water needs of Banten Province, Java Island, Indonesia. This paper describes the process of initiating the PES scheme and its design, and reviews the impacts of the five year scheme on local livelihoods. We assessed these impacts through a series of focus group discussions with the participants and non-participants and interviews with implementing agencies. The Cidanau PES scheme has impacted the livelihood of PES participants and non-participants. Benefits were mostly non-financial: expanded social networks with external stakeholders; knowledge and capacity of the community; and small-scale public infrastructure investments.

This chapter is published as Leimona, B., Pasha, R., Rahadian, N., 2010. The livelihood impacts of incentive payments for watershed management in West Java, Indonesia. In: Tacconi, L., Mahanty, S., Suich, H. (Eds.), Livelihoods in the REDD?: Payments for Environmental Services, Forest Conservation and Climate Change. Edward Elgar, Cheltenham.

6.1. Introduction

Payment for environmental services (PES) is now quite a well-recognized approach in Asia. Interest and investment from international donors has enabled the testing of different PES mechanisms over the last decade, particularly focusing on watershed protection and carbon sequestration. With the exception of China and Vietnam, where the schemes are state-run, schemes in Asia are generally small scale community-level projects.

The case study presented in this chapter is located in Cidanau, Indonesia. The Cidanau watershed is one of the most important watersheds for supplying domestic and industrial water needs of Banten Province, Java Island, Indonesia. The watershed covers 22,260 ha located between two regencies: Serang and Padeglang and their six sub-districts. The Cidanau watershed also has a special role in biodiversity protection. In the base of the bowl-shaped Cidanau watershed lays the Rawa Danau Reserve – a 4,200 hectare nature reserve which contains the only remaining lowland swamp forest in Java with 131 endemic species. The Reserve is important in the hydrological process too, as the reservoir for Cidanau River, with its tributaries flowing into the Sunda strait.

The Cidanau project was initiated by a multi-stakeholder watershed forum – *Forum Komunikasi DAS Cidanau* (FKDC)²⁴ and facilitated by the Rekonvasi Bhumi and the Institute for Social and Economic Research, Education & Information (LP3ES) – both Indonesian non government organizations (NGOs). In the beginning, the aim of the PES scheme was to slow down the environmental degradation of the Rawa Danau Reserve and the watershed around it. The PES scheme in Cidanau officially started in 2004 when a state-owned water company – the Krakatau Tirta Industri and the FKDC, representing the upstream farmers, signed a contract to conserve the watershed.

This paper describes the process of initiating the PES scheme and its design, and reviews the impacts of the five year scheme on local livelihoods. We assessed these impacts through a series of focus group discussions with the participants and non-participants and interviews with implementing agencies.

6.2. Methods

We collected qualitative data from three villages in the Cidanau Watershed (Citaman, Cikumbuen and Kadu Agung). In each village, we held two focus group discussions (FGD) for participants and two FGDs for non-participants. All the PES participants joined the discussion and for the non-participants, we contacted village leaders who organized available household representatives to join the FGD. The non-participants were 30 households in each village. In total, the FGD participants involved to 113 participants and 90 non-participants (Table 6.1).

²⁴ The sixty-four members of this forum are upstream and downstream stakeholders. The upstream stakeholders include farmer groups, government of Serang district, the Serang legislative body, provincial agriculture services (provincial and district forestry and environment), provincial and district planning agencies (BAPPEDA), provincial human capacity and development agency, provincial human settlement and regional infrastructure services and a nongovernment organization (NGO). Downstream stakeholders include representatives of the PT Krakatau Tirta Industry (KTI) (a private water company), government and legislative body of Cilegon district, agriculture services and urban water users. This body was later to become the primary coordination mechanism for PES.

Village	Participating household	Percentage of total participating household	Non-participant household	Percentage of total non- participating household	Total household in each village
Cikumbuen	32	100%	30	18%	203
Citaman	43	100%	30	18%	210
Kadu Agung	38	100%	30	8%	414
Total	113		90		

Table 6.1 The sample of FGD participants

The facilitators guided the FGD through a series of questions on the impact of PES by comparing three time-periods: before the year 2000 (a landmark year covering the period of 1998- 2000 remembered by communities because it marked the beginning of political reforms and economic crisis), between 2000 and 2004, and after signing a PES contract (2005–present). The livelihood impacts were discussed in terms of the five asset types covered in the Sustainable Livelihood Framework: financial, human, social, physical and natural. For each asset category, we asked the participants as a group to identify relevant impacts (Table 6.2), and to collectively rank them according to their relative importance. For example, under financial assets, groups listed all sources of income during each era. The most important ten sources were then ranked, and paper dots were used by the facilitators to describe the relative percentage that each income source contributed to the overall household income. Some impacts, such as trust and social capital, required further discussion to clarify their meaning

In addition to the FGDs a one day workshop was held involving FKDC members, local government and the Krakatau Tirta Industry (KTI) company. We followed this up with some informal interviews to clarify any conflicting or unclear data from the workshop. In analysing livelihood impacts, the data are limited to the results from the FGDs and stakeholder interviews, as there has been no detailed quantitative analysis so far of household level livelihood impacts in Cidanau.

Capital	Type of information discussed	
Financial Sources of income over the three periods		
Human	What (if any) capacity/skills/knowledge were gained through the scheme?	
Social	What was the nature and degree of trust with other stakeholders during the three periods?	
	What norms or standards of behavior did the community set itself in connection with the scheme (e.g. sanctions etc)?	
	What were community's networks like during the three periods?	
Natural	What benefits did they gain from the watershed and its protection?	
Physical	Had any investments been made as a result of the scheme (e.g. infrastructure)?	

Table 6.2 The livelihood issues discussed in focus groups

6.3. The design of PES scheme

6.3.1 The environmental problems in Cidanau

The Cidanau watershed has been experiencing rapid change in land cover for almost two decades as forest is converted for agriculture due to population increase and a high dependence on farming.²⁵ The number of people living and farming illegally in the upstream protected area increased from around 600 in the late 1990s to an estimated 1,500 in 2007. This period has also seen the conversion of conservation forest to rice fields and other crops. In addition, the Rawa Danau reserve has experienced intensive encroachment and associated decreases in flora and fauna diversity. In 2000, about 20 percent of the Rawa Danau natural reserve area has been encroached (Darmawan, Tsuyuki, and Prasetyo 2005).

As noted earlier, this conversion of forest to farming land combined with unsustainable farming practices degrade the environmental services (ES) provided by the Cidanau watershed. The Cidanau watershed is the only water supply for Cilegon housing and industrial area and also for approximately 100 industries that operate around it. The main problems experienced by the water consumers (the ES beneficiaries) of Cidanau watershed are shortage of water in the dry season and water quality degradation due to pollution and high sedimentation (Adi 2003; Munawir and Vermeulen 2007; Budhi, Kuswanto, and Muhammad 2008).

Fluctuating water flow and water quality are the most important problems in Cidanau. During the long dry season, the flow has been as low as 5 m³/s, especially in 1987 and 1991. The average discharge is 12.5 m/s, fluctuating from annual minimum of 1.2 m/s in dry season (August) to an annual maximum of 44 m/s in the rainy season. In addition to the fluctuating water flow problem, intensive use of fertilizer and agricultural chemicals, and the process of burning paddy husk reduce the quality of Cidanau's water. Remote sensing observation indicates that about 71 percent of the watershed is prone to degradation with the rate of erosion above 35.22 ton/hectare/year. The sedimentation narrows water channels and swallows reservoirs and contributes to the reduction of water supply and quality from the Cidanau catchment.

6.3.2 PES as one initiative to rehabilitate the Cidanau watershed

The numerous efforts that have been made to overcome the watershed problems in the Cidanau have had limited success. These include a transmigration program for the communities living in the Rawa Danau area, reforestation and land rehabilitation activities. Key issues in the failure of past efforts include lack of consultation and joint planning between key stakeholders, and lack of attention to social outcomes.

Failures of these previous efforts at watershed management in Cidanau triggered a group of people concerned about the degradation of Rawa Danau to establish the FKDC in 1998. The forum tried to increase awareness among the public and the local government to environmental problems and integrated watershed management by conducting seminars and discussions. This forum received

 $^{^{25}}$ The land cover of the Cidanau watershed is mostly dominated by agriculture lands (71%): mixed farming (36.7%) and rice fields (34.4%) and the remaining 18.5% and 8.4% is forest and swamp forest (Adi, 2003).

recognition from the newly established Banten provincial government²⁶ and gained legal status through a Governors Decree in 2002.

The concept of payment for watershed services in Cidanau was introduced by international organizations, such as *Deutsche Gesellschaft für Technische Zusammenarbeit* (German Technical Cooperation, GTZ), the World Agroforestry Centre (ICRAF) and International Institute for Environment and Development (IIED) in 2002. A member of Rekonvasi Bhumi (a local NGO) visited Costa Rica to see the implementation of a PES program funded by GTZ. The conditionality aspect, the involvement of multiple stakeholders in watershed management and the innovative nature of the Costa Rican PES scheme stimulated their interest to trial such a scheme in Cidanau. In 2004, the FKDC invited the PT Krakatau Tirta Industry (PT KTI) to join this scheme and started facilitating negotiation between private land owners in the upper watershed and the company.

6.3.3 The stakeholders, their roles and responsibilities

The PES scheme involves many stakeholders, including farmer groups, downstream companies, government officers from district, provincial and national levels, supporting NGOs and universities (Table 6.3).

Role	Stakeholders	
ES Providers	Four upstream farmer Groups from Cidanau (Citaman, Cibojong, Kadu Agung villages).	
ES Buyers	Current single buyer: PT KTI	
	Potential buyers: other companies in Cilegon such as PDAM (state-owned water company), Krakatau Steel, Ronn & Hass, PT Pelindo, PT Politrima, Chandra Asri, Bakrie Group.	
ES Intermediaries	Forum Komunikasi Cidanau (FKDC) – a multi stakeholder forum.	
Policy makers	District government and legislative officers of Serang (upstream) and Cilegon (downstream)	
	Provincial government and legislative officers of Banten	
	National watershed management body coordinated by the Ministry of Forestry	
Main supporting NGO	Rekonvasi Bhumi, LP3ES	
Main supporting university	Bogor Agricultural University	
Main supporting international agencies	ICRAF, IIED, GTZ	

Table 6.3 The stakeholders involved in the PES scheme

6.3.4 The sellers of the environmental service

In total, 142 farmers were involved in the PES scheme: 43 from Citaman, 29 from Cibojong, 38 farmers in Kadu Agung, and 32 in Cikumbuen (Table 6.4). Participating villages were selected

²⁶ Banten was a district in West Java Province before 2000 and became a new province in 2000.

according to the mapping of critical land by the local government (e.g. steep slopes and erosion-prone soil) and participating farmers at each village were selected by considering their involvement in farmer groups and private ownership. Aside from land ownership, no other socio-economic criteria were considered as the intermediary felt there was relatively equal wealth distribution and landownership rates among the communities, with the typical land of each household being between 0.2–0.5 hectares.

Village	Number of farmers	Starting year
Cikumbuen	32	2007
Citaman	43	2005
Kadu Agung	38	2007
Cibojong	29	2005
		(ended after 2 years)
Total	142	

Table 6.4 Farmers involved in the PES scheme

6.3.5 The buyer of the environmental service

KTI – the only authorized company managing water from the Cidanau watershed – is the only buyer in the current PES scheme. The water from upstream flows through a 28 kilometre pipe to the water treatment reservoir. KTI initially used this clean water for its steel industry operations. Recently, this company has also been supplying about 80 per cent of the water needs of 120 companies at Cilegon, such as PDAM (a state-owned company that supplies drinking water, which purchases the water at a subsidized price), and Indonesia Power Company, which supplies electricity to Java and Bali. This highlights the importance of the Cidanau watershed for industrial activities. KTI clarified that the initial source of funds for the PES scheme came from the operational budget of the company, and PES funding was drawn from corporate social responsibility funds.²⁷ The company's staff remarked that the motivation for engagement in PES was to support conservation efforts in the Cidanau watershed, rather than securing access to clean water for the production process. The company's staff mentioned that the government was the one responsible for the maintenance of the constant flow of water.

6.3.6 The intermediary for the environmental service

FKDC's role in the PES scheme is to manage funds, to facilitate contracts with farmer groups, and to monitor and verify rehabilitation activities. Their additional role is to raise awareness of payment for environmental services amongst other potential buyers in Cilegon industrial area. FKDC added an ad hoc team within its structure in 2005 to specifically facilitate the scheme. This ad hoc team consists of representatives of government institutions at the provincial and regency levels in Cidanau watershed area and an NGO.

²⁷ In Indonesia, a state-owned company must allocate 1% of net-benefit of state-owned companies for developing environmental programs with the communities. The legal basis of this scheme is the Letter of Ministry of State-owned Company Affairs about Corporate Social Responsibility Partnership Program (KEP-236/MBU/2003).

This team plays an intermediary role by (1) managing the payment of PES funds from the buyer to the farmers for their rehabilitation and conservation activities; (2) supporting planting activities on private farms involved in the PES project; (3) encouraging other potential buyers to join the scheme; and (4) advocating the integration of the PES scheme in the provincial and district governments' environmental management policy.

6.3.7 Setting the price for the environmental service

The price-setting process in Cidanau was based on negotiations between the buyer (KTI), the intermediary (FKDC) and the sellers (farmer groups). The agreed price was formalised in a Memorandum of Agreement between KTI and FKDC (represented by the Governor of Banten Province). After this agreement, the chair person of FKDC Ad Hoc team and farmers groups from Citaman and Cibojong made another agreement covering a total land area in two villages of 50 hectares. In 2007, the other two villages (Kadu Agung and Cikumbuen) joined the initiative, each with 25 hectares.

The annual rate set in the contract between the KTI and the FKDC was US\$ 350^{28} per hectare based on input costs, calculated according to funding levels provided in government tree-planting programs (land preparation, ground cover, seedlings, transport, fertilizers and labor) on state lands. The market value was established by referring to the cost per hectare of national forest rehabilitation program (GERHAN) coordinated by the national government. KTI made three payments within five years, and were subject to six percent tax. The total payment of the KTI to the FKDC was US\$ 35,000.00 for Phase 1: 2005–2007 and US\$ 40,000.00 for the following Phase 2: 2007–2009. The payment for the fifth year was to be renegotiated.

The Ad Hoc Team initially offered to farmers annual payments of US\$ 75 per hectare. The annual payments were agreed at US\$ 120 per hectare, provided that 500 trees per hectare were planted and plantings maintained. The FKDC scaled down the payment to farmers in order to cover all the five-year payment with the available four year fund from KTI or in other words, to provide a buffer in case KTI did not meet its obligations. They took this risk-management action because they still have to negotiate the fifth year payment in 2011. From the interview with the FKDC members, they plan either to involve new farmer groups in other villages or to extend the contract with the current farmers if the KTI disburses its third payment in 2011.

6.3.8 Payment allocation

Since it had a key role in the agreement and disbursement of payments to farmer groups, FKDC took responsibility for managing many of the transaction costs for buyers (

Table 6.5). FKDC members estimated that the transaction cost was around 14 percent of the annual payment, including the costs of capacity building activities, searching and contacting new buyers, information dissemination, and monitoring and verifying performance of agreements in the field.

Farmers used about 95 per cent of their initial payment to buy seedlings, plant and maintain the trees, and were left with around 5 per cent to spend on their own priorities, including investment in local business in their first year. Interviews indicate that the operational costs for the second year were 50

 $^{^{28}}$ 1 US\$ = Rp. 10,000

percent lower, and many farmers chose to invest the balance on their business. Figure 6.1 describes the actors involved in the scheme and their flow of payments and ES.

Table 6.5	Actual allocation of revenues by the FKDC in the first four years	s
-----------	---	---

Payment allocation	US\$	Fraction of total payment	
 Payment for the 100 hectare contracted farmer lands 95% for buying seedlings and planting; 5% for investing on local business. 	60,000	80%	
 Transaction cost 40% for conducting capacity building and searching more buyers (dissemination, publication, seminars, etc.) 27% for monitoring and verifying field activities; 33% for operational cost: 16% for paying personnel cost for five persons; 11% for organizing meetings; 6% for administration purposes; 	10,500	14%	
Tax	4,500	6%	
Total	75,000*	100%	

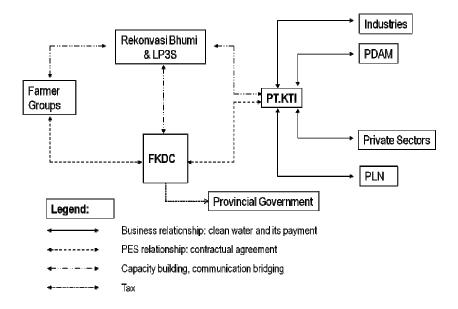
Note: This amount is the payment from KTI for Phase 1 and Phase 2 (4 years). KTI still has to transfer the remaining funds for the fifth year, as much as US\$100,000 contingent on current performance and will be transferred in 2010. The total commitment should be US\$175,000 (100 hectares x US\$350 per hectare x 5 year).

The contract between the FKDC and the farmer groups in four villages involves:

- 1. Yearly payment of US\$120 per hectare for five years, subject to satisfactory implementation of the rehabilitation works;
- 2. Implementation of rehabilitation activities, including planting and maintaining timber and fruit trees at a minimum of 500 trees per hectare and no cutting during the contract period;
- 3. Payment schedule distributed as follows:
 - 30 per cent on signing the contract;
 - 30 per cent after six month of implementation;
 - 40 per cent after one year of implementation.

All members of the first two farmer groups received their first payment in May 2005. Three months later, the FKDC commenced monitoring and requested records of tree planting on contracted lands. In Citaman, the Ad Hoc team found that 0.5 hectare was not being maintained as per agreement because the owner left the village for a new job. However, since the other members of the farmer group had accomplished the minimum requirement of the contract, the Ad Hoc team did not disqualify the group. The group decided to manage the 0.5 hectare land and charged the owner the operational costs of managing this land under the contract. The contract is a collective one. If a farmer breaks the rule, the Ad Hoc team will terminate the contract of all the members. The collective contract was chosen

over individual ones because they assumed that by applying the "sharing responsibility principle"²⁹, it can strengthen internal relationship and self-monitoring among group members.



Legend: FKDC = Forum Komunikasi DAS Cidanau (Communication Forum of Cidanau Watershed); PDAM = state-owned drinking water company; PLN = state-owned electricity company. Source: adapted from Budhi et al. (2008)

Figure 6.1 The PES scheme relationship and flows of services

6.3.9 Implementation problems

A number of issues associated with the PES scheme were raised in focus group discussions by FKDC members.

First, the FKDC found it difficult to communicate the unique characteristics of an incentive-based mechanism to other stakeholders, such as local government and buyers, because of their relative inexperience with the operation of such mechanisms Buyers often viewed the scheme as adding another layer to their operational costs and have, in many cases, used corporate social responsibility funds to cover the ES payment (which means it is accounted for as a promotional rather than an operational cost).

Second, lengthy negotiations were unavoidable given the number of stakeholders involved and since KTI was unwilling to pay directly the farmer groups. There were at least three stages of negotiation over two years. The first stage, to establish the main design elements, was between the Rekonvasi Bhumi and the Ad Hoc team of FKDC and took a period of eight months. The second negotiation period, to draft the contract, between the KTI and the Ad Hoc team lasted about six months. The third

²⁹ In Indonesian, the term is *tanggung renteng* literally meaning an individual failure will become collective failure.

negotiation phase, to develop contracts for payment amounts and conditionality, was between the Ad Hoc Team and farmer groups in the villages of Citaman and Cibojong.

Third, the FKDC members expected the communities to have a more active role in conserving the watershed rather than depending on the PES payment for any environmental conservation. There was confusion whether any formal regulation by provincial government could play an important role in targeting more ES buyers as well as an enabling policy environment with strong political support. They stated that such regulations were needed but did not have ideas about the contents of such regulations. Without the certainty of voluntary participation of additional buyers, FKDC was less able to encourage more sellers to engage in the scheme. Meanwhile, KTI demanded regulations obliging potential buyers to participate in the PES, having assumed that such regulations would optimize the role of additional buyers in conserving the watershed.

After 2 years of implementation, the Cibojong village did not achieve the target stipulated in the contract and the contract was terminated. A farmer cut the trees on about 0.14 ha of land, reporting that the trees had been stolen (an investigation later found out that one of his family members had cut the trees to buy a motorcycle). Procedurally, a report should have been made to the FKDC, together with a letter from the police department guaranteeing that they would not breach the contract further. However, this was not done, and the members assumed that the contract had been cancelled. Villagers continued to cut trees on the PES-contracted lands, based on their assumption that the scheme would not provide them any further payment. An interview conducted by the FKDC with the members revealed that most would have preferred to remain in the scheme. Therefore, the cancelling of the contract would likely have been avoided if the group had advised the members of the correct procedure following the initial (illegal) cutting of the trees.

6.4. The impacts of the PES scheme

6.4.1 The environment

A clear assessment of the environmental outcome of the scheme is not available yet. Although some data were presented earlier in this chapter on decreases in water quantity and quality in Cidanau, the actual link between the land use practices used to promote watershed protection and water supply are unclear. Also the scale of the current PES scheme may have been limited in its environmental impact given the size of the watershed. The monitoring system for the scheme relied on the accomplishment of contractually agreed land use practices as a proxy for environmental outcomes. FKDC members, particularly those from KTI, have visually observed that the water supply is relatively stable in 2008 but so far this has not been backed up by scientific evidence.

6.4.2 The livelihoods of the participants and non participants

Financial capital

According to focus group discussions (FGDs), the communities in Cidanau earn their income from the tree-crops – $melinjo^{30}$, coconut, robusta coffee, durian and clove – which represent the top six income

³⁰ A fruit native to Indonesia used for vegetable soup, or ground into flour and deep-fried as crackers

source, and further planting of these tree crops was supported through the PES scheme. The FGDs did not indicate significant changes in income sources between the periods before 2000, 2000-2005 and after the introduction of the PES in 2005 for both participants and non-participants (Table 6.6). Tree species were selected, on the basis of commodity prices and market demand, to enable participants to build their productive base of valuable tree crops.

Source of Income	After PES (2005- now)		Before PES (2000 -2005)		Before PES 2000)	(before
	Р	NP	Р	NP	Р	NP
Melinjo	26.67	28.33	23.33	31.67	15.00	16.67
Farming labor	15.00	15.00	0.00	8.33	0.00	13.33
Coconut	11.67	8.33	10.00	8.33	15.00	10.00
Clove	10.00	6.67	18.33	6.67	11.67	10.00
Coffee	10.00	10.00	15.00	10.00	16.67	18.33
Durian	6.67	3.33	13.33	8.33	23.33	11.67
Salak	5.00	8.33	5.00	5.00	3.33	0.00
Wood	5.00	6.67	8.33	0.00	0.00	0.00
Payment for ES	3.33	0.00	0.00	0.00	0.00	0.00
Banana	1.67	1.67	3.33	3.33	3.33	11.67
Сосоа	1.67	0.00	0.00	0.00	0.00	0.00
Petai	1.67	6.67	0.00	5.00	0.00	0.00
Cotton	1.67	0.00	3.33	1.67	5.00	1.67
Jengkol	0.00	0.00	0.00	0.00	5.00	0.00
Paddy	0.00	0.00	0.00	0.00	0.00	1.67
Upland paddy	0.00	1.67	0.00	5.00	1.67	0.00
Others (clove labor, livestock labor, motorbike renting, construction labor, trader)	0.00	3.33	0.00	6.67	0.00	5.00

Table 6.6 Household income sources (percentage)

Note: P for participants and NP for non participants

Indications are that the PES contract in Cidanau did not have a major impact on the livelihood options pursued by communities because of their existing reliance on tree crops as a primary income source before the scheme commenced. Some participants did mention, however, that they had lost income from wood harvesting and wanted the option of continuing with tree thinning on their contracted gardens. The income from the wood harvest could be as high as US\$200 annually, around 60 per cent higher than the value of the PES contract. Wood harvesting had previously contributed an estimated five to seven percent of household income for both participants and non-participants. Some forty types of commodities, including leaves, flowers, and fruits that are locally marketable.

The annual PES income of US\$120 per hectare contributed only around three percent to PES participants' household income. Only one group in Citaman regarded PES as a primary source of income. The rest considered PES income to be short term and not a primary livelihood source, although during the four year operation of the scheme the total payment might have exceed their income from selling fruits. Around half of the participants assumed that the PES contract could increase the price of their land, although most non-participants did not consider it likely that the land price would rise as a result of the PES scheme. No transaction on land allocated to the PES scheme has occurred, therefore there is no information about the impact on the value of land.

The PES scheme has stimulated local business, mostly because of additional business development support from NGOs and government agencies involved in the PES scheme. The facilitating NGO Rekonvasi Bhumi (together with the Serang Service Office of Industry, Trade and Cooperatives) has supported farmer groups with entrepreneurship and marketing training, and also gained advice on technical issues from the Environment Technology Agency (Munawir and Vermeulen 2007). Some areas of local business development have included production and marketing of vegetable oil from nilam (*Pogostemon cablin*) and *melinjo* craker production. FKDC members had observed that the PES scheme provided a locus for greater government support to the participating villages to (1) establish a nursery of fruit trees; (2) develop local business for edible mushrooms in Citaman and Kadu Agung; and (3) establish a poultry project in Cikumbuen. They felt that the reputation of these villages had been raised due to their participation in the PES scheme.

Human capital

PES participants and non-participants attended occasional training, conducted by the Agricultural Service and Forestry Service of the local government, dealing with coffee, *melinjo*, timber and fruit tree cultivation. However, the PES scheme had a particular impact on the capacity, skills and knowledge of participants (Table 6.7) because of their regular interaction with NGO staff and researchers.

PES participants were more aware of environmental issues such as the causes of erosion, landslides and downstream sedimentation, as well as management measures such as erosion prevention, prevention of illegal cutting of trees, waste management, and the role of trees in water and soil conservation. However, only about 30 percent of the participants and 17 percent of the non-participants knew about the concept of PES and how the value of the contract could be calculated. PES participants also reported improved capacity and skills in managing the farmers' organization, including networking to improve local business and to improve implementation of the PES scheme. This capacity building occurred through interaction with the FKDC members.

As noted earlier, some participants observed that they had more available time and less activity on their lands due to restrictions on activities under the PES scheme. Because of this, PES participants and non-participants focus groups identified a need for training in alternative livelihoods, such as (1) raising livestock and poultry; (2) cultivating fruit and timber trees; (3) making fruit crackers, from *melinjo*, banana, and cassava; (4) pest management; (5) establishing fresh water fish pond; (6) apiary business; (6) cultivating mushrooms. Women identified an interest in training in literacy, sewing and cooking. The FKDC members added that the communities also might need further training to strengthen their local institutions.

Interviews with the FKDC members indicated that their knowledge about PES issues increased, such as the principles of PES, how to design community-based forest management, how to strengthen local

institutions, global issues such as global warming, the Clean Development Mechanism, and Reducing Emission for Degradation and Deforestation.

Type of knowledge/capacity/skills	Participant (%)	Non-participant (%)
Conservation		
Causes of erosion, landslides and downstream sedimentation	100	17
How to maintain clean water and to reduce air pollution	83	-
Roles of trees in conservation	67	-
Simple construction to prevent erosion	50	-
Understanding of PES concept	33	17
Institution and Governance		
Ability to govern an organization	67	17
Ability to solve problems within farmer groups	67	-
Administration of farmer groups	50	17
Networking to improve local business and PES implementation	50	-
Transparent financial management	33	-
How to develop local business		
Livestock	33	17
Agriculture	17	-
Fishery	-	-

Table 6.7 Type of knowledge/ capacity/skills gained by participants and non-participants after the PES implementation

Social capital

Aspects of social capital discussed in communities include behavioural norms within the community, reciprocity between community members, trust, and the existence of internal and external networks, before and after the implementation of the PES scheme.

The focus groups with PES participants in Citaman revealed that they had written rules to guide members of their farmers' group towards meeting their collective obligations under the PES contract: if one member defaulted on the agreement, this would become the responsibility of the whole group. Sanctions would be imposed on such a member in the form of expulsion from the group. In other villages, there were no written rules but people knew the rule that trees should not be cut in the contracted areas. The sanction for cutting trees involved a police report, as well as informal social sanctions at the community level. The informal sanctions included exclusion from social gathering.

The participants also commented about rent seeking by local government staff in relation to PES payments, i.e. requesting part of the payment for contributing to village income.

All the participants that joined the focus groups knew about the written contract between their group and the FKDC, and that observing restrictions on cutting trees was necessary to receive payments, while cutting trees would lead to contract termination. Some participants observed that the local NGO, Rekonvasi Bhumi, used informal warnings as the first step if contract infringements occurred³¹.

The PES contract brought opportunities for participating communities to interact more with other external stakeholders, which expanded the external networks of these communities to include: (1) researchers conducting studies on PES in Cidanau; (2) local NGOs who facilitated the PES contract; (3) the KTI as the buyers; (4) the FKDC as the intermediary; (5) other government agencies besides the Agriculture and Forestry Services, such as Natural Resource Service.. In contrast, non-participants only mentioned increased interaction with the local NGO and government agencies amongst their new contacts after PES.

The focus groups discussed issues of trust within the community and between community members and external stakeholders (Table 6.8). Trust was seen as the ability to receive and give assistance from people beyond the immediate household and relatives in case of shortness of money or food. Focus groups reported that trust amongst community members (both participants and non participants) in Cidanau was relatively high, while the level of trust between community members and external stakeholders was lower. This is consistent with the observation that the four villages involved in the program have a high degree f internal homogeneity. Most of them are Moslem and their wealth strata are almost equal, which may contribute to ease of interaction and trust.³² In Cidanau, communities usually participate in regular collective action events to produce public goods and services, such as maintaining roads, bridges, community buildings and water supply systems. These activities are an important aspect of rural social capital in Indonesia (Grootaert 1999). This also appears to be the case in Cidanau.

Some key persons, mostly group chair-persons and village elders, lead in negations with external stakeholders and gain access to more information than other participants. There were some signs of jealousy amongst non-participants regarding their exclusion from the PES scheme as a result of limited budget from the buyer. The interaction between participants and non-participants in the same village decreased as the interaction between participants and other external stakeholders increased. This condition somehow created an exclusive group of PES participants who did not socially blend with other villagers. The FKDC members also mentioned this tendency.

There was a general agreement that trust between communities and government was lower after 2000 and has become worse since the start of the PES project. The communities do not consider the government a partner from whom they can ask for assistance. The communities felt a reduced level of confidence in the government's capacity and commitment to provide public services (Table 6.8). Since 1998, Indonesia has been in a period of transition known as *Reformasi* (Reform in Indonesia). Although this period has been characterized by greater freedom of speech, many rural communities considered that they had more secure livelihoods during the earlier Suharto-dominated period, which involved unprecedented national growth and greater integration of rural areas into national development. The *Reformasi* era provided greater autonomy to village level governments. However,

³¹ Farmers from Cibojong village, where the contract had been cancelled, were not participants in these focus groups

³² Rahadian, the Director of Rekonvasi Bhumi, pers. comm. (2008).

there have been fewer nationwide programmes, as local conditions vary greatly and severe financial constraints during 1997-1998 led to reduced government spending on rural development (Antlov 2003). The communities in Cidanau noted that the government had paid less attention to rural development after the beginning of the *Reformasi* era and felt a diminished sense of trust in the government. Rekonvasi Bhumi, the only NGO that is active in advocating the PES concept, was established soon after the beginning of the *Reformasi* era, when greater space was created for civil society. In Cidanau, interaction between community members and this local NGO nurtured a level of trust; the same was true with FKDC, the ES buyer.

Relationship	How trust is expressed
Amongst participants	Borrowing money and rice;
	Sharing information;
	Mortgaging (loans);
	Collective labor sharing
Participants and government	Making identification and family card;
	Paying tax;
	Receiving administrative information;
	Getting cash assistance ³³ ;
	Maintaining security
Participants and non-participants	Collective labor sharing;
	Sharing information;
	Borrowing money, rice, daily needs and construction materials
Participants and FKDC	Delivering the payments for accomplishing the contracts;
	Sharing information;
	Maintaining transparency in managing the funds of organizations.
Participants and PERHUTANI	Giving seedlings;
	Giving information;
	Giving access to manage forest and plant ally-cropping on the area of PERHUTANI.
Participants and NGO	Implementing programs;
	Sharing information, especially on environmental services;
	Conducting meetings.

Table 6.8 Trust among internal and external stakeholders

Government officials shared the view that the existence of the PES scheme had increased their communication with stakeholders such as the FKDC members and the KTI, as well as a need for greater inter agency communication. They expected that PES could assist the government in conducting their conservation program and in improving the communities' livelihood.

³³ The Indonesia government has a program called *Bantuan Langsung Tunai* or direct cash assistance as one of its program for buffering the poor from the financial crisis.

Natural capital

Since the PES scheme only targeted individual farmers, and restrictions on land use only applied to private lands, there was no change in access to common resources. Before the scheme and after its beginning, communities in Cidanau utilized non timber products from the forest, such as water, wild boar, fish, fire wood, medicinal plants, herbs, fruits, and leaves. Around half of the participants did comment, however, that the PES contract had reduced their access to timber for construction because they could not harvest the timber from the contracted land. Currently, they have to buy some wood to fulfil their own needs. The FKDC reported that at the end of the contract the farmers would be allowed to cut 40 percent of their current plantings to fulfil their needs for wood and increase their income if they are willing to continue the PES contract.

Both participants and non-participants knew the benefits of maintaining natural resources. They could explain environmental services provided by the healthy ecosystem and claimed that they had this knowledge for a long time. According to informants, the services provided by intact watershed and Rawa Danau conservation area included providing timber for construction and non timber forest products, storing water, avoiding flood, landslide and erosion, contribution to a comfortable micro climate, fertilizing soils, ecotourism, particularly for the Rawa Danau. In addition, the local government and the buyer added that the Cidanau watershed had high and strategic economic value because it supported the existence of important industries and households in the towns of Cilegon and Serang.

The communities have been involved in various rehabilitation activities (both government initiated and locally organized) before and after the PES scheme. Government programs included planting trees, such as mahogany, clove, *albizia* and *calliandra*, joining forest fire prevention activities and forest patrols for the prevention of illegal logging, and terracing steep lands. The Cidanau communities were also involved in the National Movement of Land Rehabilitation. Self-supporting activities included cleaning the river annually in Kadu Agung and planting bamboo and productive trees, such as *melinjo*, durian and stink bean. However, these actions are mostly patchy, not integrated, and short-term with uncertain success.³⁴ In addition, the PES project did not set up systematic monitoring for environmental services in Cidanau. The KTI claimed that the sedimentation and water quality in Cidanau improved in the last two years. However, whether this conclusion is correct, and whether the change in ES would have any connection with the PES scheme has not been scientifically demonstrated.

Physical capital

In Citaman, the group invested five percent of their PES payments to build a 100 meter pipeline for clean water to serve about 50 households. This water pipeline also served non-participants, but they were required to pay a service fee of US\$ 0.30 per month or one kilogram of rice. In Kadu Agung, they planned to build a village mosque from all funds collected through the PES contract. Other villages did not report plans to invest their money in education and health improvements. Their investments on physical capital were a collective decision driven by their specific needs. Villages without any investment plans might simply not have collective needs.

³⁴ Reports on the failure of the National Movement of Land Rehabilitation are numerous

⁽http://www.fkkm.org/Warta/index2.php?terbitan=noe&action=detail5&page=17 accessed 13 November 2009). One of the reasons for this failure is that the program is top-down with very little participation from the community. The government dominates the supply of the plant materials and determines the species that should be planted. The community acts as labors for the planting activities and mostly they are not interesting in maintaining their plantation because in some cases, they do not have access to the harvest.

Participants in focus groups complained about the poor condition of the roads, which doubled their transportation costs. This has been the case for many years and a change of government did not bring any changes to their village assets. However, the discussions with the FKDC highlighted that the community had received assistance to develop a nursery and building for community meetings in Ciomas village. The budget for these activities came from the provincial government in 2005 because they noticed the existence of PES activities in the village.

The FKDC has no further plans to develop public facilities in the villages covered by the PES scheme. Nevertheless, the FKDC agreed that developing public infrastructure in the sellers' villages could multiply the positive impacts of the PES scheme. For example, better roads to the villages would increase accessibility and bring ease in communication, coordination and monitoring as well as contributing to wider economic and social development.

6.5. Conclusion

6.5.1 Livelihood impacts

The Cidanau PES scheme has impacted the livelihood of PES participants and non-participants. Benefits were mostly non-financial: expanded social networks with external stakeholders; knowledge and capacity of the community; and small-scale public infrastructure investments. Direct financial benefits were limited. So far, four villages out of five have proved successful in meeting the contract terms; however, there is a need to investigate further whether the non-financial benefits and limited financial benefits are sufficient to cover their 'total opportunity cost'. We presume these benefits combined with recognition from the governments and external stakeholders can increase farmers' commitment to the scheme. It is important to adjust the value of the new contract so the farmers can cover their true opportunity cost if the funds from the buyer allow that. This finding is in line with the conclusions in other PES sites in Asia (Leimona, Joshi, and Van Noordwijk 2009).

Although the PES scheme did not drastically change the livelihoods of participants, linkages with external stakeholders were creating options for participants to diversify or capture greater value from their income sources. The external stakeholders are largely partners in the PES scheme, such as the FKDC and a local NGO. Exposure to these partners also increased the participants' knowledge of conservation, skills to manage the farmers' organization, and helped to build networks to improve their businesses and implementation of the PES scheme.

Participants and non-participants reported that they were aware of the benefits of conservation before the PES scheme was implemented. Their understanding of the PES concept was still limited. The capacity building for PES concept at the local level has been important. However, future capacity building should also be focused on tangible aspects of the PES scheme and problems that put barriers at the local level in implementing PES such as lack of information of good planting materials and know-how on tree management.

The PES scheme has created new standards and mechanisms for managing behaviour around natural resources. It supports the establishment of new written and unwritten rules as well as sanctions related to natural resource management and land-use practices. The PES contract sets out formal rules and sanctions binding the sellers and the intermediary supplementing their existing informal rules and

sanctions. These informal rules and sanctions were useful to support collective action and induce the accomplishment rate of the PES contract.

There were signs of jealousy among non-participants in Cidanau towards the participants due to their exclusion from the PES scheme. Such jealousy has not so far destroyed social relationships in communities because the amount of payments is limited and it has not created inequality. The investment of PES income in community infrastructure, such as water supply, mosques, and meeting halls might reduce social conflict as they extend to the indirect beneficiaries of the scheme, although not the same degree in some cases. Improved government investment in PES villages, as planned but yet to be implemented, could also help to reduce and the risk of potential conflict between participants and non-participants.

Access to common pool resources, such as state forests, did not change with the implementation of the PES scheme because only non timber products were taken from the forest.³⁵ However, the restrictions posed by the PES scheme on landowners' access to timber on their own lands could lead to illegal logging on common lands, that is, it could result in so called leakage. Monitoring of the nearby environment should be therefore carried by the PES scheme.

6.5.2 Environmental impact

There is insufficient scientific evidence to judge the impacts of the Cidanau scheme on environmental services. Although the selection of contracted villages was based on criteria that would maximize environmental outcomes, i.e. steep slopes and erosion-prone soil, and stakeholders in the scheme believed that planting trees would solve the watershed problems in Cidanau, the cause and effect link between changing land use practices and increasing ES are unclear and indirect. For the next step, identifying and monitoring specific indicators of watershed services in Cidanau is crucial. For instance, a rapid hydrological assessment in Singkarak, West Sumatra, Indonesia (Jeanes et al. 2006; Farida et al. 2005) concluded that the raise of the water level of the lake, sought by the ES buyer to increase their hydroelectric performance, is mostly influenced by changes in mean annual rainfall and only mildly by land cover. Without understanding of watershed functions, and related indicators, PES schemes such as this may not achieve the desired environmental impact, leading to disappointment amongst sellers and buyers.

6.5.3 Design of the PES scheme

The amount of the payment per hectare set out in the PES scheme in Cidanau was based on input costs for tree planting. Information on opportunity costs is not available for Cidanau yet. Farmers might have accepted the contract without further consideration of real costs and benefits in involving in the scheme. The agreed value of the contract might not fully represent the real opportunity cost of the farmers because of the dominant position of the intermediary. The transaction cost in Cidanau was about 14% of the total payment.

In terms of lessons for REDD, the Cidanau case raises important issues regarding the need to factor in opportunity costs and co-benefit beyond financial payment when negotiating payments to ensure their long term sustainability. It also highlights the need for awareness of the social dynamic between participants and non-participants and design benefit packages to minimize community level conflict.

³⁵ Further investigation on this should be done because some literature mentioned that deforestation had been a big problem in Cidanau (Kiely 2005)

The Cidanau case suggests that the role of the intermediary is very important and possibly dominant. An honest and trusted intermediary is one of the keys to success.

7. Discussion and Conclusions

7.1. Introduction

Asia's landscape, where most of its inhabitants depend on agriculture and natural resources for their livelihood, has an immense diversity of land-cover mosaics. This region offers many opportunities to explore interactions between environmental services (ES) and land use practices by its farmers. These farmers mostly act as land managers who have a meagre living in the upper watershed and at the forest boundary. These areas provide many valuable ES and at the same time are mostly under severe threat of degradation (MA 2005). Market imperfection and policy distortion that neglect the social and economic importance of ecosystems are claimed as root causes for environmental problems in Asia (Tomich et al. 2004; TEEB 2010)

Supported by global agreements, the solution of environmental problems in developing countries, specifically in Asia have to emphasize dual goals of poverty alleviation and environmental conservation (Tinbergen 1976; UN 1992). Payment for Environmental Services (PES) is one of the tools currently being tested and practiced globally to help achieve these goals (Muradian et al. 2010; Pascual et al. 2010; Van Noordwijk and Leimona 2010). The PES-concept was initially strictly defined as a market-based environmental policy instrument to achieve environmental protection in the most efficient way (Pagiola, Arcenas, and Platais 2005; Engel, Pagiola, and Wunder 2008). This is based on the principle "you get what you pay" for positive effects on the flow of environmental services (Wunder 2007). However, recent literature discussed that the Coasean and pure market approach dominating the conceptualization of PES cannot be easily generalized and implemented in practice (Muradian et al. 2010).

This thesis presents an analysis of practical applications of PES in Asian developing countries. It shows that in order for PES to achieve its dual goals, the emphasis to inclusion of both efficiency and fairness elements to all actors involved is essential. This chapter briefly describes the obstacles to, and conditions for, establishing PES in developing country contexts. This PhD research investigated the need for broader categorisation of PES conditionality and perspectives to meet imperfect conditions for applying strict ES market-based policies in developing countries. Observed imperfect conditions are among others: insecure property rights, high incidence of poverty, poor environmental governance, and high potential conflict in natural resource management. This thesis suggests some solutions how to design a pro-poor PES based on an analysis of circumstances where PES can contribute to income increment, observed preferred rewards and PES outcomes to ES providers. The findings also include the application of multiple ecological-knowledge to improve PES efficiency and fairness. Further, this thesis provides lessons in designing and administering a procurement auction for rural farmers in Indonesia. Table 7.1 summarizes the main finding of this thesis.

Table 7.1 Main findings of the thesis

	Hypothesis	Main findings
1	Preconditions for application of the PES concept with strict conditionality are not met in	In practice, strict conditionality cannot be met among ES providers, intermediaries and beneficiaries involved in PES contracts.
	many developing countries' contexts and a wider PES interpretation is needed. (Chapter 2)	The analysis of the research sites in Asia suggests that broader perspectives of PES (i.e. commoditized ES, compensation for opportunities forgone and co-investment in environmental stewardship) may well become the foundation to balance efficiency and fairness of PES schemes.
2	Only under specific circumstances, will cash incentives from PES contribute substantially to increase disposable income and alleviate poverty of ES providers. (Chapter 3)	Pro-poor PES can only have a significant effect on rural income if it (1) involves upstream providers who have low population density and/or a small area relative to the beneficiaries; (2) involves downstream beneficiaries who have relatively higher income than the upstream providers; (3) provides highly critical and non-substitutable ES; (4) is efficient and has low opportunity and
		transaction cost, but high willingness and ability to pay of downstream beneficiaries.
3	Indirect non-financial benefits at the community scale contributes to reducing poverty through a common-goods PES design (Pascual et al. 2010).	Non-financial incentives are very often the most preferred and possible types of rewards.
	(Chapter 3)	
4	Reducing discrepancies and improving synergies of ecological knowledge of all actors in PES balance efficiency and fairness of a PES scheme. (Chapter 4)	Integration of stakeholders' knowledge and perceptions in designing PES, specifically rewards for watershed services (RWS), can increase PES efficiency by clarifying expectations from all relevant actors, avoiding unrealistic targets for quality of watershed services, helping define conditionality of RWS and offering appropriate monitoring procedures, and PES fairness by reducing conflicts and accepting multiple perspectives.
		Experience with strategic use of information and vested interests of intermediaries and donors imply that credibility, salience and legitimacy of knowledge for any RWS need to be secured before it can be used in actual negotiations.
5	A PES procurement contract auction increases efficiency of PES contract allocation.	A PES procurement auction is applicable in rural communities to allocate contracts among land owners with high willingness to
	Specific elements of procurement auction have to be designed and administered for fairness of	accept. Nevertheless, opportunity costs and co-benefits of farmers in joining PES cannot be fully captured.
	farmers with low formal education, prone to social conflicts and influenced by power structures within their community (Chapter 5)	A sealed bid auction with budget constraints, random tie-rule, and uniform pricing rule with minimised collusion is relatively understandable by participants, considered fair and does not raise conflicts among community members, i.e. participants and non participants, contracted and non-contracted.
6	PES schemes give local communities access to various types of capitals (Chapter 6)	PES schemes do not drastically change the livelihoods of participants. Contributions to improved welfare of participants so far are towards social and human capital with limited effects on financial, natural and physical capitals.

7.2. Discussion of main findings

The structure of this sub-chapter is based on the main findings presented in Table 7.1. Section 7.2.1 summarises and discusses PES practices in Asia and their efficiency and fairness aspects in general (Table 7.1 number 1). Section 7.2.2 combines the discussion of the results from Chapter 3 on monetary payments and its implications for the ES providers, and locally determined reward-preferences (Table 7.1 number 2 and 3). Section 7.2.3 discusses the lessons in synergizing multiple ecological knowledge among relevant PES actors (Table 7.1 number 4). Section 7.2.4 examines the application of a PES procurement auction in rural settings (Table 7.1 number 5). Finally, section 7.2.5 discusses an evaluation of an established PES scheme using a sustainable livelihood framework (Table 7.1 number 6).

Broader categorization of conditionality of PES emphasizes interdependency between fairness and efficiency as opposed to a strict and prescriptive PES definition

The current PES definition reflects the Coasean conceptualization of PES i.e. efficiency gains may be achieved independent of the allocation of property rights (Neef and Thomas 2009; Bulte et al. 2008; Zilberman, Lipper, and McCarthy 2008; Muradian et al. 2010). The concept also disregards equity issue since the aggregate gains and losses by different economic agents is more important than how they are distributed in society (Pascual et al. 2010). The ideal PES schemes based on environmental and cost efficiency principle should "integrate environmental services³⁶ into markets, and should be like any other market transaction" (Farley and Costanza 2010). Further, the inclusion of poverty alleviation goal might reduce economic efficiency of the scheme (Pagiola, Arcenas, and Platais 2005; Wunder, Engel, and Pagiola 2008). Practices in developing countries mostly rule out PES if this definition is strictly applied as a market-based or commoditized ES (Chapter 2).

Our case studies proved that precondition for the Coasean conceptualization of PES could not be met. The reasons, among others, were lack of data and capability to measure, map, model, value and monitor ecosystem services at multiple scales; unclear property rights; lack of sustainable funding; and close links between poverty and environmental degradation (Chapter 2, 3 and 4). In addition to that, the Asian cases mostly placed ES providers as more marginalized community group with low formal education background and lack of access to information and justice. Our result aligned with the Heredia Declaration of Payments for Ecosystem Services introduced by an article by Farley and Costanza (2010). The article concluded that payment do not require commodification, however shared responsibility is needed to provide and protect ecosystem services.

Analysis of global PES schemes as part of our study, including our case studies showed that strict conditionality of PES mostly did not exist (Chapter 2). Therefore, we recognized that in practice, conditionality of PES contract is stratified ranging from ES contracts link tangible benefits for the ES providers by the actual enhanced delivery of ES (level I), maintenance of agro-ecosystems in a desirable state (level II), performance agreed actions to enhance ES (level III), development and implementation of management plans to enhance ES with respect for local sovereignty in conserving the environment for both local and external benefits (level IV). This stratification contributes to bringing the theory of PES conditionality closer to practice.

Based on these levels of conditionality and recognition of PES practices in Asia, we offer three distinct perspectives of PES. Those are commoditization of ES, compensation for opportunities

³⁶ In their article, Farley and Costanza (2010) used the term "ecosystem services" rather than "environmental services".

skipped/forgone and co-investment in environmental stewardship (Chapter 2). *Commoditization of ES* operates at conditionality level I with no explicit poverty targets. *Compensation for opportunities skipped/forgone* is when land users are paid for accepting restrictions on their use of land and has conditionality at level II or III. *Co-investment in environmental stewardship* is where PES contracts between ES providers and buyers are flexible with broad sanction and monitoring requirement. Mutual trust is strong.

Our case studies also observed that there are opportunities for phased strategies. After creating, for example, a basis of respect and relationship through the *co-investment* paradigm, there may be more space for specific follow-ups in the *commoditization* paradigm for actual delivery of ES to meet conservation and ES additionality objectives, i.e. a PES scheme is additional whereas the scheme increases environmental services compared to baselines without a PES scheme.

In order to be pro-poor, a PES has to adapt to the local conditions, including in designing types, forms and expected level of rewards

The case studies of PES in Asia experienced shifting perspectives: from legitimating cost-efficient and effective natural resource management to concerns about fairness in design and benefit distribution of the scheme. Monetization and commoditization of ES through PES can create technical problems in addressing both efficiency and fairness outcomes; it also raises ethical arguments by obscuring cultural, political and social relationship in environmental service generation (Kosoy and Corbera 2010).

We analyzed the contribution of actual cash for individual ES providers from beneficiaries to poverty alleviation and proved that such design has to attentively consider some key ratios of relative numbers of service providers and beneficiaries, and their income per capita measures (Chapter 3). The analysis of income and spatial data on Indonesian agro-ecosystems indicated that a modest increased target of 5% of annual disposable income of upstream rural household may be difficult to be achieved given the population and income structure of downstream and upstream areas in Asia.

Identifying rewards that match with people's needs and expectations, is one particularly important aspect of pro-poor RES approaches. The findings from focus group discussions at the different sites suggest that there is a substantial variation among communities concerning poverty concepts and reward preferences (Chapter 3). This provides important insights into the various dimensions that well-targeted reward schemes need to address. Our analysis concluded that rewards in the forms of human capital, social capital and physical capital – or what are often referred to as non-financial incentives – are very often the most preferred and possible types of rewards. Public social investments, such as education and health services (i.e. human capital), good road conditions (i.e. physical capital), security of land tenure, recognition as environmental champion and trust from government to maintain intact environment (i.e. social capital). In industrialized country, these public investment are part of government's responsibility, however they are lacking in our case studies. These aspects combined with high social cohesion that defies the concept of free-rider (i.e. we don't mind our neighbour enjoying our rewards from maintaining good ES and we prefer everybody is happy) support the preference of non-financial reward.

Initial investment in achieving a shared understanding of multiple ecological knowledge in providing and managing ES increases efficiency and fairness of PES scheme

One of the main problems of a PES scheme is that there are widely held assumptions between changes in land cover and environmental service (ES) provision. The proposed solutions of environmental problems, including decrease of ES provisions, are mostly based on the relative merits of reforestation emphasising that ES is provided only by natural forest but not by other land uses. Furthermore, standardized solution to natural resource management refers to narrowly defined land-rehabilitation projects by, for example, planting trees and not considering other landscape management techniques, such as constructing simple sedimentation retainer along riparian zone.

In natural resource management, different stakeholders may in fact have opposite interests in utilizing a landscape. From the policy perspective, agroforestry-mosaic landscapes as found in many Asian countries, can offer great opportunity for combining economic and environment targets. In these landscapes, farmers combine elements of the natural forest that provide environmental services with trees for productive purposes and intensive food cropping systems (Van Noordwijk, Tomich, and Verbist 2002). Yet, potential ES buyers and policy makers in general sometimes fail recognizing these agroforestry systems. As the agricultural landscapes, for example, may not meet the legal definitions of "forest" or be in conflict with the existing land-use regulation system and policies – even though the land practices can provide ES at similar level to forest ecosystems can.

The appreciation of the various quantitative environmental service indicators probably differs by stakeholder group. To ensure an established PES, we need to understand these ES indicators from the perspective of both upstream and downstream local communities, general public and policy makers, and ecological modeller or hydrologist – who involve in a PES scheme (Jeanes et al. 2006; Farida et al. 2005). The multiple ecological knowledge approach applied in this study (c.f. Chapter 4) is to clarify expectations from all relevant actors, avoid unrealistic targets for quality of watershed services, help define conditionality of RWS and offer appropriate monitoring procedures. However, our case studies also showed that the availability of information is only a prerequisite for increasing the quality and sustainability of PES schemes. Interviews with practitioners in this study found that the factors influencing the design and implementation of PES programs are varied and beyond the availability of multi-perception knowledge and scientific data. The issue of strategic use of information, a discrepancy between scale in the provision of environmental services and its investment, and the vested interests of intermediaries and donors deter the optimal use of such multiple knowledge analysis in designing and implementing rewards for watershed schemes.

A competitive market-based procurement auction enhances efficiency of contract allocation but it needs refining for capturing real opportunity costs and co-benefits of participating farmers.

Most farmers in upland Asia are smallholders and tend to be among the poorest and most marginalized groups. There has been an intensive debate on whether or not small-scale farmers take a long-term view in their decision-making (Schultz 1980). Economists have argued that resource-poor farmers are forced to focus on short-term survival, and thus valuing future benefits of long-term investment in soil, water, and tree conservation much lower than immediate increases in productivity.

We administered a natural field experimental auction using a sealed bid auction with budget constraints, random tie-rule, and uniform pricing rule with minimised collusion. Our post-auction interviews suggested that farmers had good understanding of auction design. Another quantitative analysis of auction behaviour also concluded that farmers had gone through a learning process in submitting their bids (Jack 2009). In addition to that, our data showed that most of the participating and non-participating farmers had a good knowledge in soil and water conservation and that they showed willingness to implement the watershed conservation.

Our procurement auction experiment showed ambiguous results on whether a competitive marketbased experience could increase cost-efficiency gains (c.f. Chapter 5). The auction experiment suggested that the cost estimates based on labour investments are higher than the auction price and the mean auction bid. Based on estimated labour costs, the areas of contracts that could have been enrolled under the available budget were smaller compared to the areas actually purchased under the auction. However, these auction bids did not reflect the real value of both opportunity costs and cobenefit gained by farmers by joining a conservation contract since the contract compliance rate was moderate. There were various reasons for this, ranging from a lack of leadership and coordination between members of the farmer's groups, to the difficulty of finding grass seedlings, to a conservation activity's clash with coffee harvesting time. Thus, we presumed that there were other motivations beyond the financial cost-benefit that existed among the participating farmers when they submitted relatively lower auction bids compared to their labour investment.

A sustainable livelihood framework enables broader analysis of local perspectives by encompassing various types of capitals

Poverty as simply inadequacy of income is still fairly common in the literature on human deprivation. However, this view has to capture the understanding that income influences people's live style and at the end contributes to impoverishment of live (Sen 2000). The perspectives on poverty inescapably surpass the notion of welfare utility and encompass a broader range of capabilities (Kahneman, Wakker, and Sarin 1997; Wegner and Pascual 2011; Sen 1999), including the capabilities of pursuing individual happiness (Frey and Stutzer 2002). Therefore, increasing evidence and theory of plural dimensions of human well being (Wegner and Pascual 2011) support the perspective of multidimensional of poverty in analysing local perspectives on PES outcomes.

Our study on local perspectives on PES outcomes showed that benefits were mostly non-financial, including expanded social networks with external stakeholders, knowledge and capacity of the community and small-scale public infrastructure investments. Direct financial benefits were limited. We presume the non-financial benefits combined with recognition from the governments and external stakeholders can well increase farmers' commitment to the scheme. When financial payment is given, it is important to adjust the value of new contracts so the farmers can cover their true opportunity cost if the funds from the buyer allow that. However, findings in other PES sites in Asia revealed that most of the scheme cannot cover farmers' true opportunity cost because of limited funds of buyers (c.f. Leimona et al. 2009).

Although the PES scheme did not drastically change the livelihoods of participants, linkages with external stakeholders were creating opportunities for participants to diversify or capture greater value from their income sources. Our case study showed that exposure to these partners also increased the participants' knowledge of conservation, their skills to manage the farmers' organization, and helped to build networks to improve their businesses and implementation of the PES scheme. It also

highlights the need for awareness of the social dynamics between participants and non-participants and design benefit packages to minimize community level conflict. Literature on PES mentions that conditional monetary PES forming extrinsic motivation might crowd out intrinsic motivation of people to do something right for societies (Farley and Costanza 2010). Experiences from the behavioural economics and psychology fields show that even only reminders to money made people performed independent but socially insensitive. Further, experiments showed that people might commit more efforts in exchange for no payment, such as in social market where reciprocity is expected, rather than they expend when they receive low payment, such as underpayment in a monetary market (Ariely 2009; Heyman and Ariely 2004).

7.3. Conclusions

This thesis aimed to contribute to the knowledge base on how to balance efficiency and fairness of PES schemes in Asia through analyses of several case studies. Its main conclusions are summarised below.

First, the empirical observations on emerging PES-mechanisms in the Asian case studies indicate that the performance of PES to achieve and balance efficiency and fairness is strongly influenced by complex behaviour and decision making at the individual level. These behaviours at individual levels are not only limited to ES providers as the main actors of PES but also beneficiaries, intermediaries, and supporters of PES (e.g. governments and international agents). Motivations of stakeholders, their perceptions, power relations and political interest towards PES can further shape the design and implementation of PES. A language of co-investment in environmental stewardship may be more conducive to the type of respect, mutual accountability and commitment to sustainable development.

Second, non-financial payment has to be considered as an important incentive for ES providers. Such payments have weaknesses, such as giving indirect benefits to ES providers, which reduces the effectiveness of the payment and can trigger free-riders and patronizing effects. Nevertheless, in-kind reward is often the most feasible transfer because the budget for PES from ES beneficiaries is typically small and cannot cover the full opportunity costs of the providers. Moreover, in-kind reward avoids neglecting non-participants and aligns with social cohesiveness characterizing rural communities in most developing countries.

Third, the application of multiple ecological knowledge systems, i.e. local, public and scientific ecological knowledge can support the establishment of efficient and fair PES schemes. Clarifying problems in the provision of ES and recommending solutions at each spatial scale leads to more realistic expectations of all stakeholders in implementing PES schemes. The roles of each actor are then well-recognized and solutions based on local contexts rather than standardized ones lead to mutual responsibility among PES actors.

Fourth, the ES providers' decision making process in joining and implementing a PES contract is influenced by social and institutional factors beyond monetary values. However, rural communities are open to a market-based approach, harnessing competitiveness among its participants as long as the design of the market-based instrument is transparent and does not make them worse-off.

Fifth, evaluating an established PES using the sustainable livelihood framework can provide more complete insights how PES makes actors involved better or worse-off. It also can more fairly evaluate project implementers since a broader view of impacts are captured. Our case in Indonesia suggests

that the role of the intermediary is very important and possibly dominant. An honest and trusted intermediary is thus one of the key factors to success of a PES scheme. It also highlights the need for awareness of the social dynamics between participants and non-participants and design benefit packages to minimize community level conflict.

Finally, interdependency of fairness and efficiency is the main consideration in designing and implementing a PES scheme in developing countries. Neither fairness nor efficiency alone should be the primary aim but an intermediate PES that is fairly efficient and efficiently fair may bridge the gap to the practical implementations of PES on the ground.

7.4. Synthesis and recommendations: integrating PES mechanisms into a wider concept of sustainable development

As a relatively new concept, PES is facing challenges in its process of being adopted as an innovation. The initial theory of PES emphasized effectiveness of the scheme by maximizing ES provision in relation to the monetary value invested. In practice, PES often needs considering fairness aspects and respect for traditional practices of local communities. The difference between theory and implementation of PES schemes places this approach in balancing fairness and efficiency in PES designs and implementations in a critical light.

Recognition of the range of PES approaches to provide incentives for enhancement of ES is needed rather than using "PES-like" terminology for partial matches with a theoretical framework. Such terminology may not reflect an optimal solution. A positive terminology for portraying PES in practices may avoid frustrations from practitioners, who might otherwise sense to be blamed for not meeting theoretical expectations (Muradian et al. 2010; Van Noordwijk and Leimona 2010).

A broader view of efficiency can be achieved if all potential win-win exchanges across actors and capital types have been identified, negotiated and implemented. An ideal PES scheme, in the perception of the external stakeholders, can efficiently produce the desired effects or result in ES increments with a minimum expenditure of time, effort, skill or money across the negotiation and implementation phases. An ideal PES scheme from a local perspective provides substantial net benefits after all transaction and opportunity costs have been accounted for. While the minimum condition for local stakeholders is that the scheme at least does not make them worse-off socially and economically, and the minimum condition for external stakeholders is to break-even with alternative options to secure the ES they depend on. These different perceptions and expectations on distribution of costs and benefits among relevant stakeholders should be reflected at each stage of PES development. A pro-poor PES scheme is feasible under some conditions but not under other, depending on the degree of space-time association (rather than causal relationship) of poverty and environmental degradation.

This PhD study was limited to research sites that were selected from a larger set of candidates of PES implementation sites in Indonesia, the Philippines and Vietnam with the main results coming from the Indonesian case studies. Thus, these sites may not necessarily represent the broader conditions of all PES schemes in Asia. Nevertheless, methodologically, this PhD study contributes to the introduction of a nested approach and assessment of people's perspective in identifying ES, PES supply costs, various types of ES rewards and livelihood outcomes of such schemes, and levelling expectations of all actors involved to avoid over expectations and perverse incentives. The study supports the

argument to incorporate a more holistic livelihoods perspective in PES schemes and to combine efforts through moral persuasion, regulation and rewards or incentive approaches to modify local-resource-use decisions in the social, political and ecological realities of the Asian landscape.

References

- Adhikari, Bhim, and Jon C. Lovett. 2006. Transaction costs and community-based natural resource management in Nepal. *Journal of Environmental Management* 78 (1):5-15.
- Adi, Seno. 2003. Proposed Soil and Water Conservation Strategies for Lake Rawa Danau, West Java, Indonesia. IAHS Publication No. 281.
- Agus, F., Farida, and M Van Noordwijk. 2004. Hydrological impacts of forest, agroforestry and upland cropping as a basis for rewarding environmental service providers in Indonesia, at Padang, West Sumatra, Indonesia.
- Agus, Fahmuddin, A. Ngaloken Gintings, and Meine Van Noordwijk. 2002. Pilihan teknologi agroforestri/konservasi tanah untuk areal pertanian berbasis kopi di Sumberjaya, Lampung Barat (in Indonesian - The choices of agroforestry/soil conservation technologies for coffee plantation in Sumberjaya, West Lampung) Bogor, Indonesia: World Agroforestry Centre -ICRAF Southeast Asia Regional Office.
- Akerlof, George A., and Robert J. Shiller. 2009. *Animal spirits : how human psychology drives the economy, and why it matters for global capitalism.* Princeton: Princeton University Press.
- Alix-Garcia, Jennifer, Alain de Janvry, and Elisabeth Sadoulet. 2003. Payments for Environmental Services: To whom, where and how much? Paper read at INE/CONAFOR/World Bank Workshop on Payment for Environmental Services, at Guadalajara, Mexico.
- Ananda, Jayanath, and Gamini Herath. 2003. Soil erosion in developing countries: a socio-economic appraisal. *Journal of Environmental Management* 68 (4):343-353.
- Angelsen, A., and S. Wunder. 2003. Exploring the Forest-Poverty Link: Key Concepts, Issues, and Research Implications. Jakarta, Indonesia: CIFOR Occasional Paper No. 40.
- Antlov, Hans. 2003. Village government and rural development in Indonesia: the new democratic framework. *Bulletin of Indonesian Economic Studies* 39 (2):22.
- Ariely, Dan. 2009. *Predictably irrational: the hidden forces that shape our decisions*. London: HarperCollins.

- Ariely, Dan, Anat Bracha, and Stephan Meier. 2009. Doing Good or Doing Well? Image Motivation and Monetary Incentives in Behaving Prosocially. *American Economic Review* 99 (1).
- Asheim, Geir. 2010. Strategic use of environmental information. *Environmental and Resource Economics* 46 (2):207-216.
- Ashley, Caroline, and Karim Hussein. 2000. Developing methodologies for livelihood impact assessment: experience of the African Wildlife Foundation in East Africa. *Working Paper* (129), <u>http://www.odi.org.uk/resources/odi-publications/working-papers/129-livelihoodimpact-assessment-wildlife-foundation-east-africa.pdf</u>.
- Asquith, N. M., and S. Wunder. 2009. *Payments for watershed services: the Bellagio conversations*. Santa Cruz de la Sierra, Bolivia: Fundación Natura Bolivia.

Asquith, Nigel M., Maria Teresa Vargas, and Sven Wunder. 2008. Selling two environmental services: in-kind payments for bird habitat and watershed protection in Los Negros, Bolivia *Ecological Economics* 65 (4):675-684.

- Ausubel, Lawrence Marc, Peter C. Cramton, and Economics University of Maryland at College Park. Dept. of. 1996. *Demand reduction and inefficiency in multi-unit auctions*. College Park, MD: University of Maryland, Dept. of Economics.
- Barbier, Edward B., and Joanne C. Burgess. 1997. The economics of tropical forest land use options. *Land Economics* 73 (2):174-195.
- Boardman, Anthony E., David H. Greenberg, Aidan R. Vining, and David L. Weimer. 2001. Costbenefit analysis : concepts and practice. Upper Saddle River, NJ: Prentice Hall.
- Brandon, Carter, and Ramesh Ramankutty. 1993. Towards an environmental strategy for Asia. *World Bank Discussions Paper*.
- Bruijnzeel, S, and M van Noordwijk. 2008. Deforestation and the multiple function of tropical watersheds: are tropical forests indispensable for regulating rainfall and ensuring clean and reliable water supply? *ASB Policy Brief 08*.
- Budhi, G.S., SA. Kuswanto, and I. Muhammad. 2008. Concept and implementation of PES program in the Cidanau Watershed: a lessons learned for future environmental policy *Policy Analysis* of Farming 6 (1):37-55.
- Bulte, Erwin H., Leslie Lipper, Randy Stringer, and David Zilberman. 2008. Payments for ecosystem services and poverty reduction: concepts, issues, and empirical perspectives. *Environment and Development Economics* 13 (03):245-254.
- Cacho, Oscar, and Russell Wise. 2005. Transaction and abatement costs of agroforestry projects for carbon sequestration. Paper read at SAFODS-ICRAF at Malang, Indonesia.
- Calder, Ian R, ed. 2001. Forest valuation and water the need to reconcile public and science perceptions. Edited by P. Verweij, Understanding and capturing the multiple values of tropical forest. Wageningen: Tropenbos International.

- Carpenter, Stephen R., Ruth DeFries, Thomas Dietz, Harold A. Mooney, Stephen Polasky, Walter V. Reid, and Robert J. Scholes. 2006. Millennium Ecosystem Assessment: Research Needs. *Science* 314 (5797):257-258.
- Cash, D. W., W. Adger, F. Berkes, P. Garden, L. Lebel, P. Olsson, L. Pritchard, and O. Young. 2006. Scale and cross-scale dynamics: governance and information in a multilevel world. *Ecology* and Society 11 (2):8.
- Cash, David, William C. Clark, Frank Alcock, Nancy M. Dickson, Noelle Eckley, and Jill Jäger. 2002. Salience, credibility, legitimacy and boundaries: linking research, assessment and decision making. KSG Working Papers Series RWP02-046, <u>http://ssrn.com/abstract=372280</u>
- Cason, Timothy N., and Lata Gangadharan. 2004. Auction Design for Voluntary Conservation Programs. *American Journal of Agricultural Economics* 86 (5):1211-1217.
- CGIAR. 2011. Forests, Trees and Agroforestry: Livelihoods, Landscapes and Governance. CGIAR Research Program 6: Proposal (February 2011).
- Chambers, Robert, and Gordon R Conway. 1992. Sustainable rural livelihoods : practical concepts for the 21st century. *IDS Discussion Paper* (296).
- Chapman, Michael Grant. 2002. Local ecological knowledge of soil and water conservation in the coffee gardens of Sumberjaya, Sumatra, Forestry, The University of Wales Bangor, Bangor.
- Chomitz, Kenneth M., Esteban Brenes, and Luis Constantino. 1999. Financing environmental services: the Costa Rican experience and its implications. *The Science of The Total Environment* 240 (1-3):157-169.
- Clark, William C., Thomas P. Tomich, Meine Van Noordwijk, Nancy M. Dickson, Delia Catacutan, David Guston, and Elizabeth McNie. 2010. Toward a general theory of boundary work: Insights from the CGIAR's natural resource management programs. *CID Working Paper No.* 199, <u>http://www.hks.harvard.edu/centers/cid/publications/faculty-working-papers/cid-working-paperno.-199</u>.

Coase, R. H. 1960. The Problem of Social Cost. Journal of Law and Economics 3:1-44.

- Colchester, Marcus. 2004. Conservation policy and indigenous peoples. *Environmental Science & Policy* 7 (3):145-153.
- Corbera, Esteve, Nicolas Kosoy, and Miguel Martínez Tuna. 2007. Equity implications of marketing ecosystem services in protected areas and rural communities: Case studies from Meso-America. *Global Environmental Change* 17 (3-4):365-380.
- Costanza, Robert. 2003. Social Goals and the Valuation of Natural Capital. *Environmental Monitoring and Assessment* 86 (1):19-28.
- Costanza, Robert, Ralph d'Arge, Rudolf De Groot, Stephen Farber, Monica Grasso, Bruce Hannon, Karin Limburg, Shahid Naeem, Robert V. O'Neill, Jose Paruelo, Robert G. Raskin, Paul

Sutton, and Marjan Van den Belt. 1997. The value of the world's ecosystem services and natural capital. *Nature* 387:253-260.

- Cummings, Ronald G., Charles A. Holt, and Susan K. Laury. 2004. Using laboratory experiments for policymaking: an example from the Georgia Irrigation Reduction Auction. *Journal of Policy Analysis and Management* 23 (2):341-363.
- Cushman, Samuel A., Kevin S. McKelvey, Barry R. Noon, and Kevin McGarigal. 2010. Use of Abundance of One Species as a Surrogate for Abundance of Others- Uso de la Abundancia de una Especie como Sustituta de la Abundancia de Otras. *Conservation Biology* 24 (3):830-840.
- Da Motta, Ronaldo S, Richard M. Huber, and H. Jack Ruitenbeek. 1999. Market based instruments for environmental policymaking in Latin America and the Caribbean: lessons from eleven countries. *Environment and Development Economics* 4 (02):177-201.
- Darmawan, A., S. Tsuyuki, and L.B Prasetyo. 2005. Analysis on extension of illegal cultivations from socioeconomic aspects in Rawa Danau Natural Reserve, Banten, Indonesia. . www.geocities.com/rubrd_grup_1/.../O1_2_arief_darmawan.pdf
- De Groot, R. S. 1992. Functions of nature: evaluation of nature in environmental planning, management and decision making. Amsterdam: Wolters-Noordhoff.
- De Groot, R. S., R. Alkemade, L. Braat, L. Hein, and L. Willemen. 2010. Challenges in integrating the concept of ecosystem services and values in landscape planning, management and decision making. *Ecological Complexity* 7 (3):260-272.
- Dixit, Avinash, and Mancur Olson. 2000. Does voluntary participation undermine the Coase Theorem? *Journal of Public Economics* 76 (3):309-335.
- Dixon, John, Aidan Gulliver, David Gibbon, and Malcoml Hall. 2001. Farming systems and poverty: improving farmers' livelihoods in a changing world. <u>ftp://ftp.fao.org/docrep/fao/003/Y1860E/Y1860E00.PDF</u>
- Echevarria, Marta, J Vogel, M Alban, and F Meneses. *The impacts of payments for watershed services in Ecuador emerging lessons from Pimampiro and Cuenca*. International Institute for Environment and Development] 2004 [cited. Available from <u>http://www.iied.org/docs/eep/MES%20Series/MES4EcuadorWatersheds.pdf</u>.
- EcoSecurities, and United Nations Development. 2003. Transaction costs, efficiency and supportive governance. In *The Clean Development Mechanisms: A User's Guide*. New York: United Nations Development Programme.
- Engel, Stefanie, Stefano Pagiola, and Sven Wunder. 2008. Designing payments for environmental services in theory and practice: An overview of the issues. *Ecological Economics* 65 (4):663-674.
- FAO. 1995. The conservation of lands in Asia and the Pacific. http://www.fao.org/docrep/V9909E/V9909E00.htm

-. 2007. Paying farmers for environmental services. *The state of food and agriculture* http://www.fao.org/docrep/010/a1200e/a1200e00.htm.

- Farida, Kevin Jeanes, Dian Kurniasari, Atiek Widayati, Andree Ekadinata, Danan Prasetyo Hadi, Laxman Joshi, Desi Suyamto, and M Van Noordwijk. 2005. Rapid Hydrological Appraisal (RHA) of Singkarak Lake in the context of Rewarding Upland Poor for Environmental Services (RUPES).
- Farley, Joshua, and Robert Costanza. 2010. Payments for ecosystem services: From local to global. *Ecological Economics* 69 (11):2060-2068.
- Ferraro, Paul J. 2001. Global habitat protection: limitations of development interventions and a role for conservation performance payments. *Conservation Biology* 15:990-1000.
 - ———. 2004. Direct Payments to Protect Endangered Ecosystems and Experimental Methods to Estimate Payment Costs. Paper read at the Twenty-First Biannual Workshop of the Economy and Environment Program for Southeast Asia (EEPSEA), May, 2004, at Hanoi, Vietnam.

- ———. 2008. Asymmetric information and contract design for payments for environmental services. *Ecological Economics* 65 (4):810-821.

Ferraro, Paul J., and A Kiss. 2002. Direct payments to conserve biodiversity. Science 298:1718-1719.

Ferraro, Paul J., and R. David Simpson. 2002. The cost-effectiveness of conservation payments *Land Economics* 78 (3):339-353.

- Fisher, Brendan, Kassim Kulindwa, Iddi Mwanyoka, R. Kerry Turner, and Neil D. Burgess. 2010. Common pool resource management and PES: Lessons and constraints for water PES in Tanzania. *Ecological Economics* 69 (6):1253-1261.
- Frey, Bruno S., and Alois Stutzer. 2002. What Can Economists Learn from Happiness Research? Journal of Economic Literature 40 (2):402-435.
- Galudra, G., M Van Noordwijk, B Leimona, and N Sakuntaladewi. 2008. The Indonesian forestry laws as basis for a REDD regime? , http://www.worldagroforestrycentre.org/sea/Publications/files/newsletter/NL0032-08.PDF.
- Gilbert-Norton, Lynne, Ryan Wilson, John R. Stevens, and Karen H. Beard. 2010. A Meta-Analytic Review of Corridor Effectiveness - Una Revisión Meta-analítica de la Efectividad de los Corredores. *Conservation Biology* 24 (3):660-668.

- Giller, K. E., C. Leeuwis, J. A. Andersson, W. Andriesse, A. Brouwer, P. Frost, P. Hebinck, I. Heitkönig, M. K. van Ittersum, N. Koning, R. Ruben, M. Slingerland, H. Udo, T. Veldkamp, C. van de Vijver, M. T. van Wijk, and P. Windmeijer. 2008. Competing claims on natural resources: what role for science? 34 (2):34.
- Gómez-Baggethun, Erik, Rudolf de Groot, Pedro L. Lomas, and Carlos Montes. 2010. The history of ecosystem services in economic theory and practice: From early notions to markets and payment schemes. *Ecological Economics* 69 (6):1209-1218.
- Gouyon, Anne. 2003. Rewarding the upland poor for environmental services: a review of initiatives from developed countries. *RUPES Working Papers*, http://www.worldagroforestry.org/sea/networks/rupes/download/paper/AGouyon_RUPES.pdf
- Greiner, R. 2010. Payments for environmental services (PES): contribution to Indigenous livelihoods. In *Third International Conference on Environmental Economics and Investment Assessment*, edited by K. Aravossis and C. A. Brebbia. Cyprus.
- Grieg-Gran, Maryanne, Ina Porras, and Sven Wunder. 2005. How can market mechanisms for forest environmental services help the poor? Preliminary lessons from Latin America. World Development 33 (9):1511-1527.
- Grootaert, Christiaan. Local Institutions and Service Delivery. The World Bank 1999 [cited. Available from <u>http://siteresources.worldbank.org/INTSOCIALCAPITAL/Resources/Local-Level-Institutions-Working-Paper-Series/LLI-WPS-5.pdf</u>.
- Hadi, Danan Prasetyo, and Meine van Noordwijk. 2005. Agro-ecosystems, their population densities and land cover in Indonesia in the context of upland-lowland relationships. *RUPES Working Paper*, <u>http://www.worldagroforestry.org/sea/Publications/searchpub.asp?publishid=1365</u>.
- Harrison, Glenn, Morten I Lau, and Melonie B Williams. 2002. Estimating Individual Discount Rates in Denmark: a field experiment. *The American Economic Review* 92 (5):1606-1617.
- Harrison, Glenn W., and John A. List. 2004. Field Experiments. *Journal of Economic Literature* 42 (4):1009-1055.
- Heyman, James, and Dan Ariely. 2004. Effort for Payment. Psychological Science 15 (11):787-793.
- Holt, Charles A., and Susan Laury. 2002. Risk Aversion and Incentive Effects. *The American Economic Review* 92 (5):1644-1655.
- Hope, R.A., I.T. Porras, M. Miranda, C. Agarwal, and J.M. Amezaga. 2005. Are the upland poor benefiting from environmental service reward schemes? *ETFRN News*, <u>http://www.research4development.info/PDF/Outputs/Forestry/R8174AretheUplandPoor.pdf</u>.
- Huang, Marjorie , and Shyam K. Upadhyaya. 2007. Watershed-based Payment for Environmental Services in Asia. *Working Paper No. 06-07*,

http://www.oired.vt.edu/sanremcrsp/documents/PES.Sourcebook.Oct.2007/Sept.2007.PESAsi a.pdf.

- Huber, Richard M., H. Jack Ruitenbeek, and Ronaldo Serôa Da Motta. 1998. Market-based instruments for environmental policymaking in Latin America and the Caribbean: lessons from eleven countries. Washington, D. C.: World Bank.
- IFAD. 2002. Assessment of rural poverty Asia and the Pacific. Rome: International Fund for Agricultural Development
- Jack, B Kelsey. 2009. Auctioning conservation contracts in Indonesia participant learning in multiple trial rounds. *CID Graduate Student and Research Fellow Working Paper No. 35*.
- Jack, B Kelsey, Beria Leimona, and Paul J Ferraro. 2008. A Revealed Preference Approach to Estimating Supply Curves for Ecosystem Services: Use of Auctions to Set Payments for Soil Control in Indonesia. *Conservation Biology* 23 (2):359-367.
- Jack, B. Kelsey, Carolyn Kousky, and Kate Emans Sims. 2008. Designing payments for ecosystem services: lessons from previous experience with incentive-based mechanisms. *PNAS* 105 (28):9465-9470.
- Jeanes, K, M Van Noordwijk, L Joshi, A Widayati, Farida, and B Leimona. 2006. *Rapid Hydrological Appraisal in the context of environmental service rewards*. Bogor: World Agroforestry Centre - ICRAF SEA Regional Office.
- Joshi, Laxman, Gede Wibawa, Hendrien Beukema, Sandy Williams, and Meine van Noordwijk. 2004. Technological change and biodiversity in the rubber agroecosystem of Sumatra. In *Tropical Agroecosystem*, edited by J. H. Vandermeer: CRC Press.
- Kahneman, Daniel, Peter P. Wakker, and Rakesh Sarin. 1997. Back to Bentham? Explorations of Experienced Utility. *The Quarterly Journal of Economics* 112 (2):375-406.
- Kerr, John. 2002. Watershed Development, Environmental Services, and Poverty Alleviation in India. World Development 30 (8):1387-1400.
- Khasanah, Nimatul, Elok Mulyoutami, Andree Ekadinata, Toni Asmawan, Lisa Tanika, Zuraida Said, M Van Noordwijk, and Beria Leimona. 2010. A study of Rapid Hydrological Appraisal in the Krueng Peusangan Watershed, NAD, Sumatra.
- Kiely, A. 2005. Can Agricultural Intensification Address the Problem of Deforestation in Cidanau Watershed, Banten, Indonesia? A Basis for the Allocation of Environmental Service Payments, Imperial College London, UK.
- Kleijn, David, Frank Berendse, Ruben Smit, Niels Gilissen, Jhon Smit, Bastiaan Brak, and Rolf Groeneveld. 2004. Ecological Effectiveness of Agri-Environment Schemes in Different Agricultural Landscape in The Netherlands. *Conservation Biology* 18 (3):775-786.
- Kosoy, Nicolás, and Esteve Corbera. 2010. Payments for ecosystem services as commodity fetishism. *Ecological Economics* 69 (6):1228-1236.

- Kosoy, Nicolas, Miguel Martinez-Tuna, Roldan Muradian, and Joan Martinez-Alier. 2007. Payments for environmental services in watersheds: Insights from a comparative study of three cases in Central America. *Ecological Economics* 61 (2-3):446-455.
- Landell-Mills, Natasha, and Ina T. Porras. 2002. *Silver bullet or fools' gold? A global review of markets for forest environmental services and their impact on the poor*. London, United Kingdom: International Institute for Environment and Development (IIED).
- Latacz-Lohmann, Uwe, and Steven Schilizzi. 2005. Auctions for conservation contracts: a review of the theoritical and empirical literature Scottish Executive Environment and Rural Affairs Department.
- Leimona, B, Rizaldi Boer, Bustanul Arifin, M Van Noordwijk, and Daniel Murdiyarso. 2006. Singkarak: combining environmental service markets for carbon and watershed functions? In *Community forest management as a carbon mitigation option : case studies*, edited by D. Murdiyarso and M. Skutsch. Bogor, Indonesia: Center for International Forestry Research (CIFOR).
- Leimona, B., M. Van Noordwijk, G Villamor, and G. Galudra. 2008. National Policy Dialogue on Environmental Services Supply through Regulation, Voluntary Agreements and Markets. In *RUPES Synthesis Note* World Agroforestry Centre.
- Leimona, Beria, Brooke Kelsey Jack, Betha Lusiana, and Rachman Pasha. 2009. Designing a Procurement Auction for Reducing Sedimentation: a field experiment in Indonesia. *Research Paper*.
- Leimona, Beria, Brooke Kelsey Jack, Rachman Pasha, and Suyanto. 2008. Field experiment of direct incentive scheme for reducing soil erosion. Paper read at 29th Biannual Workshop of Environment and Economy Program of Southeast Asia (EEPSEA), at Kuala Lumpur, Malaysia.
- Leimona, Beria, Laxman Joshi, and Meine Van Noordwijk. 2009. Can rewards for environmental services benefit the poor? Lessons from Asia. *International Journal of the Commons* 3 (1):82-107.
- Leimona, Beria, Meine Van Noordwijk, Grace B.Villamor, Aunul Fauzi, Shyam Upadhyaya, and Farida. 2008. Social Mobilization and Local Awareness of Rights and Opportunities for Environmental Services Market. In *RUPES Synthesis Notes*: World Agroforestry Centre.
- Lele, Sharachchandra, Peter Wilshusen, Dan Brockington, Reinmar Seidler, and Kamaljit Bawa. 2010. Beyond exclusion: alternative approaches to biodiversity conservation in the developing tropics. *Current Opinion in Environmental Sustainability* 2 (1-2):94-100.
- Lusiana, Betha, Rudy Widodo, Elok Mulyoutami, Dudy Adi Nugroho, and M Van Noordwijk. 2008. Assessing hydrological situation of Kapuas Hulu Basin, Kapuas Hulu Regency, West Kalimantan. *Working Paper No. 57*, <u>http://www.icraf.cgiar.org/SEA/publications?do=view_pub_detail&pub_no=WP0092-08</u>.

-. 2008. Assessing the hydrological situation of Talau Watershed, Belu Regency, East Nusa Tenggara. Working Paper No. 58, http://www.icraf.cgiar.org/SEA/publications?do=view_pub_detail&pub_no=WP0093-08.

- Lusk, Jayson L., Ty Feldkamp, and Ted C. Schroeder. 2004. Experimental Auction Procedure: Impact on Valuation of Quality Differentiated Goods. *American Journal of Agricultural Economics* 86 (2):389-405.
- MA. 2005. Ecosystem and human well-being: synthesis. Washington DC: Island Press.
- Malmer, Anders, Daniel Murdiyarso, L. A. Bruijnzeel, and Ulrik Ilstedt. 2010. Carbon sequestration in tropical forests and water: a critical look at the basis for commonly used generalizations. *Global Change Biology* 16 (2):599-604.
- McKee, Michael, and Robert P. Berrens. 2001. Balancing Army and Endangered Species Concerns: Green vs. Green. *Environmental Management* 27 (1):123-133.
- Meadows, D. H, D. L. Meadows, and J. Randers. 1992. *Beyond the limits: global collapse or a sustainable future*. London: Earthscan Publications Ltd.
- Michon, G., H. De Foresta, P. Levang, and F. Verdeaux. 2007. Domestic forests: a new paradigm for integrating local communities' forestry into tropical forest science. *Ecology and Society* 12 (2).
- Mukherjee, Nilanjana, Joan Hardjono, and Elizabeth Carriere. 2002. People, poverty and livelyhoods : links for sustainable poverty reduction in Indonesia. Jakarta: World Bank
- Munawir, and Sonja Vermeulen. 2007. Fair deals for watershed services in Indonesia. *Natural Resource* (9), <u>http://www.iied.org/pubs/pdfs/13539IIED.pdf</u>.
- Muradian, Roldan, Esteve Corbera, Unai Pascual, Nicolás Kosoy, and Peter H. May. 2010. Reconciling theory and practice: An alternative conceptual framework for understanding payments for environmental services. *Ecological Economics* 69 (6):1202-1208.
- Neef, Andreas, and David Thomas. 2009. Rewarding the upland poor for saving the commons? Evidence from Southeast Asia. *International Journal of the Commons* 3 (1):1-15.
- Olsson, Per, and Carl Folke. 2001. Local Ecological Knowledge and Institutional Dynamics for Ecosystem Management: A Study of Lake Racken Watershed, Sweden. *Ecosystems* 4 (2):85-104.
- Olsson, Per, Carl Folke, and Fikret Berkes. 2004. Adaptive Comanagement for Building Resilience in Social–Ecological Systems. *Environmental Management* 34 (1):75-90.
- Pagiola, Stefano. 2008. How useful is Economic Valuation? . In *Economics and Conservation in the Tropics: A Strategic Dialogue*.

- Pagiola, Stefano, and Gunars Platais. 2002. Payments for Environmental Services. *Environment Strategy Notes* (3).
- Pagiola, Stefano, Agustin Arcenas, and Gunars Platais. 2005. Can Payments for Environmental Services Help Reduce Poverty? An Exploration of the Issues and the Evidence to Date from Latin America. *World Development* 33 (2):237-253.
- Pascual, Unai, Roldan Muradian, Luis C. Rodríguez, and Anantha Duraiappah. 2010. Exploring the links between equity and efficiency in payments for environmental services: A conceptual approach. *Ecological Economics* 69 (6):1237-1244.
- Pelz, Donald C., and John E. Gannon. 1979. Utilization of environmental knowledge for watershed management in Northern Michigan. *Environmental Management* 3 (2):113-121.
- Perrot-Maître, Danièle, and Patsy Davis. 2001. Case studies of markets and innovative financial mechanisms for water services from forests: Forest Trends.
- Peterson, Markus J., Damon M. Hall, Andrea M. Feldpausch-Parker, and Tarla Rai Peterson. 2010. Obscuring ecosystem function with application of the ecosystem services concept. *Conservation Biology* 24 (1):113-119.
- Pfund, Jean-Laurent, Piia Koponen, Trudy O'Connor, Jean-Marc Boffa, M Van Noordwijk, and Jean-Pierre Sorg. 2008. Biodiversity Conservation and Sustainable Livelihoods in Tropical Forest Landscapes. In *Patterns and Processes in Forest Landscapes*, edited by R. Lafortezza, J. Chen, T. R. Crow and G. Sanesi: Springer Netherlands.
- Porras, Ina, Maryanne Grieg-gran, and Nanete Neves. 2008. All that glitters: a review of payments for watershed services in developing countries. London: International Institute for Environment and Development
- Ranieri, S.B.L, R. Stirzaker, D. Suprayogo, E. Purwanto, P De Willigen, and M Van Noordwijk. 2004. Managing movements of water, solutes and soil: from plot to landscape scale. In *Belowground Interactions in Tropical Agroecosystems*, edited by M. Van Noordwijk, G. Cadisch and C. K. Ong. Wallingford, UK CAB International.
- Reardon, Thomas, and Stephen A. Vosti. 1995. Links between rural poverty and the environment in developing countries: Asset categories and investment poverty. *World Development* 23 (9):1495-1506.
- Rhoads, Bruce L., David Wilson, Michael Urban, and Edwin E. Herricks. 1999. Interaction between scientists and nonscientists in community-based watershed management: emergence of the concept of stream naturalization. *Environmental Management* 24 (3):297-308.
- Riley, John G., and William F. Samuelson. 1981. Optimal Auctions. *The American Economic Review* 71 (3):381-392.
- Robertson, Nina, and Sven Wunder. 2005. Fresh tracks in the forest assessing incipient payments for environmental services initiatives in Bolivia. Bogor, Indonesia: CIFOR. Original edition, CIFOR.

- Roshetko, J. M., D. J. Snelder, R. D. Lasco, and M Van Noordwijk. 2008. Future challenge: a paradigm shift in the forestry sector. In *Smallholder tree growing for rural development and environmental services: lessons rom Asia*, edited by D. J. Snelder and R. D. Lasco. Berlin Springer.
- Schalenbourg, W. 2004. Farmers' local ecological knowledge of soil and watershed functions in Sumberjaya, Sumatra, Indonesia. Place Published: Faculteit Landbouwkundige en Toegepaste Biologische Wetenschappen, Katholieke Universiteit Leuven (accessed.
- Scherr, S., and Jeffrey A. McNeely, eds. 2007. *Farming with nature: the science and practice of ecoagriculture*. Washington D.C: Island Press.
- Scherr, Sara J, Michael T Bennet, Molly Loughney, and Kerstin Canby. 2006. Payments in China: lessons learned from international experience: Forest Trends, Ecoagriculture Partners, Peking University College of Environmental Sciences.
- Schroth, G. 2004. *Agroforestry and biodiversity conservation in tropical landscapes*. Washington: Island Press.
- Schultz, Theodore W. 1980. Nobel Lecture: The Economics of Being Poor. *The Journal of Political Economy* 88 (4):639-651.
- Scott, James C. 1985. *Weapons of the weak : everyday forms of peasant resistance*. New Haven: Yale University Press.
- Sen, Amartya. 1999. Commodities and Capabilities Oxford University Press.
- ------. 2000. Social exclusion: concept, application and scrutiny. Social Development Papers No.1.
- Shogren, Jason F., Sungwon Cho, Cannon Koo, John List, Changwon Park, Pablo Polo, and Robert Wilhelmi. 2001. Auction mechanisms and the measurement of WTP and WTA. *Resource and Energy Economics* 23:97-109.
- Sihite, J. 2001. Evaluasi dampak erosi tanah model pendekatan ekonomi lingkungan dalam perlindungan DAS: kasus sub-DAS Besai, DAS Tulang Bawang Lampung. In *Southeast Asia Policy Research Working Paper No.11*. Bogor: World Agroforestry Centre.
- Smith, Mark, Dolf de Groot, Daniele Perrot-Maitre, and Ger Bergkamp. 2006. Pay Establishing payments for watershed services. Gland: IUCN.
- Southgate, Douglas, and Sven Wunder. 2007. Paying for Watershed Services in Latin America: A Review of Current Initiatives: Sustainable Agriculture and Natural Resource Management Collaborative Research Support Program (SANREM CRSP) Office of International Research, Education, and Development (OIRED), Virginia Tech.\
- Stoneham, Gary, Vivek Chaudhri, Arthur Ha, and Loris Strappazzon. 2003. Auctions for conservation contracts: an empirical examination of Victoria's BushTender trial. *The Australian Journal of Agricultural and Resource Economics* 47 (4):477-500.

- Sumu, Y 2003. Mamar, sistem wanatani asli Pulau Timor (Mamar, an original agroforestry system of Timor Island). *SALAM*.
- Suyanto, Beria Leimona, M Van Noordwijk, and G. Galudra. 2008. Conditional tenure as a reward for environmental services. *RUPES Synthesis Notes*.
- Suyanto, S. 2007. Lessons on the conditional land tenure and River Care schemes in Sumberjaya, Indonesia. In *Exploring Payments for Environmental Services*, edited by M. N. Rosander. Bangkok: RECOFTC, World Agroforestry Centre, Winrock International India.
- Suzuki, Katsunori. 2003. Sustainable and environmentally sound land use in rural areas with special attention to land degradation: an issue paper. In *Asia-Pacific Forum for Environment and Development Expert Meeting*. Guilin, People's Republic of China.
- Swallow, B., M. Kallesoe, U Iftikhar, M. van Noordwijk, C Bracer, S. Scherr, K.V. Raju, S. Poats, A. Duraiappah, B. Ochieng, H. Mallee, and R Rumley. 2007. Compensation and rewards for environmental services in the developing world: framing pan-tropical analysis and comparison. *ICRAF Working Paper No. 32*, http://www.worldagroforestry.org/our_products/publications/details?node=49865
- Swallow, B. M, B. Leimona, T. Yatich, and S. J. Velarde. 2010. The conditions for functional mechanisms of compensation and reward for environmental services. *Ecology and Society* 15 (4).
- Swallow, B., and M Van Noordwijk. 2008. Restoring the functions of watersheds. *ASB Policy Brief* 09.
- Swallow, Brent M. 2007. *Opportunities for avoided deforestation with sustainable benefits*. Nairobi: ASB Partnership for the Tropical Forest Margins.
- Swallow, Brent M., Mikkel F. Kallesoe, Usman A. Iftikhar, Meine van Noordwijk, Carina Bracer, Sara J. Scherr, K. V. Raju, Susan V. Poats, Anantha Kumar Duraiappah, Benson O. Ochieng, Hein Mallee, and Rachael Rumley. 2009. Compensation and rewards for environmental services in the developing world: framing pan-tropical analysis and comparison. *Ecology and Society* 14 (2):26.
- TEEB. 2010. *The economics of ecosystems and biodiversity: ecological and economic foundations*. Edited by Pushpam Kumar. London and Washington: Earthscan.

Tinbergen, Jan. 1976. Reshaping the international order (RIO). Futures 8 (6):553-556.

- Tomich, Thomas P, David E Thomas, and M Van Noordwijk. 2004. Environmental services and land use change in Southeast Asia: from recognition to regulation or reward? *Agriculture, Ecosystems & Environment* 104 (1):229-244.
- Tomich, Thomas P., Kenneth Chomitz, Hermi Francisco, Anne-Marie N. Izac, Daniel Murdiyarso, Blake D. Ratner, David E. Thomas, and Meine van Noordwijk. 2004. Policy analysis and environmental problems at different scales: asking the right questions. *Agriculture, Ecosystems & Environment* 104 (1):5-18.

- Turner, R. K., D. Pearce, and I. Bateman. 1994. *Environmental economics: an elementary introduction:* Harvester Wheatsheaf.
- UN. 1992. Rio Declaration on Environment and Development. Paper read at The United Nations Conference on Environment and Development, 3-14 June 1992, at Rio de Janeiro.
- UNEP. 2010. UNEP Year Book 2010 New science and developments in our changing environment.
- Van Dijk, Albert I. J. M., Meine Van Noordwijk, Ian R. Calder, Sampurno L. A. Bruijnzeel, Jaap Schellekens, and Nick A. Chappell. 2009. Forest–flood relation still tenuous – comment on 'Global evidence that deforestation amplifies flood risk and severity in the developing world' by C. J. A. Bradshaw, N.S. Sodi, K. S.-H. Peh and B.W. Brook. *Global Change Biology* 15 (1):110-115.
- Van Noordwijk, M. 2005. RUPES typology of environmental service worthy of reward. *RUPES Working Paper*.
- Van Noordwijk, M, F. Agus, B Verbist, Kurniatun Hairiah, and T. P. Tomich. 2007. Managing watershed services in ecoagriculture landscapes. In *Farming with nature: the science and practice of ecoagriculture*, edited by S. J. Scherr and J. A. McNeely. Washington D.C: Island Press.
- Van Noordwijk, M, B Leimona, Hoang Minh Ha, G Villamor, and T. Yatich. 2008. Payment for environmental services. *ETFRN News*.
- Van Noordwijk, M, Desi Suyamto, Betha Lusiana, Andree Ekadinata, and Kurniatun Hairiah. 2008. Facilitating agroforestation of landscapes for sustainable benefits: tradeoffs between carbon stocks and local development benefits in Indonesia according to the FALLOW model Agriculture, Ecosystems & Environment 126:98-112.
- Van Noordwijk, M, T. P. Tomich, and B. Verbist. 2001. Negotiation support models for integrated natural resource management in tropical forest margins. *Conservation Ecology* 5 (2):21.
- Van Noordwijk, M, Thomas P Tomich, and Fiona Chandler. 2004. An introduction to the conceptual basis of RUPES.
- Van Noordwijk, M, Thomas P Tomich, and Bruno Verbist. 2002. Negotiation Support Models for integrated natural resource management in tropical forest margins. *Ecology and Society* 5 (2):21.
- Van Noordwijk, M, Rudy Widodo, Farida, Desi Suyamto, Betha Lusiana, Lisa Tanika, and Ni'matul Khasanah. 2011. GenRiver and FlowPer User Manual version 2.0.
- Van Noordwijk, Meine, and Beria Leimona. 2010. Principles for fairness and efficiency in enhancing environmental services in Asia: payments, compensation, or co-investment? *Ecology and Society* 15 (4).
- Van Noordwijk, Meine, Beria Leimona, Lucy Emerton, Thomas P. Tomich, Sandra J. Velarde, Mikkel Kallesoe, Madhushree Sekher, and Brent Swallow. 2007. Criteria and indicators for

environmental service compensation and reward mechanisms: realistic, voluntary, conditional and pro-poor., http://www.worldagroforestry.org/downloads/publications/PDFs/WP14964.pdf.

- Van Noordwijk, Meine, Beria Leimona, Grace B Villamor, and Gamma Galudra. 2008. Dealing with myth-perceptions: how to reduce communication and perception gaps before Rewards for Environmental Services negotiations can start. In *RUPES Synthesis Notes*. Bogor: World Agroforestry Centre.
- van Noordwijk, Meine, Desi Ariyadhi Suyamto, Betha Lusiana, Andree Ekadinata, and Kurniatun Hairiah. 2008. Facilitating agroforestation of landscapes for sustainable benefits: Tradeoffs between carbon stocks and local development benefits in Indonesia according to the FALLOW model. *Agriculture, Ecosystems & Environment* 126 (1-2):98-112.
- Verbist, Bruno. 2008. Assessment of watershed functions to support negotiations in a catchment under land use conflict in Sumberjaya, Indonesia, Division of Forest, Nature and Landscape, Katholieke Universiteit Leuven.
- Verbist, Bruno, Meine Van Noordwijk, Fahmuddin Agus, Widianto, Rudi HartoWidodo, and Pratiknyo Purnomosidi. 2005. Not seeing the trees for the forest? From eviction to negotiation in Sumberjaya, Lampung, Sumatra, Indonesia. ETFRN News: Forests, Water and Livelihods 45/46.
- Villamor, G, and R. D. Lasco. 2006. The Ikalahan Ancestral Domain, the Philippines. In *Community forest management as a carbon mitigation option : case studies*, edited by D. Murdiyarso and M. Skutsch. Bogor, Indonesia: Center for International Forestry Research (CIFOR).
- Vohs, Kathleen D., Nicole L. Mead, and Miranda R. Goode. 2006. The Psychological Consequences of Money. Science 314 (5802):3.

- Wackernagel, Mathis, and William E. Rees. 1997. Perceptual and structural barriers to investing in natural capital: Economics from an ecological footprint perspective. *Ecological Economics* 20 (1):3-24.
- Wegner, Giulia, and Unai Pascual. 2011. Cost-benefit analysis in the context of ecosystem services for human well-being: A multidisciplinary critique. *Global Environmental Change* In Press, Corrected Proof.
- Wiens, John A., and Dominique Bachelet. 2010. Matching the Multiple Scales of Conservation with the Multiple Scales of Climate Change Adecuación de las Múltiples Escalas de Conservación con las Múltiples Escalas de Cambio Climático. *Conservation Biology* 24 (1):51-62.
- Wunder, Sven. 2005. Payments for environmental services: some nuts and bolts. *CIFOR Occasional Paper* (42), <u>http://www.cifor.cgiar.org/publications/pdf_files/OccPapers/OP-42.pdf</u>.
 - ——. 2007. The Efficiency of Payments for Environmental Services in Tropical Conservation. Conservation Biology 21 (1):48-58.

- Wunder, Sven, and Montserrat Albán. 2008. Decentralized payments for environmental services: The cases of Pimampiro and PROFAFOR in Ecuador. *Ecological Economics* 65 (4):685-698.
- Wunder, Sven, Stefanie Engel, and Stefano Pagiola. 2008. Taking stock: A comparative analysis of payments for environmental services programs in developed and developing countries. *Ecological Economics* 65 (4):834-852.
- Zilberman, David, Leslie Lipper, and Nancy McCarthy. 2008. When could payments for environmental services benefit the poor? *Environment and Development Economics* 13 (03):255-278.

Summary

Payment for Environmental Service (PES) has multiple interpretations and definitions. Initially, the PES-concept was strictly defined as a market-based environmental policy instrument to achieve environmental protection in the most efficient way. The goals were to solve some of the root causes of environmental problems: market imperfection and policy distortion. However, empirical evidence showed that the prescriptive conceptualization of PES cannot be easily generalized and implemented in practice and the commodification of ecosystem services is problematic. The Coasean and pure market-based approach, which dominates the conceptualization of PES, is an important cause of the critical debate surrounding the PES concept.

The overarching hypothesis of this thesis is that without combining efficiency and fairness aspects, the PES concept will not provide sustainable solutions and its implementation may achieve neither an increase of ES provision nor improve livelihoods. This hypothesis is tested through three main research questions:

- 1. How do current PES designs and practices in Asia balance fairness and efficiency of the payment schemes?
- 2. What are the key considerations in designing and implementing a PES scheme as a multiplegoal policy instrument in the context of densely populated Asian landscapes?
- 3. How to integrate PES mechanisms into a wider concept of sustainable development in a developing country context and what policy recommendations can be offered?

After presenting the concept of PES and its evolution over time in Chapter 1, the preconditions for application of the PES concept with strict conditionality for developing countries in Asia is discussed in Chapter 2. The study revisits the debate on providing monetary payments and its implications for rural environmental service (ES) providers (cf. Chapter 3). Chapter 4 discusses the lessons learned in synergizing multiple ecological-knowledge systems among relevant PES actors and Chapter 5 examines the application of a PES procurement auction in rural settings. An evaluation of an established PES scheme using a sustainable livelihood framework is presented in Chapter 6.

This PhD study combines a quantitative and qualitative research approach using empirical cases in Indonesia, the Philippines and Nepal. Those research methods are combined through participatory action research in nine study sites coordinated by the World Agroforestry Centre. Participatory action research reflects a process of progressive problem solving to improve the way PES is addressed in the context of developing countries.

Results from the analysis of experiences with evolving PES practices in Asia suggest that strict conditionality cannot be met among ES providers, intermediaries and beneficiaries involved in PES contracts (Chapter 2). Lessons learned from the empirical case studies show that conditionality of PES-contracts is stratified ranging from ES contracts linking tangible benefits for the ES providers by the actual enhanced delivery of ES (level I), to maintenance of agro-ecosystems in a desirable state (level II), to performance agreed actions to enhance ES (level III), to development and implementation of management plans to enhance ES with respect for local sovereignty in conserving the environment for both local and external benefits (level IV). The analysis of the research sites in Asia also suggests that broader perspectives of PES (i.e. commoditized ES, compensation for opportunities forgone and co-investment in environmental stewardship) may well become the foundation to balance efficiency and fairness of PES schemes. These broader perspectives of PES may capture most of the current variation in PES approaches compared to a normative and prescriptive PES definition that is commonly used.

Chapter 3 reviewed some key issues associated with design and implementation of pro-poor PES by developing and exploring two propositions related to conditions required for PES to effectively contribute to poverty alleviation, and to preferred forms of pro-poor mechanisms. The analysis of income and spatial data on Indonesian agro-ecosystems indicated that a modest target of 5% of increase in annual disposable income of upstream rural household may be difficult to achieve given the population and income structure of downstream and upstream areas in Asia. The findings from focus group discussions at the different sites suggest that there is a substantial variation among communities concerning poverty concepts and reward preferences (Chapter 3). This provides important insights into the various dimensions that well-targeted reward schemes need to address.

Chapter 4 reviews and synthesizes the analysis of multiple ecological-knowledge systems, i.e. local, public/policy maker and modeller/hydrologist ecological knowledge, in four watershed cases in Indonesia. Initial investment in reconciling multiple ecological knowledge systems applied in the case studies included in this PhD study (c.f. Chapter 4) can increase PES efficiency by clarifying expectations from all relevant actors, avoiding unrealistic targets for quality of watershed services, helping define conditionality of RWS and offering appropriate monitoring procedures, and PES fairness by reducing conflicts and accepting multiple perspectives. However, these case studies also showed that the availability of information is only a prerequisite for increasing the quality and sustainability of PES schemes. Interviews with practitioners in this study showed that the factors influencing the design and implementation of PES programs are varied and beyond the availability of multi-perception knowledge and scientific data. The issue of strategic use of information, a discrepancy between scale in the provision of environmental services and its investment, and the vested interests of intermediaries and donors deter the optimal use of such multiple knowledge analysis in designing and implementing rewards for watershed schemes.

Chapter 5 presents the implementation of a reverse auction approach to elicit private information on landholders' payments in return for soil conservation investments on private coffee farms in the Sumberjaya watershed, Indonesia that is dominated by coffee crops in erosion-prone uplands. Erosion control is an impure public good that generates both private benefits and positive externalities, in this case to a downstream hydropower company. The research included selecting and testing some elements of the auctions through two types of experiments: a laboratory auction experiment with students and field framed experiments with farmers. The final step of the research was to conduct a natural field experiment and to monitor the success and completion rate of the contract by farmers who won the auction for one year. Our procurement auction experiment showed ambiguous results on whether a competitive market-based experience could increase cost-efficiency gains (c.f. Chapter 5).

The auction experiment suggested that the cost estimates based on labour investments are higher than the auction price and the mean auction bid. Based on estimated labour costs, the areas of contracts that could have been enrolled under the available budget were smaller compared to the areas actually purchased under the auction. However, these auction bids did not reflect the real value of both opportunity costs and co-benefits gained by farmers by joining a conservation contract since the contract compliance rate was moderate. There were various reasons for this, ranging from a lack of leadership and coordination between members of the farmer's groups, to the difficulty of finding grass seedlings, to a conservation activity's clash with coffee harvesting time. Thus, we presumed that there were other motivations beyond the financial cost-benefit that prevailed among the participating farmers when they submitted relatively low auction bids compared to their labour investment.

Chapter 6 describes the process of initiating the PES scheme and its design, and reviews the impacts of the five year scheme on local livelihoods. The assessment of these impacts was conducted through a series of focus group discussions with the participants and non-participants and interviews with implementing agencies. The livelihood impacts were discussed in terms of the five asset types covered in the Sustainable Livelihood Framework: financial, human, social, physical and natural. In analysing livelihood impacts, the data are limited to the results from the FGDs and stakeholder interviews, since there has been no detailed quantitative analysis so far of household level livelihood impacts in Cidanau. Although the PES scheme did not drastically change the livelihoods of participants, linkages with external stakeholders were creating opportunities for participants to diversify or capture greater value from their income sources. Our case study showed that exposure to these partners also increased the participants' knowledge of conservation, their skills to manage the farmers' organization, and helped to build networks to improve their businesses and implementation of the PES scheme. It also highlights the need for awareness of the social dynamics between participants and non-participants and design benefit packages to minimize community level conflict.

Chapter 7 summarizes the contribution of this PhD thesis to the knowledge base on how to balance efficiency and fairness of the PES schemes through several analyses.

First, the empirical observations on emerging PES-mechanisms in the Asian case studies indicate that the performance of PES to achieve and balance efficiency and fairness is strongly influenced by complex behaviour and decision making at the individual level. The behavioural differences at the individual level is not only limited to ES providers as the main actors of PES but was also found with beneficiaries, intermediaries, and supporters of PES (e.g. governments and international agents). Motivations of stakeholders, their perceptions, power relations and political interest towards PES have great influence on the design and implementation of PES. A language of co-investment in environmental stewardship may be more conducive to create respect, mutual accountability and commitment to sustainable development than PES alone.

Second, non-financial payment has to be considered as an important incentive for ES providers. Such payments have weaknesses, such as giving indirect benefits to ES providers, which reduces the effectiveness of the payment and can trigger free-riders and patronage effects. Nevertheless, in-kind reward is often the most feasible transfer because the budget for PES from ES beneficiaries is typically small and cannot cover the full opportunity costs of the providers. Moreover, in-kind reward avoids neglecting non-participants and aligns with social cohesiveness characterizing rural communities in most developing countries.

Third, the recognition and attempted reconciliation of multiple ecological knowledge systems, i.e. local, public and scientific ecological knowledge, can support the establishment of efficient and fair

PES schemes. Clarifying problems in the provision of ES and recommending solutions at each spatial scale leads to more realistic expectations of all stakeholders in implementing PES schemes. The roles of each actor are then well-recognized and solutions based on local contexts rather than standardized ones lead to mutual responsibility among PES actors.

Fourth, the ES providers' decision making process in joining and implementing a PES contract is influenced by social and institutional factors beyond monetary values. However, rural communities are open to a market-based approach, harnessing competitiveness among its participants as long as the design of the market-based instrument is transparent and does not make them worse-off.

Fifth, evaluating an established PES using the sustainable livelihood framework can provide more complete insights how PES makes actors involved better or worse-off. It also can evaluate project implementers more fair since a broader range of impacts is captured. Our case in Indonesia suggests that the role of the intermediary is very important and possibly dominant. An honest and trusted intermediary is thus one of the key factors to success of a PES scheme. It also highlights the need for awareness of the social dynamics between participants and non-participants and design benefit packages to minimize community level conflict.

Finally, interdependency of fairness and efficiency should be the main consideration in designing and implementing a PES scheme in developing countries. Neither fairness nor efficiency alone should be the primary aim but an intermediate PES that is "fairly efficient and efficiently fair" may bridge the gap between PES theory and the practical implementation of PES on the ground.

Samenvatting (summary in Dutch)

Over Payment for Environmental Services (PES) (in Nederlands: betaling voor ecosysteemdiensten) bestaan meerdere opvattingen en definities. In het begin was het PES-concept alleen bedoeld als instrument voor milieubeleid op basis van de vrije markt, om zo de meest efficiënte milieubescherming te bewerkstelligen. Het doel was om de fundamentele oorzaken van milieuproblemen te verhelpen: marktfalen en beleidsvervormingen. Empirisch bewijs liet echter zien dat het voorschrijvende concept van PES in de praktijk niet gemakkelijk te generaliseren en implementeren was en dat de commodificatie van ecosysteemdiensten problematisch is. Het *Coasiaanse en zuivere markt-principe*, dat ten grondslag ligt aan het PES-concept, is een van de belangrijkste oorzaken van de kritische discussie rond PES.

De overkoepelende hypothese van deze thesis is dat zonder het combineren van de aspecten efficiëntie en eerlijkheid of redelijkheid (fairness), het PES-concept geen duurzame oplossingen zal bieden en implementatie van betaling voor ecosysteemdiensten geen toename in ecosysteemopbrengsten of verhoging van de welvaart zal opleveren. Deze hypothese wordt getoetst aan de hand van drie onderzoeksvragen:

- 1. Hoe reguleren huidige PES ontwerpen in Azië de balans tussen eerlijkheid en efficiëntie van de Payment-factor?
- 2. Wat zijn de belangrijkste overwegingen bij het ontwerpen en uitvoeren van een PES-schema als beleidsinstrument voor meerdere doelen in de context van het dichtbevolkte Aziatische landschap?
- 3. Hoe kunnen PES mechanismes geïntegreerd worden in een breder concept van duurzame ontwikkeling in de context van een ontwikkelingsland, en welke beleidsaanbevelingen kunnen gegeven worden?

Na de beschrijving van het PES-concept en de ontwikkeling hiervan in de loop der tijd in Hoofdstuk 1 worden de voorwaarden voor toepassing van PES binnen de context van Aziatische ontwikkelingslanden besproken in Hoofdstuk 2. Het onderzoek bespreekt de discussie betreffende het verlenen van geldelijke vergoedingen en de gevolgen hiervan voor landelijke ecosysteemdiensten (ES) (cf. Hoofdstuk 3).

Hoofdstuk 4 bespreekt de lessen die geleerd kunnen worden uit de synergiewerking tussen meerdere ecologische kennissystemen van relevante PES-deelnemers.

In Hoofdstuk 5 wordt de toepassing van een veiling voor PES-aanvragen in landelijke situaties onderzocht.

Een evaluatie van een gevestigd PES-systeem op basis van duurzaam levensonderhoud wordt gepresenteerd in Hoofdstuk 6.

Dit proefschrift combineert een kwantitatieve en kwalitatieve onderzoeksbenadering voor empirische casussen in Indonesië, de Filippijnen en Nepal. Die onderzoeksmethoden worden gecombineerd door participatief onderzoek op negen onderzoeksplaatsen, gecoördineerd door het World Agroforestry Centre. Participatief onderzoek biedt een progressieve aanpak bij het verhelpen van problemen met betrekking tot PES in de context van ontwikkelingslanden.

Analyse van de resultaten van ervaringen met evoluerende PES-systemen in Azië suggereert dat strikte conditionaliteit niet mogelijk is tussen ES-leveranciers, tussenpersonen en begunstigden betrokken bij PES contracten (Hoofdstuk 2). Empirisch casusonderzoek leert ons dat conditionaliteit van PES contracten varieert van ES-contracten die tastbare voordelen hebben voor de leveranciers van ES-diensten door feitelijke verhoging van de levering van ES-diensten (level I), tot het onderhouden van agro-ecosystemen op het gewenste niveau (level II), tot prestatiegerichte acties ter verbetering van ES-diensten (level III), tot de ontwikkeling en implementatie van beheerplannen ter verbetering van ES-diensten met behoud van de lokale soevereiniteit wat betreft milieubehoud voor zowel de lokale als de externe baten (level IV).

De analyse van de onderzoekslocaties in Azië wijste erop dat bredere opvattingen van PES (i.e. gecommodificeerde ES-diensten, compensatie voor gederfde kansen en investering in milieurentmeesterschap) kansrijk zijn als basis voor een PES-systeem dat balans brengt tussen efficiëntie en eerlijkheid. Deze bredere perspectieven van PES-programma's kunnen het grootste gedeelte van de huidige variatie tussen PES-opvattingen omvatten, in tegenstelling tot de doorgaans gebruikte 'voorschrijvende' definitie van PES.

Hoofdstuk 3 bespreekt enkele kernvragen in verband met het ontwerp en de implementatie van PES gericht op armoede bestrijding door het ontwikkelen en onderzoeken van twee proposities die gerelateerd zijn aan de vereiste voorwaarden voor PES wil dit daadwerkelijk bijdragen aan armoedevermindering, en aan geprefereerde vormen van de anti-armoede werkwijze. De analyse van inkomen en ruimtelijke informatie van Indonesische agro-ecosystemen geeft aan dat een bescheiden toename van 5% in het besteedbaar inkomen van een stroomopwaarts gelegen landelijk huishouden al zeer lastig te bereiken is, gegeven de verschillen in bevolkings- en inkomensstructuur met stroomafwaartse gebieden in Azië. De bevindingen uit de discussies van focusgroepen van verscheidene onderzoekslocaties impliceren een wezenlijke variatie tussen gemeenschappen betreffende armoedeconcepten en beloningsvoorkeur. Dit levert belangrijke inzichten op in de verschillende perspectieven die een goed afgestemd beloningsplan moet omvatten.

Hoofdstuk 4 bespreekt en synthetiseert de analyse van meerdere ecologische kennissystemen, i.e. plaatselijke, politiek/beleids vormende en modelmatige/hydrologische ecologische kennis van **stroomgebieden.** Initiële investering in het verenigen van verscheidene ecologische kennissystemen toegepast in de casusonderzoeken in dit onderzoek kan de efficiëntie van PES-systemen verhogen door het verhelderen van de verwachtingen van alle relevante spelers. Hiermee worden onrealistische doelstellingen vermeden ten aanzien van de kwaliteit van stroomgebied diensten, kan het bijdragen aan de definiëring van de voorwaarden van de PES conditionaliteit en het aanreiken van geschikte monitoringprocedures, en kan een eerlijke PES regeling bereikt worden door het verminderen van conflicten en het openstaan voor verschillende perspectieven.

Deze casusonderzoeken lieten echter ook zien dat de beschikbaarheid van informatie slechts een voorwaarde is voor een toename van kwaliteit en duurzaamheid van PES-regelingen. Uit interviews

met uitvoerders van PES blijkt dat de factoren die van invloed zijn op het ontwerp en de uitvoering van PES-regelingen erg variëren en buiten bereik liggen van de huidige multi-waarnemingskennis en wetenschappelijke data. De kwestie van strategisch gebruik van informatie, een discrepantie tussen de levering van milieudiensten en de investering daarin, en de gevestigde belangen van tussenpersonen en donatoren werken het optimale gebruik van deze multiple kennis-analyse in ontwerp en implementatie van stroomgebiedregelingen tegen.

Hoofdstuk 5 presenteert de invoering van een omgekeerd veilingsysteem om privé-informatie te onttrekken over betalingen van grondbezitters in ruil voor investering in bodembescherming op particuliere koffieplantages in het stroomgebied Sumberjaya, Indonesië, dat gedomineerd wordt door koffieplanten in erosiegevoelige hooglanden. Erosiebeheer is een onzuiver publiek goed dat zowel particuliere voordelen als positieve externe effecten genereert, in dit geval aan een stoomafwaarts gelegen waterkrachtbedrijf. Het onderzoek omvatte het selecteren en testen van een aantal elementen van de veilingen door twee verschillende soorten experimenten: een veiling in een laboratoriumomgeving met studenten en een onderzoek in het veld met daadwerkelijke boeren. De laatste stap in het onderzoek was om een natuurlijk veldonderzoek uit te voeren en toezicht te houden op het succes en de snelheid waarmee voldaan werd aan het eenjarige contract door de boeren die dit op de veiling hadden verkregen. Ons experiment met de inkoopveiling leverde dubbelzinnige resultaten op betreffende de vraag of een concurrerende markt-gebaseerde ervaring daadwerkelijk de kostenefficientie zou laten toenemen. Het veilingexperiment suggereerde dat de kostenschatting van arbeidsinvesteringen hoger was dan de veilingprijs en het gemiddelde bod. Op basis van de geschatte arbeidskosten zouden de gecontracteerde arealen die binnen het budget zouden kunnen worden aangepakt, kleiner zijn dan de arealen die op de veiling daadwerkelijk zijn verkocht. Deze biedingen reflecteren echter niet de werkelijke waarde van zowel de opportunity costs als de neven-baten verkregen door boeren die deelnemen aan een conservatiecontract, omdat de contractnaleving matig was. Hier waren verscheidene redenen voor, van gebrek aan leiderschap en coördinatie tussen leden van de boerenbonden, tot de moeilijkheden bij het vinden van gras kiemplanten, tot een conflict tussen conservatie en de koffie-oogsttijd. Zo veronderstelden wij dat er andere motieven naast de financiële kosten-baten speelden bij de deelnemende boeren, toen zij lage biedingen deden vergeleken met hun arbeidsinvestering.

Hoofdstuk 6 beschrijft het proces van het begin van een PES-regeling en het ontwerp hiervan, en bespreekt de effecten van de vijf-jaar-regeling op de lokale economie. De beoordeling van deze effecten werd uitgevoerd door een reeks focus groep discussies (FGDs) met deelnemers en nietdeelnemers en interviews met uitvoerende instanties. De invloed op het levensonderhoud werd besproken in vijf typen activa zoals gedekt in de Sustainable Livelihood Framework: financieel, menselijk, sociaal, fysiek en natuurlijk. Bij de analyse van de invloed op levensonderhoud zijn de gegevens beperkt tot de resultaten van de FGD's en interviews met belanghebbenden, daar er geen gedetailleerde kwantitatieve analyse beschikbaar is van de effecten op levensonderhoud op huishoudelijk niveau in Cidanau. Hoewel de PES-regeling het levensonderhoud van deelnemers niet drastisch beïnvloed heeft, zijn er door koppelingen met externe stakeholders mogelijkheden ontstaan voor deelnemers om te diversifiëren of grotere waarde uit hun inkomstenbronnen te verkrijgen. Ons casusonderzoek toonde aan dat contact met deze externe partners ook de kennis van de deelnemers met betrekking tot conservatie deed toenemen, hun vaardigheden voor het beheren van de boerenorganisatie versterkten, en dat dit vergrote netwerk ook hun bedrijven en de implementatie van een PES-regeling bevorderde. Het onderzoek benadrukt ook het belang van aandacht voor de sociale dynamiek tussen deelnemers en niet-deelnemers en de noodzaak om bij het ontwerp van het beloningsschema interne conflicten in de gemeenschap te minimaliseren.

Hoofdstuk 7 geeft een samenvatting van de bijdrage van dit proefschrift aan de kennisbasis over hoe een balans tussen efficiëntie en eerlijkheid te realiseren binnen de opzet van PES-ontwerpen door verschillende analyses.

Ten eerste geven de empirische observaties over opkomende PES-functionaliteit in de Aziatische casusonderzoeken aan dat de potentie van PES om balans tussen efficiëntie en eerlijkheid te bereiken sterk beïnvloed wordt door complex gedrag en besluitvorming op het niveau van het individu. De gedragsmatige verschillen op individueel niveau zijn niet beperkt tot de ES-aanbieders als hoofdspelers bij PES, maar ook bij begunstigden, tussenpersonen en voorstanders van PES (e.g. overheden en internationale agentschappen). Beweegredenen van belanghebbenden, hun opvattingen, machtsrelaties en politiek belang bij PES hebben sterke invloed op het ontwerp en implementatie van PES. Eensgezinde co-investering in milieubewustzijn kan meer bijdragen aan respect, wederzijdse verantwoording en toewijding aan duurzame ontwikkeling dan PES alleen.

Ten tweede moet niet-financiële beloning worden beschouwd als een belangrijke stimulans voor ESaanbieders. Dergelijke beloningen hebben zwaktes, zoals het indirect voordelen geven aan ESaanbieders waarmee de effectiviteit van de daadwerkelijke betaling vermindert en de kans op freerider en patronage effecten verhoogd wordt. Desondanks is in natura beloning vaak de meest haalbare transactie, omdat het budget voor PES van ES-begunstigden vaak klein is en ontoereikend voor de volledige alternatieve kosten van de aanbieders. Bovendien voorkomt in natura beloning verwaarlozing van niet-deelnemers en sluit ze aan bij de sociale cohesie die prevalent is in landelijke gemeenschappen in de meeste ontwikkelingslanden.

Ten derde kan de erkenning en poging tot verzoening van meerdere ecologische kennissystemen, dat wil zeggen lokaal, publiek en wetenschappelijke ecologische kennis, het opzetten van een efficiënte en eerlijke PES-regeling ondersteunen. Het verhelderen van problemen in de levering van ES-diensten en het doen van aanbevelingen voor oplossingen op elke ruimtelijke schaal leidt tot meer realistische verwachtingen van alle belanghebbenden bij het invoeren van een PES-regeling. De rol van elke actor is dan helder en oplossingen op basis van de lokale context in tegenstelling tot gestandaardiseerde pakketten leidt tot een wederzijdse verantwoordelijkheid onder PES-actoren.

Ten vierde is het besluitvormingsproces van de ES-aanbieders in deelname aan en implementatie van een PES-contract onderhevig aan sociale en institutionele factoren die verder gaan dan de puur financiële.

Rurale gemeenschappen staan echter wel open voor een marktgerichte aanpak, inclusief de te dulden concurrentie onderling, zo lang de vorm van het marktinstrument transparant is en hen niet benadeelt.

Ten vijfde kan het evalueren van een gevestigd PES-systeem op basis van het kader van een duurzaam bestaan een beter inzicht geven in de invloed die PES heeft op de actoren, ten gunste of ten ongunste. Het kan projectontwikkelaars ook eerlijker evalueren omdat er een breder scala aan effecten wordt meegenomen in de evaluatie. Onze casus in Indonesië suggereert dat de rol van de tussenpersoon zeer belangrijk is, mogelijk zelfs dominant. Een eerlijke en vertrouwde intermediair is daarmee een van de sleutelfactoren in het bepalen van het succes van een PES-regeling. Het legt ook nadruk op de noodzaak voor bewustwording van de sociale dynamiek tussen de deelnemers en de niet-deelnemers en op het ontwerp van beloningspakketten die de sociale conflicten in de gemeenschap minimaliseert.

Ten slotte moet de onderlinge afhankelijkheid van eerlijkheid en efficiëntie de hoofdoverweging zijn bij het ontwerpen en implementeren van een PES-regeling in ontwikkelingslanden. Eerlijkheid noch efficiëntie alleen kunnen het primaire doel zijn, maar een tussenliggende PES die "redelijk efficiënt en efficiënt eerlijk" is kan de kloof tussen PES-theorie en daadwerkelijke PES-implementatie dichten.

Acknowledgements

I would like to thank my PhD Committee: Prof. Dr. Rik Leemans, Dr. Dolf de Groot, Dr. Meine van Noordwijk, and Prof. Dr. Paul Ferraro for their insightful ideas and continuous support to improve this PhD thesis.

I am thankful to Dr. Brent Swallow, Dr. David Thomas, Dr. Andreas Neef, Dr. Suyanto, Dr. Laxman Joshi, Dr. Herminia Francisco, Dr. David Glover, Dr. Victor Adamowicz, Dr. Nancy Ollewiler, and Dr. Ujjwal Pradhan for their advice and guidance during my PhD journey. This thesis would not have been possible without the hearty friendship and support –mentally and scientifically – from Betha Lusiana, Brooke Kelsey Jack, Grace B. Villamor, Rawadee Jarungrattanapong, Shyam Upadhyaya, Aunul Fauzi, Tikah Atikah, Rachman Pasha, Melinda Firds, Retno Setyowati, Irma Nurhayati, Emma Abasolo, Chandra Wijaya, all the ICRAF colleagues and the RUPES site teams. I appreciate support and fruitful brainstorming from our colleagues from COMMITTEES –the Indonesian Network for Environmental Services: Dr. Bustanul Arifin, Nanang Roffandi Ahmad, Munawir, N.P. Rahadian, Tri Agung Rooswiadji, Dr. Christine Wulandari and Dr. Ernawati.

It is also my pleasure to thank colleagues and friends in the Netherlands: Ria Cuperus, Marion Rodenburg and the WUR Finance and Administrative team, Dwiati Novita Rini, Milkha Leimena, Jimmy, Tini Saloh, Rizki Pandu Permana, and all Indonesian students in Bornsesterg and surroundings for their helping hands during my stay in Wageningen.

I owe my deepest gratitude to my beloved family: Radiman, Luana and Yehezkiel Kimley and the Bandung big family: my father Elyensen Hairu, mother Lenny Liliana, Ipiauw Christian, Leonita and Shareen for their unconditional love, patience and support. Lastly, I offer my regards and blessing to all of those who supported me in any respect during the completion of this PhD thesis.

The research reported in this paper was financed in part by grants from the International Fund for Agriculture and Development (IFAD), the European Union the Deutsche Gesellschaft für Technische Zusammenarbeit GmbH (GTZ) of the Federal Ministry for Economic Cooperation and Development (BMZ) and the Environment and Economics of Southeast Asia (EEPSEA) network.

About the author

Beria Leimona commenced her PhD with the Environmental System Analysis Group of Wageningen Research and University (WUR), the Netherlands in 2007 under the fellowship award of WUR Sandwich PhD. Her PhD programme was organized in collaboration with the World Agroforestry Centre - the Southeast Asia Office (ICRAF SEA), where she has worked since 2002. At ICRAF SEA, she coordinates a project on Rewarding Upland Poor for Environmental Services (RUPES) Phase 2 is mainly supported by the International Fund for Agriculture and Development (IFAD). This project covers six countries in Asia: China, Indonesia, India, the Philippines, Nepal and Vietnam. As a researcher specializing in pro-poor rewards for environmental services (RES) initiatives in Asia, she also contributed to some global initiatives of RES implementation. In 2010, she joined a team to evaluate a project of Equitable Payment for Watershed Services of the consortium of WWF and CARE International in Tanzania and Kenya, and Indonesia. In 2011, she was invited by CAREC Regional Environmental Centre for Central Asia to evaluate a national initiative of RES in Kazakhstan. During her work with ICRAF, she was also involved in several collaborative publications on RES and experimental economics with international organisations such as FAO, UNESCAP, IFAD, OECD and national and international universities. At the national level, she is active in giving inputs to the development of environmental regulations and protocols. At the regional level, Leimona is a member of the Environment and Economics Programme for Southeast Asia (EEPSEA) network.

Selected publications

Peer-reviewed Journal Articles and Publications

Leimona B, Kelsey Jack B, Lusiana B and Pasha R. 2010. Designing a procurement auction for reducing sedimentation: a field experiment in Indonesia. EEPSEA research report. 2009-RR10. Singapore. Economy and Environment Program for Southeast Asia (EEPSEA). 45 p. [online] URL: http://www.idrc.ca/eepsea/ev-153159-201-1-DO_TOPIC.html

Swallow B.M, **Leimona B**, Yatich T, and Velarde S.J. 2010. The conditions for functional mechanisms of compensation and reward for environmental services. Ecology and Society 15(4):6. [online] URL: <u>http://www.ecologyandsociety.org/issues/view.php?sf=36</u>

Van Noordwijk M, **Leimona B**. 2010. Principles for Fairness and Efficiency in Enhancing Environmental Services in Asia: Payments, Compensation, or Co-Investment? Ecology and Society 15(4):17. [online] URL: <u>http://www.ecologyandsociety.org/issues/view.php?sf=36</u>

Leimona B, Joshi L, van Noordwijk M. 2009. Can rewards for environmental services benefit the poor? Lessons from Asia. International Journal of the Commons 3(1): 82-107. [online] URL: http://www.thecommonsjournal.org/index.php/ijc/article/view/121/61

Jack B K, **Leimona B** and Ferraro PJ. 2009. A Revealed Preference Approach to Estimating Supply Curves for Ecosystem Services: Use of Auctions to Set Payments for Soil Erosion Control in Indonesia. Conservation Biology 23(2): 359-367.

van Noordwijk M, Leimona B, Hoang MH, Villamor GB and Yatich T. 2008. Payments for environmental services. ETFRN News. 49: 95-99.

Suyanto S, Khususiyah N and **Leimona B**. 2007. Poverty and Environmental Services: Case Study in Way Besai Watershed, Lampung Province, Indonesia. Ecology and Society 12(2): 13. http://www.ecologyandsociety.org/vol12/iss2/art13/

Books

Leimona B and Fauzi A. 2008. CSR and Environmental Conservation: managing the positive and negative impacts. Jakarta, Indonesia. Indonesia Business Links & Ford Foundation. 118 p.

Jeanes K, van Noordwijk M, Joshi L, Widayati A, Farida and **Leimona B**. 2006. Rapid Hydrological Appraisal in the context of environmental service rewards. Bogor, Indonesia. World Agroforestry Centre - ICRAF, SEA Regional Office. 56 p.

Book chapters

Leimona B. Pasha R. Rahadian N. 2010. The livelihood impacts of incentive payments for watershed management in West Java, Indonesia. In: Tacconi, L., Mahanty, S., Suich, H. (Eds.), Livelihoods in the REDD?: Payments for Environmental Services, Forest Conservation and Climate Change. Edward Elgar, Cheltenham.

Lee E, **Leimona B**, van Noordwijk M, Agarwal C and Mahanty S. 2007. Payments for Environmental Services: Introduction to feasibility, supplier characteristics and poverty issues. Insight: Notes from the Field. Bangkok, Thailand. RECOFTC, World Agroforestry Centre (ICRAF) and Winrock International India (WII). P. 5-17.

Leimona B, Boer R, Arifin B, Murdiyarso D and van Noordwijk M. 2006. Singkarak: Combining Environmental Service Markets for Carbon and Watershed Functions?. In: Murdiyarso D and Skutsch M,eds. Community Forest Management as a Carbon Mitigation Option: Case studies. Bogor, Indonesia. Center for International Forestry Research (CIFOR). P. 60-73.

Working papers/ Conference Proceedings/ Scientific Project Reports

Leimona B and Joshi L. 2010. Eco-certified Natural Rubber from Sustainable Rubber Agroforestry in Sumatra, Indonesia. Project Final Report. Bogor, Indonesia. World Agroforestry Centre - ICRAF, SEA Regional Office. 36 p.

Leimona B and de Groot R. 2010. Payments for Environmental Services: The Need for Redefinition?. In: Keenan L, Sherchan U and Chaudhary S,eds. Mountain Forum Bulletin. 1. Kathmandu, Nepal. Mountain Forum Secretariat, World Agroforestry Centre (ICRAF), IUCN, ICIMOD and the World Bank.

van Noordwijk M and Leimona B. 2010. CES/COS/CIS paradigms for compensation and rewards to enhance environmental services. Working Paper no 100:30 p. World Agroforestry Centre. Nairobi, Kenya.

Duque-Piñon C, Catacutan D, **Leimona B**, Abasolo E, van Noordwijk M and Tiongco L. 2010. Conflict, Cooperation and Collective Action Land use, water rights and water scarcity in Manupali watershed, Southern Philippines. . Los Banos, Philippines. World Agroforestry Centre (ICRAF) Philippines published as CAPRi Conference Paper June 2010

Harrison P J, **Leimona B** and Van Noordwijk M. 2010. Equitable Payments for Watershed Services: Mid Term Review of Kenya Component. CARE International and WWF.

Harrison P J, **Leimona B**. and Van Noordwijk M. 2010. Equitable Payments for Watershed Services: Mid Term Review of Tanzania Component. CARE International and WWF.

van Noordwijk M, Villamor GB, Leimona B and Hoang MH. 2008. Criteria and Indicators for Ecosystem Reward and Compensation Mechanisms: Realistic, Voluntary, Conditional and Pro-Poor. In: Gebbie L, Glendinning A, Lefroy-Braun R and Victor M,eds. Sustainable Sloping Lands and Watershed Management Conference Linking research to strengthen upland policies and practices, 12-15 Dec 2006. Lao PDR, Laos. National Agriculture and Forestry Research Institute.

Leimona, B. Hendrayanto, J. Prihatno and N. Roffandi. 2007. Financing mechanism for sustainable forest management in Indonesia: the role of public financing instrument in Appanah, S and Shono, K (Eds.). 2007. Financial Mechanisms for Sustainable Forest Management: Sharing Experiences from Latin America and Asia-Pacific. FAO Regional Office for Asia and the Pacific.

Swallow BM, **Leimona B**, Yatich T, Velarde SJ and Puttaswamaiah S. 2007. The conditions for effective mechanisms of compensation and rewards for environmental services. ICRAF Working Paper no 38:32 p.

van Noordwijk M, **Leimona B**, Emerton L, Tomich TP, Velarde SJ, Kallesoe M, Sekher M and Swallow BM. 2007. Criteria and indicators for environmental service compensation and reward mechanisms: realistic, voluntary, conditional and pro-poor. ICRAF Working Paper no 37:61 p.

Policy Briefs/Leaflets

Leimona B and Lee E. 2008. Pro-Poor Payment for Environmental Services Some Considerations. World Agroforestry Centre, Bogor and RECOFTC, Bangkok. www.worldagroforestry.org/sea/Networks/RUPES/download/PolicyBriefs/Policy_Brief1.pdf

Leimona B, van Noordwijk M, Villamor GB, Fauzi A, Upadhyaya S and Farida . 2008. Social Mobilization and Local Awareness of Rights and Opportunities for Environmental Services Market. Bogor, Indonesia. World Agroforestry Centre - ICRAF, SEA Regional Office. www.worldagroforestrycentre.org/SEA/Publications/Files/leaflet/LE0084-08.PDF

Leimona B, van Noordwijk M, Villamor GB and Galudra G. 2008. National Policy Dialogue on Environmental Services Supply through Regulation, Voluntary Agreements and Markets. Bogor, Indonesia. World Agroforestry Centre - ICRAF, SEA Regional Office.

Leimona, B and van Noordwijk M. REDD, Green or Gold. The Jakarta Post. www.asb.cgiar.org/blog/index.php/2008/01/31/redd-green-or-gold-the-jakarta-post/ - 27k

Suyanto S, **Leimona B**, van Noordwijk M and Galudra G. 2008. Conditional Tenure as a Reward for Environmental Services. Bogor, Indonesia. World Agroforestry Centre - ICRAF, SEA Regional Office. <u>www.worldagroforestrycentre.org/SEA/Publications/Files/leaflet/LE0083-08.PDF</u>

van Noordwijk M, **Leimona B**, Villamor GB and Galudra G. 2008. Dealing with myth-perceptions: how to reduce communication and perception gaps before Rewards for Environmental Services negotiations can start?. Bogor, Indonesia. World Agroforestry Centre - ICRAF, SEA Regional Office. www.worldagroforestrycentre.org/sea/Publications/Files/leaflet/LE0082-08.PDF

Galudra G, van Noordwijk M, **Leimona B** and Sakuntaladewi N. 2008. The Indonesian Forestry Laws as Basis for a REDD Regime? RECOFTC Newsletter May 2008. http://www.recoftc.org/site/fileadmin/docs/e-letter-documents/eletter2008/CF_E-News_June_2008_web.html#v3

Kerr J, Suyanto S, Pender J and Leimona B. 2008. Property rights, environmental services and poverty alleviation in Indonesia. Madison, USA.

van Noordwijk, M., Arifin, B. and **Leimona, B.**, 2006. Criteria and mechanisms for rewarding upland poor for the environmental services they provide. In: Ai Dairah, L. Nurida, Irawan, Edi Husen and Fahmuddin Agus (Eds.) Revitalisasi dan Multifungsi Pertanian [Multifunctionality and Revitalization of Agriculture]. Proceedings of Seminar 27-28 June 2006, Bogor. Indonesian Agency for Agricultural Research and Development, Jakarta, Indonesia. pp 124 - 154.

Noordwijk, M. van; Arifin, B.; **Leimona, B**. 2006. Criteria and mechanism for rewarding upland poor for the environmental services they provide. Ai Dairah, L. Nurida, Irawan, Edi Husen and Fahmuddin Agus . 2006. Revitalisasi dan Multifungsi Pertanian [Multifunctionality and revitalization of Agriculture]. Proceedings of Seminar 27-28 June 2006, Bogor. Jakarta: Indonesian Agency for Agricultural Research and Development p. 124-154. [2006240] ICRAF Leimona, B and Verbist B. 2006. Exploring and developing reward mechanisms for upland farmers for watershed functions in Sumberjaya watershed. Cross cutting perspective: New Models for Financing Local Water Initiatives. Paper presented in the World Water Forum IV, Mexico, March 20-24.

Leimona, B. 2006. Financing environmental conservation: private or public investment. A RUPES discussion paper based a session of the Asia Europe Environment Forum (Jakarta, 23-25 November 2005). Available on-line: <u>http://www.worldagroforestrycentre.org/sea/Networks/RUPES/</u>.

Jeanes K, van Noordwijk M, Joshi L, Widayati A, Farida and **Leimona B**. 2006. Rapid Hydrological Appraisal in the context of environmental service rewards. Bogor, Indonesia. World Agroforestry Centre - ICRAF, SEA Regional Office. 56 p.

Leimona, B. Boer, R. Arifin, B. Murdiyarso, D. Noordwijk, M. van. 2006. Singkarak: combining environmental service markets for carbon and watershed functions? In: Murdiyarso D and Skutsch M,eds. Community Forest Management as a Carbon Mitigation Option: Case studies. Bogor, Indonesia. Center for International Forestry Research (CIFOR). p. 60-73. www.cifor.cgiar.org/publications/pdf_files/Books/BMurdiyars00602.pdf

Completed training and supervision plan

The SENSE Research School declares that Ms. Beria Leimona has successfully fulfilled all requirements of the Educational PhD Program of SENSE with a work load of 48 ECTS, including the following activities:

SENSE PhD courses

- Environmental Research in Context
- Research Context Activity: Co-organizing scientific and practicing workshops on: Payment for Environmental Services (22-26 January 2007 in Lombok, Indonesia)

Other PhD courses

- Governance for Forests, Nature and People
- Applying Game Theory and Behavioral Economics to the Environment

External training at foreign research institute

 Reviewing the Equitable Payment for Ecosystem Services project in Tanzania and Kenya, CARE and WWF International, Tanzania and Kenya

Oral Presentations

- Economy and Environment Program of Southeast Asia (EEPSEA) 28th Biannual Workshop, 14-16 November 2007, Kuala Lumpur, Malaysia
- UPLAND International Symposium, 1 4 April 2008, Stuttgart, Germany
- Rewarding Upland Farmers for Reducing Sedimentation: River Care Scheme, IUCN World Conservation Congress 5 – 9 October 2008, Barcelona, Spain
- Estimating Cost of Supplying Ecosystem Services A case study from experimental field auctions and soil erosion control in Indonesia, IUCN World Conservation Congress 5 – 9 October 2008, Barcelona, Spain
- A Field Experiment of Direct Incentive Scheme for Provisioning Watershed Services, EEPSEA Biannual Workshop, 19 – 20 November 2008, Nusa Dua, Indonesia
- Science, Economics and Institutions of Payments for Environmental Services Workshop, 20 30 April 2009, Chiang Mai, Thailand
- Incentives for Improving Economic Policy, Biodiversity Conservation, and Natural Resource Management Target Performance - UNESCAP, South-East Asia Regional Workshop on Payments for Ecosystem Services, 29 June – 2 July 2009, Bangkok, Thailand
- Linking international, national and local rules and incentives for different phases of tree cover transitions in Indonesia: emerging REDD and A/R-CDM praxis in Indonesia, International Conference "Legal Pluralist Perspectives on Development and Cultural Diversity, 31 August – 3 September 2009, Zurich, Switzerland